# patersongroup

Geotechnical Engineering

**Environmental Engineering** 

**Hydrogeology** 

Geological Engineering

**Materials Testing** 

**Building Science** 

Noise and Vibration Studies

# Hydrogeological Assessment and Terrain Analysis

Proposed Residential Development 122 Old Mill Lane Appleton, Ontario

**Prepared For** 

Southwell Homes Ltd.

#### **Paterson Group Inc.**

Consulting Engineers 154 Colonnade Road South Ottawa (Nepean), Ontario Canada K2E 7S8

Tel: (613) 226-7381 Fax: (613) 226-6344 www.patersongroup.ca August 23, 2022

Report: PH4398-REP.01



## **Report History**

Paterson Group (Paterson) was retained by Southwell Homes Ltd. to update the Hydrogeological Study and Terrain Analysis for the proposed rural subdivision situated on the south shore of the Mississippi River, in the Village of Appleton, Ontario (Refer to Figure-1: Site Location Plan (Appendix 5).

Since the initial release of the Hydrogeological Study and Terrain Analysis Report PH2723-REP.01 - Terrain Analysis and Hydrogeological Study dated November 13, 2015, the following regulatory authority comments and peer reviews have occurred:

Hydrogeological Study, project number 09-T-15005 dated May 18, 2015
Mississippi Valley Conservation Authority Planning and Development Review Team comments titled Appleton Subdivision – Preliminary Comments, File number 09-T-15005 dated May 26, 2016
Paterson Response to MVCA Review Comments dated May 18, 2016, Report number PH2723-LET.01. dated January 17, 2017
Mississippi Valley Conservation Authority Memo titled Response to MVCA Review Comments dated May 18, 2016, Report number 09-T-15005 dated March 28, 2017
Stantec Consulting Ltd. (Stantec) review titled Hydrogeological Review for a Redevelopment of a Brownfield, Appleton Subdivision, Part of Lot 4, concession 10, Geographic Township of Ramsay, Town of Mississippi Mills, Ontario, file number 160410034 dated September 11, 2017.
Paterson Environmental Action Plan – Former Appletex Mill Property – 166-122 Old Mill Lane – Hamlet of Appleton, report number PE1114-MEMO.13 dated November 14, 2017
Stantec Consulting Ltd. review titled Comments on Groundwater Sampling Program and Environmental Action Plan, Former Appletex Mill Property, Appleton, Ontario, file number 160410034 dated June 29, 2018
Mississippi Mills review titled Appleton Subdivision 09-T-15005, dated August 14,

Report: PH4398-1-REP.01 August 23, 2022



Lanark County Meeting notes titled Appleton Subdivision 09-T-15005 dated August 29, 2018
JP2G Consultants Inc. (JP2G) peer review titled Peer Review of the Contaminated Site Related Documents – Proposed Residential Subdivision (Former Appletex Mill Property) – Appleton, Ontario, with file number 18-6061A dated September 28, 2018
Mississippi Valley Conservation Authority Memo titled Status summary: Hydrogeological / private servicing review – Proposed subdivision at former Appletex Mill site, Project number 09-T-15005 dated October 9, 2018
Mississippi Valley Conservation Authority Planning and Development Review Team review titled Appleton Subdivision, file number 09-T-15005 dated October 10, 2018
Paterson Work Plan – Supplementary Hydrogeological Study and Assessment Work, file number PH4398-MEMO.01. dated October 15, 2021



# **Executive Summary**

Paterson Group (Paterson) was retained by Southwell Homes Ltd. to update the Hydrogeological Study and Terrain Analysis for the proposed rural subdivision situated on the south shore of the Mississippi River, in the Village of Appleton, Ontario (Refer to Figure-1: Site Location Plan (Appendix 5).

The purpose of this study is to determine the suitability of the site for residential development on private services.

The subject property features a flat elevated area in the northeast and gently sloping land to the southwest. The remainder of the property is a floodplain of the Mississippi River and will remain undeveloped.

The subject property has a total area of 19.61 hectares (ha). The proposed subdivision occupies the southern portion of the property and covers an area of approximately 6.99 ha. The development involves 14 lots of variable size (0.40 ha to 0.57 ha with an average lot size of 0.43 ha) and a park. The lot layout, at the time of this submission is shown on Drawing No. PH4398-1-Lot Development Plan (see Appendix 5).

Fieldwork conducted by Paterson in 2008 and 2015 identified a variable thickness layer (0.5 to more than 1.55 metres) of sand and gravel fill over discontinuous native till, over bedrock. Available geological information (OGS, 2015) indicates that the site is underlain by horizontally bedded dolostone of the lower Ordovician Oxford Formation, which is part of the Beekmantown Group.

A topographic survey of the site was conducted by G.A. Smith Surveying Ltd. of Carleton Place Ontario in October 2014. Topographic contours are included on Drawing No. PH4398-2 – Test Hole Location Plan (Appendix 5).

Three (3) test wells (TW1, TW2 and TW3) were installed at the site in June, 2015. Test well locations are indicated on Drawing No. PH4398-2 - Test Hole Location Plan (Appendix 5). Pumping tests were conducted sequentially at each test well using the other test wells as observation wells. Each well was pumped at a constant rate of 91 L/min for six hours and was then allowed to recover. Drawdown observations during pumping and recovery were recorded manually and with electronic dataloggers. Pumping test data were analyzed using Aquifer Test Pro<sup>TM</sup> (V 2015.1) software.



Groundwater samples were collected at each well during the pumping tests. Samples were collected at three (3) hours and six (6) hours after the start of each test. Additional water quality sampling was conducted at five (5) neighboring offsite water supply wells. All groundwater samples were submitted for comprehensive testing of bacteriological, chemical and physical water quality parameters.

Paterson returned to site on June 23 and 24 2016 to collect additional groundwater samples from the onsite wells and select neighboring potable supply wells.

The analytical results for groundwater samples that were obtained from the three onsite test wells show that water quality at the site is acceptable and that there are no exceedances of the applicable health related parameter limits of the Ontario Drinking Water Standards (ODWS, 2003). Minor exceedances of the non-health related operational guidelines and aesthetic objectives were noted including hardness (TW1, TW2 and TW3), and TDS (TW1, TW3). These results are very similar to those obtained from the neighboring water supply wells that were tested.

Water quantity was assessed in terms of anticipated peak demand, long term safe yield and potential well interference. Peak demand based on four bedroom single family homes is estimated to be 18.75 L/min. Each test well was pumped at 114 L/min for six hours, in order to demonstrate that well yields at the proposed subdivision will be sufficient to handle peak demand loadings. A long term safe yield analysis indicates that well yields should be capable of yielding at least 3.6 times more water than the test pumping rate. A well interference model indicates a maximum anticipated drawdown of 1.3 m after 20 years of pumping at 3,000 L/day, which is approx. 10% of the available drawdown in the test wells.

Paterson personnel returned to site on December 7 and 8, 2021 to collect groundwater samples from TW1, TW2, and TW3. All groundwater samples collected were submitted for analytical testing of total metals, polycyclic aromatic hydrocarbons (PAH), polychlorinated biphenyls (PCB), benzene, toluene, ethylbenzene and xylene (BTEX), Dioxins and Furans. None of the samples submitted exceeded O.Reg 153 standards.

Future wells at the site should be constructed according to Ontario Regulation 903 and should be similar to the test wells that were installed and used as part of this investigation (i.e. 6.7 m steel casing to bedrock and depths of 20-25 m).

Raw water is expected to be relatively hard. Residential grade water softeners are recommended. Additional treatment to address TDS may be desired.



A predictive impact assessment for nitrates was conducted. The cumulative nitrate impact was calculated to be approximately 4.18 mg/L, which is well below the provincially mandated value of 10 mg/L. As such the impact of private sewage treatment systems on the drinking water aquifer will be acceptable.

Onsite sewage disposal needs can be accommodated by standard Class 4 sewage systems. The proposed Lot Development Plan (Drawing No. PH4398-1 - Lot Development Plan - Appendix 5) provides details of the proposed layout at each lot. Each home is to be serviced by a sewage system with a treatment capacity of 3,000 L/day.

The subject site is suitable for development as a residential subdivision at the proposed lot density. The hydrogeological recommendations contained within this report, if followed, will ensure that the development takes place in an effective manner, with a minimal impact on the natural environment.



# **Table of Contents**

1.0	INTRODUCTION	. 1
1.1	Terms of Reference	. 1
2.0	SITE DESCRIPTION	. 2
2.1	Site Location	. 2
2.2	Proposed Subdivision	. 2
2.3	Surrounding Land Uses	. 2
2.4	Potential Sources of Contamination	. 3
3.0	METHOD OF STUDY	. 7
3.1	Terrain Analysis	. 7
3.2	Well Record Search	. 8
3.3	Surrounding Permit to Take Water (PTTW)	. 8
3.4	Test Well Installation	. 8
3.5	Pumping Tests	10
3.6	Groundwater Sampling	11
3.7	Topographic Survey	12
4.0	GEOLOGY AND HYDROGEOLOGY	13
4.1	Surficial Geology	13
4.2	Bedrock Geology	13
4.3	Hydrogeology	13
4.4	Neighbouring Water Quality	15
5.0	AQUIFER ANALYSIS	16
5.1	Static Conditions	16
5.2	Aquifer Characteristics	17



	Groundwater Geochemistry Assessment	20
5.4	Water Quantity Assessment	24
5.4.	1 Peak Demand Water Usage	. 25
5.4.	2 Long Term Safe Yield	. 25
5.4.	3 Potential Well Interference	. 27
6.0	DEVELOPMENT CONSIDERATIONS	29
6.1	Site Development	29
6.2	Future Water Well Construction	29
6.3	Water Treatment	30
6.4	Predictive Impact Assessment for Nitrates	31
6.5	Wastewater Treatment and Disposal Options	34
6.6	Phosphorous Impact Assessment	35
7.0	CONCLUSIONS	38
8.0	RECOMMENDATIONS	39
	Water Supply	
8.1		39
8.1 8.2	Water Supply	39 40
8.1 8.2	Water Supply Wastewater Treatment STATEMENT OF LIMITATIONS	39 40 <b>42</b>
8.1 8.2 <b>9.0</b>	Water Supply Wastewater Treatment STATEMENT OF LIMITATIONS	39 40 <b>42</b>
8.1 8.2 <b>9.0</b> <b>10.0</b>	Water Supply Wastewater Treatment STATEMENT OF LIMITATIONS	39 40 <b>42</b>
8.1 8.2 <b>9.0</b> <b>10.0</b>	Water Supply  Wastewater Treatment  STATEMENT OF LIMITATIONS	39 40 <b>42</b> <b>43</b>
8.1 8.2 9.0 10.0 Tal	Water Supply  Wastewater Treatment  STATEMENT OF LIMITATIONS	39 40 <b>42</b> <b>43</b>
8.1 8.2 9.0 10.0 Table	Wastewater Treatment  STATEMENT OF LIMITATIONS  REFERENCES  oles  1 - Test Wells Summary	39 40 <b>42</b> <b>43</b> .9
8.1 8.2 9.0 10.0 Table Table	Wastewater Treatment  STATEMENT OF LIMITATIONS  REFERENCES  e 1 - Test Wells Summary  e 2 - MECP Water Well Records Summary  1	39 40 <b>42</b> <b>43</b> .9



Table 6 - Summary of Aquifer Characteristics	19
Table 7 – Test Well Geochemistry - Onsite Wells - General	20
Table 8 – Test Well Geochemistry - Onsite Wells - Metals	23
Table 9 - Test Well Geochemistry - Onsite Wells - VOCs	24
Table 10 - 20 Year Safe Yield	26
Table 11 - Potable Supply Well Geochemistry - Offsite Wells - Nitrate Species	34
Figures	
Figure 1- Field Parameters	22
Figure 2 - Maximum Anticipated Drawdown	27

# **Appendices**

Appendix 1	Soil Profile and Test Data Sheets
	Symbols and Terms
	Grain Size Distribution Curves
Appendix 2	MECP Water Well Records for Test Wells TW1 to TW3
	MECP Water Well Records for Existing Neighboring Wells
Appendix 3	Certificates of Analysis for Water Samples (TW1 to TW3)
	Certificates of Analysis for Water Samples (Offsite Wells)
Appendix 4	Pumping Test Field Data Sheets
	Aquifer Analysis Data for Test Wells
	Determination of Potential Well Interference
	Predictive Impact Assessment for Nitrates
	Langlier and Ryznar Index Calculations



Appendix 5 Figure-1 - Site Location Plan

Figure-2 – Overburden Geology

Figure-3 - Bedrock Geology

Figure-4 – MECP Water Well Location Plan

Figure-5 - Generalized North - South Site Cross-Section

Drawing PH4398-1- Lot Development Plan Drawing PH4398-2 - Test Hole Location Plan

August 23, 2022 Page ix



## 1.0 INTRODUCTION

#### 1.1 Terms of Reference

Paterson Group (Paterson) was retained by Southwell Homes Ltd. to update the Hydrogeological Study and Terrain Analysis for a proposed rural residential subdivision situated on Part of Lot 4, Concession 10 in the geographic Township of Ramsay, Town of Mississippi Mills, Ontario. The property is situated on the south shore of the Mississippi River, in the Village of Appleton (Refer to Figure-1: Site Location Plan, located in Appendix 5).

The purpose of this study has been to ascertain and assess the specific terrain and hydrogeological conditions which currently exist beneath the subject property as they relate to the suitability of the site for residential development on private services.

This study was conducted in general accordance with Ontario Ministry of the Environment, Conservation and Parks (MECP) guidance as follows:

	Guideline D-5: Planning for Sewage and Water Services (August 1996).						
	Procedure D-5-4: Technical Guideline for Individual On-site Sewage Systems: Water Quality Impact Risk Assessment (August 1996).						
	Procedure D-5-5: Technical Guideline for Private Wells: Water Supply Assessment (August 1996).						
The in	vestigation involved the following components:						
☐ Review of available information regarding the subject site, the proposed subdivand surrounding lands.							
	Terrain analysis including a topographic survey, test hole investigation, soil texture analyses and review of previous subsurface investigations.						
	Hydrogeological water supply analysis including well record search, installation of test wells, pumping tests, groundwater sampling, geological information review, aquifer analysis and water quantity assessment.						
☐ Hydrogeological wastewater analysis including review of subdivision special conditions and nitrate impact assessment							



### 2.0 SITE DESCRIPTION

#### 2.1 Site Location

The subject site is a proposed residential development that occupies the eastern third of the subject property as indicated on Figure-1: Site Location Plan. The subject property has a total area of approximately 19.61 hectares (ha), and is located on the west side of Old Mill Lane, north of Apple Street in the Village of Appleton, Ontario. The property is situated on the south shore of the Mississippi River and is immediately adjacent to the Appleton Swamp.

The topography of the subject site slopes down towards the wetlands to the west. A small escarpment runs in a north-south direction along the western portion of the site. The escarpment separates the low lying swampy area to the west from the slightly elevated area to the east. The western portion of the property is located on the floodplain of the Mississippi River and will remain undeveloped.

## 2.2 Proposed Subdivision

The portion of the subject property that comprises the proposed subdivision (herein referred to as the 'subject site' or 'Site') encompasses a total area of approximately 6.99 hectares out of the 19.61 ha site area.

The current proposal calls for 14 residential lots and a park of variable sizes covering an area of approximately 6.06 ha within a total subdivision area of approximately 6.99 ha. Individual lot sizes range from 0.40 ha (Lot 1) to 0.57 ha (Lot 11), with the average lot size being 0.43 ha.

The lot layout, at the time of this submission is shown on Paterson Drawing PH4398-1 Lot Development Plan (see Appendix 5).

The development is intended to be serviced by individual water supply wells and Class 4 sewage disposal systems.

## 2.3 Surrounding Land Uses

Surrounding land uses within approx. 500 m of the proposed subdivision are described below:

#### ■ North

- Mississippi River (open water).
- Appleton Swamp (forest).



■ South

Ц	East	
	0	Residential houses along Old Mill Lane.
	0	Old Mill Lane right of way.
	0	Mississippi River.
	0	Residential houses on the east side of the river.
	0	Agricultural land on the far side of the Missisippi
	West	
	0	Appleton Swamp (forest).
	0	A golf course (Mississippi Golf Club).

Partial forest or unused / grazing land.

Residential houses.

All existing developments in the area utilize private individual water supply and onsite sewage systems.

Based on the available information, there are no obvious indicators of potential groundwater contamination present on the surrounding lands within 500 m of the subject property, which may negatively impact the proposed development.

A textile mill was previously located on the southern portion of the site. The former buildings were demolished and removed. A thorough environmental cleanup was conducted. Contamination issues at the site have been addressed and fully remediated (Paterson, 2010 and Paterson, 2022).

#### 2.4 Potential Sources of Contamination

A textile mill (Appletex Woolen Mill) was previously located on part of the southern portion of the site. The mill was operated from around the middle of the last century until the early 1990s.

Potential sources of contamination associated with woolen mills include heavy metals (from the use of colored dyes), and chlorinated solvents (used to clean up dyes). Other potential environmental concerns at the former mill include hydrocarbons (from use of liquid fuels for heating), and PCBs (from old electrical transformers).

The following is a brief coverage of the environmental assessment history of the site:

■ MOECC investigated a dam breach in 1990.



	A Phase I ESA by Dames and Moore in 1992 identified environmental concerns at the site including chemical discharge to lagoons, onsite storage of waste, liquid fuels handling, chemical storage and the presence of PCB containing equipment (limited sampling identified mercury at a concentration exceeding the provincial surface water limit in one of the ponds).					
	MOECC investigated the site in 1993 and found the concentrations of some heavy metals (lead and strontium) in the ponds were above provincial limits.					
■ WESA conducted test pitting and installed three boreholes/monitoring wells in 19 One test pit soil sample exceeded the remediation criteria for hexavalent chromic PCB containing transformers were present. Analysis of bedrock groundwast samples did not identify any concerns. The report states that "no further action recommended with regard to potential impacts on the groundwater regime arise from former industrial activities at the site".						
	A fire occurred at the mill building in November 1994. All PCB containing oil and equipment was subsequently removed from the site.					
	In 2007, an oil spill occurred in the vicinity of the former heating plant.					
	In 2007, two lagoons were breached resulting in further MOECC involvement. MOECC identified high concentrations of manganese in one sediment sample.					
	Paterson conducted test pitting and installed three boreholes/monitoring wells in 2008 (Paterson, 2009). Heavy metals (lead and vanadium) exceeded the soil remediation criteria at three test pit locations. Petroleum hydrocarbons exceeded the soil remediation criteria at one location. Petroleum hydrocarbons exceeded the groundwater remediation criteria at two monitoring well locations. PAHs exceeded the groundwater remediation criteria at one boreholes/monitoring well location. PAHs were detected in soil in the vicinity of the former mill building. Petroleum hydrocarbon free product was identified at two of the Paterson monitoring well locations. Various metals (cadmium, chromium, copper, nickel and zinc) from the three former ponds exceeded the sediment standards.					
	Paterson conducted a remediation program at the site from 2007 to 2010 (Paterson, 2010). Metals impacted surface soils (136 metric tons) were removed from several large areas including the area where the former ponds had been located. Petroleum hydrocarbon impacted soils (1,740 metric tons) were removed from one excavation in the vicinity of the former heating plant. A further 33,828 L of impacted groundwater was removed during the remediation program.					

Report: PH4398-1-REP.01

4



	Two (2) records of site condition (RSCs) were subsequently filed in the Environmental Site Registry (ESR) in 2010: RSC #97711 covers the bulk of the subject site and RSC #102721 is for the 30 m buffer area along the banks of the Mississippi River. The environmental condition of the subject property at the time the RSCs were filed, was in accordance with the then applicable 2004 MOECC Table 1 and Table 2 standards. The RSC's were filed prior to July 1, 2011, which is when the current regulation (O.Reg. 153/04 Records of Site Condition) came into effect.			
	On March 16, 2018, two boreholes (BH1-18 and BH2-18) were placed on the subject property, within the former remedial area along the bank of the Mississippi River. Monitor Wells (MW) were installed in BH1-18 and BH2-18.			
	On March 1, 2021 Paterson released a report PE1114-LET.03 dated March 1, 2021 which states that based on the findings of the groundwater programs, the groundwater has not been impacted by past on-site activities.			
	on a thorough review of all of the available environmental information about the site, lowing list of 'contaminants of concern' were identified:			
	Heavy metals (primarily copper, lead, mercury and chromium)			
	Volatile Organic Compounds (VOCs)			
	Petroleum Hydrocarbons (PHCs)			
	Polycyclic Aromatic Hydrocarbons (PAHs)			
	Polychlorinated Biphenyls (PCBs)			
	sk to water quality in the bedrock aquifer from these contaminants is considered to be mall due to the massive nature of the upper bedrock.			
contain conduction and sa	In order to demonstrate that there has been no impact to the bedrock aquifer from the listed contaminants, a comprehensive program of groundwater sampling and analysis was conducted in June of 2016. All three onsite wells (TW1, TW2 and TW3) were fully purged and sampled on June 23 and 24, 2016. The groundwater samples were submitted to Exova Laboratories of Ottawa Ontario for analysis of the following suite of parameters:			
	Subdivision supply (no bacteria)			
	VOCs			

Report: PH4398-1-REP.01 August 23, 2022



	PHCs							
	□ PAHS							
	□ PCBs							
	RVCA metals + hexavalent chromium							
for on labora conce	The 2016 analytical results were all non-detectible for VOCs, PHCs, PAHs and PCBs except or one low level detection of toluene on the sample from TW2 (and this is probably due to aboratory error). The toluene concentration is well below the maximum allowable concentration. The analytical results for general chemistry are consistent with previous indings from the same wells (i.e. elevated hardness and TDS). The analytical results from esting of metals were all either non-detectible or well below ODWS limits.							
fully p 8, 202	De Regulatory Authority Comments, the three onsite wells (TW1, TW2, and TW3) were urged until field parameters were noted to stabilize, and sampled on December 7 and 11. The groundwater samples were submitted to Eurofins Environment Testing Canada or analysis of the following suite of parameters:							
	Benzene, Toluene, Ethylbenzene and Xylene (BTEX)							
	□ Total Metals							
	PAHS							
	PCBs							
	Dioxins and Furans							

The results from the December 7 and 8, 2021 sampling program are all in compliance with the MECP O.Reg. 153 Table 1 and MECP Table 2 standards.

The comprehensive groundwater testing program did not identify any environmental concerns. The bedrock aquifer beneath the site has demonstrated that it can provide water that is safe and suitable for human consumption.



## 3.0 METHOD OF STUDY

## 3.1 Terrain Analysis

Subsurface investigations (drilling and test pitting) were conducted at the site in 2008, 2015 and 2018. Refer to Paterson Drawing No. PH4398-2 – Test Hole Location Plan, located in Appendix 5.

Five (5) boreholes were drilled in August and October, 2008 by Paterson (Paterson, 2009). A series of 21 test pits were excavated by Paterson in 2008. Test pit and auger hole graphical logs are included in Appendix 1. Borehole graphical logs are provided in Appendix 2.

A series of eight (8) hand auger test holes were completed at the site by Paterson on August 28 and 31, 2015 to further delineate subsurface soil conditions.

Additional test pitting was conducted at the site on August 18, 2016 in order to obtain overburden thickness information at specific locations across the site. Test pitting was completed using a backhoe. A total of 24 test pits were excavated to a maximum depth of 3 m below ground surface (i.e. maximum reach of backhoe).

Two boreholes (BH1-18 and BH2-18) were placed on the subject property on March 16, 2018, within the former remedial area along the bank of the Mississippi River. Monitoring Wells (MW) were installed in BH1-18 and BH2-18.

Test pit locations were recorded and the subsurface conditions, including the soil morphology and depth to the groundwater table (where encountered), were carefully observed and recorded as the test pits were advanced. Representative samples of the soils were recovered from the test pits. All samples were classified texturally in the field and sealed in proper containers for reference purposes and laboratory analysis. Soil sample depths are indicated on the Soil Profile and Test Data sheets provided in Appendix 1.

Four (4) representative soil samples from the hand auger drilling program conducted in August 2015 were submitted to the Paterson materials testing laboratory in Ottawa for grain size analysis. Results of the soil testing are provided on the Grain Size Distribution curves included in Appendix 1.

Three test pits (TP18, TP21 and TP22) encountered significant amounts of fabric waste. All of the soil and debris was subsequently removed from this area.



## 3.2 Well Record Search

A review of available MOECC Water Well Records within a 500 m radius of the site was undertaken as part this study. Water well record information was obtained directly from the MOECC water well records interactive GIS system located at:

http://www.ontario.ca/environment-and-energy/map-well-records.

Overburden thickness, depth of casing, aquifer interception points and reported well yields were reviewed in detail in order to assist in establishing a hydrogeological conceptual model for the site.

## 3.3 Surrounding Permit to Take Water (PTTW)

A search of the MECP Permit to Take Water database provided one active PTTW within 500 m of the subject site. Permit Number 0507-9D5Q5X, located approximately 85 m east of the subject site, has been registered to Canadian Hydro Developers Inc. and contains one source. The permit is provided as power production, with a maximum taking of 3,500,000,000 L/day. The permit expires on January 15, 2024.

A search of the MECP Environmental Activity and Sector Registry (EASR) database did not provide any active EASR's within 500 m of the subject site.

This water taking will not be affected by the proposed residential development on the subject site.

#### 3.4 Test Well Installation

Three (3) test wells (TW1, TW2 and TW3) were installed at the subject site on June 22 and 23, 2015. The test well locations were selected to provide adequate coverage of aquifer conditions across the site and are suitably constructed to ensure an adequate prediction of the quality and quantity of groundwater that will be provided by future wells at the site. Test well locations are indicated on Drawing No. PH4398-2 - Test Hole Locations (Appendix 5).

The test wells were drilled by Air Rock Drilling Co. Ltd. (Well Contractor License No.1119). A technical representative from Paterson was present during the installation of well casing and grouting of the annular space for each test well. The MOECC Water Well Records for each test well are included in Appendix 2.

It is intended that the test wells will be used as private water supply wells for individual lots in the proposed subdivision. If for any reason one or more of the test wells cannot be utilized



for that purpose, the test well(s) should be abandoned according to the requirements of O.Reg. 903.

	TEST WELLS SUMMARY						
Well ID	Year drilled	Depth to BR (m)	Casing depth (m)	Depth to water bearing fractures (m)	Total depth (m)	Recommended pumping rate (L/min)	
TW1	2015	1.22	6.10	20	21.64	91+	
TW2	2015	0.91	6.10	20	21.34	91+	
TW3	2015	3.66	6.40	11.89 / 18.29	20.42	91+	

Table 1 - Test Wells Summary

#### TW1

A 248 mm diameter casing hole was advanced using a rotary tri-cone bit through the sandy overburden material to the limestone/dolostone bedrock, which was encountered at a depth of approximately 1.2 m bgs. The casing hole was advanced into the bedrock an additional 4.9 m to ensure that the casing was seated into competent (i.e. unfractured) bedrock.

A new 6.7 m long section of 152 mm diameter steel casing was installed in the casing hole. Casing stickup is approximately 0.6 m above ground surface. The annular space was grouted using a bentonite grout slurry pumped to the bottom of the annular space using pressure grouting equipment. The return of the grout to ground surface was visually observed by the Paterson representative. The casing installation and grouting of the annular space is considered to be in compliance with Ontario Regulation (O.Reg.) 903.

After the completion of the casing installation the open borehole was advanced using a 152 mm diameter air percussion button bit to a total depth of 21.6 m bgs.

The well contractor reported a significant influx of groundwater at a depth of 19.8 m bgs.

Following completion of the well installation Air Rock Drilling Co. Ltd. developed the well and conducted shock chlorination (disinfection) in accordance with O.Reg. 903.

A one hour constant rate pumping test was then carried out. A pumping rate of 91 L/min was based on the preliminary findings of the well contractor at the time of installation. The well contractor measured a drawdown of 0.38 m at the end of the one hour test.

#### TW2

A 248 mm diameter casing hole was advanced using a rotary tri-cone bit through the sandy overburden material to the limestone/dolostone bedrock, which was encountered at a depth



of approximately 0.9 m bgs. The casing hole was advanced into the bedrock an additional 5.2 m to ensure that the casing was seated into competent bedrock.

A new 6.7 m long section of 152 mm diameter steel casing was installed in the casing hole. Casing stickup is approximately 0.6 m above ground surface. Grouting of the annular space was observed by the Paterson representative and is considered to be in compliance with O.Reg. 903. The borehole was advanced using a 150 mm diameter air percussion button bit to a total depth of 21.3 m bgs.

The well contractor reported a significant influx of groundwater at a depth of 19.5 m bgs.

Following completion of the well installation Air Rock Drilling Co. Ltd. developed the well and conducted shock chlorination (disinfection) in accordance with O.Reg. 903.

A one hour constant rate pumping test was then carried out. The chosen pumping rate 91 L/min resulted in a measured drawdown of 0.30 m at the end of the one hour test.

#### TW3

A 248 mm diameter casing hole was advanced using a rotary tri-cone bit through unconsolidated sand and fill material to the limestone/dolostone bedrock, which was encountered at a depth of approximately 3.7 m bgs. The casing hole was advanced into the bedrock an additional 2.1 m to ensure that the casing was seated into competent bedrock.

A new 6.7 m long section of 152 mm diameter steel casing was installed in the casing hole. Casing stickup is approximately 0.6 m above ground surface. Grouting of the annular space was observed by the Paterson representative and is considered to be in compliance with O.Reg. 903. The borehole was advanced using a 150 mm diameter air percussion button bit to a total depth of 20.42 m bgs.

The well contractor reported a significant influx of groundwater at a depth of 18.3 m bgs.

Following completion of the well installation Air Rock Drilling Co. Ltd. developed the well and conducted shock chlorination (disinfection) in accordance with O.Reg. 903.

A one hour constant rate pumping test was the carried out. The chosen pumping rate of 91 L/min resulted in a measured a drawdown of 0.81 m at the end of the one hour test.

## 3.5 Pumping Tests

Pumping tests were conducted sequentially at each test well using the other test wells as observation wells. The pumping tests were carried out following Air Rock's development of each well. All tests began with a static water level and involved pumping at a fixed rate



(+/- 5%) for six hours. Water levels were measured at the pumping well and observations wells at one minute intervals, and the pumped water was discharged far enough away from the test wells to ensure that artificial recharge did not occur.

Each of the test wells was pumped at a constant rate of 114 L/min for six hours and was then allowed to recover. The pumping discharge rates (114 L/min for each test) were selected to ensure a demonstrable reduction in potentiometric head (i.e. a lowering of the static water levels) within the water supply aquifer being tested. During the pumping test, the pumping rate was monitored at 60 minute intervals in order to ensure that the rate of discharge remained reasonable constant (i.e. < 5% variation).

Drawdown observations during pumping and recovery were recorded using manual measurements taken with an electronic water level tape. Electronic dataloggers (Schlumberger Micro-Diver™) were installed in each of the test wells prior to the test program. Full recovery was monitored using the dataloggers which were not removed from the wells until at least 24 hours after each pumping test.

Turbidity and free chlorine residual measurements were taken using a Hanna HI93414 Fast Tracker portable meter at the well head at regular intervals during each pumping test. No residual chlorine was detected at the time of water sample collection.

Field measurements of pH, temperature, conductivity and TDS were carried out during each test using an Extech<sup>TM</sup> ExStik II portable multi-meter. Field parameter results are included on the field test sheets in Appendix 4.

## 3.6 Groundwater Sampling

Groundwater samples were collected at each well during the pumping tests. Samples were collected at 3 hours and 6 hours after the start of each test. Prior to collection of the pumping test water samples, the free chlorine residual was verified to be non-detectable using field test equipment.

Five (5) offsite water supply wells were also sampled as part of the investigation. The locations are indicated on Drawing No. PH4398-2 Test Hole Location (Appendix 5). A well and septic owner survey was conducted at offsite well locations in August, 2015.

All groundwater samples were submitted for comprehensive testing of bacteriological, chemical and physical water quality parameters consistent with standard 'Subdivision Assessment Package' suite of parameters. One sample from test well TW3 was submitted for analysis of metals and selected volatile organic compounds (VOCs).



No methane or other potentially explosive gases were encountered during the water supply assessment.

All samples were collected unfiltered and unchlorinated and were placed directly into clean bottles supplied by the analytical laboratory. Samples were placed immediately into a cooler with ice and were transported directly to the Exova laboratory in Ottawa. All samples were received by the laboratory within 24 hours of collection.

## 3.7 Topographic Survey

A topographic survey of the site was conducted by G.A. Smith Surveying Ltd. of Carleton Place Ontario in October 2014. The survey information was used to develop the Lot Development Plan (Paterson Drawing PH4398-1) included in Appendix 5.



### 4.0 GEOLOGY AND HYDROGEOLOGY

## 4.1 Surficial Geology

The subsurface investigations conducted by Paterson identified a variable thickness layer of sand and gravel fill over discontinuous native till, over bedrock. Available Ontario Geological Survey (OGS) mapping suggest that the site is in an area of exposed Paleozoic Bedrock and Organic Deposits. This information conflicts with onsite observations from the subsurface investigations. Surficial soil delineation mapping data from the OGS Earth website is included in Figure-2: Surficial Soil Delineation Mapping (Appendix 5).

Based on the test pit and borehole program, overburden thickness across the site is variable with thickness typically ranging from bedrock at surface to 4.6 m. Several small isolated areas of bedrock outcrop occur at the site. Most of the site (more than 95%) is covered with native soil and/or clean fill material. Refer to the Soil Profile and Test Data sheets in Appendix 1 for the details of the soil profile at each test hole location. Textural soil classifications are provided in Appendix 1. Test hole locations are summarized on the Test Hole Location Plan (Drawing No. PH4398-2 in Appendix 5).

## 4.2 Bedrock Geology

Geological mapping information provided by OGS reveals that the site and immediate surroundings are underlain by dolostone and sandstone of the lower Ordovician Oxford Formation, which is part of the Beekmantown Group, as indicated in Figure-3: Bedrock Geology (Appendix 5).

A review of the available MOECC Water Well Records shows that wells in the surrounding area have encountered limestone and sandstone (please note that dolostone is often interpreted as limestone by drilling contractors as it has a very similar appearance and is often associated with limestone). Dolostone typically occurs due to magnesium replacement of the calcium in limestone during lithification, and is very common in the Ottawa region.

## 4.3 Hydrogeology

From a hydrogeological perspective, 'aquifer zones' within horizontally bedded carbonate strata are typically associated with bedding plane fracture zones and associated interconnected vertical and sub-vertical fracturing. Relatively unfractured layers behave like aquitards.

The locations of MOECC Water Well Records located within a 500 m radius of the site are included on Figure 4 - MECP Water Well Location Plan (Please note: well location accuracy



is variable based on the MOECC database). A total of 27 well records were identified within 500 m of the site, on the west side of the Mississippi River. Table 1: MOECC Water Well Records Summary (below) provides a summary of hydrogeological information obtained from the available well records.

Well Record ID	Year Drilled	Depth to Bedrock (m)	Casing Depth (m)	Depth to Water Bearing Fractures (m)		Total Depth (m)	Recommended Pumping Rate (L/min)
Well Reco	rds located to the	west of the N	Mississippi River				
3502099	1958	0.0	4.3	13.1		14.3	not provided
3502100	1952	0.6	1.8	18.6		20.4	not provided
3502101	1958	1.2	7.0	14.0		15.2	not provided
3502129	1949	1.2	1.8	18.6		20.4	not provided
3502130	1951	2.4	3.2	18.9		19.5	not provided
3502135	1959	1.8	3.0	15.2		19.5	11.4
3502138	not provided	3.0	3.7	20.7		22.3	not provided
3502139	1961	3.7	4.0	27.1	34.1	38.1	132.5
3502152	1964	1.5	3.7	21.3		21.3	45.4
3503276	1972	0.6	7.6	29.9		31.4	68.2
3503339	1973	0.3	7.6	8.2	19.5	19.8	18.9
3503366	1973	0.6	6.7	18.3		19.5	90.9
3503546	1973	0.9	7.6	18.3		19.5	136.4
3504685	1977	0.9	6.7	19.8		22.9	22.7
3504686	1977	1.2	6.7	21.0		22.9	22.7
3504687	1977	1.2	6.7	28.0		30.5	22.7
3504689	1977	0.6	6.7	20.7		22.9	22.7
3504691	1977	0.9	6.7	21.0		22.9	26.5
3504813	1977	0.6	6.7	35.7		37.8	40.9
3505232	1977	1.2	6.7	20.7		22.9	not provided
3505550	1979	0.6	7.0	15.8		20.7	94.6
3507000	1984	0.9	6.1	18.3		19.8	68.2
3507253	1985	3.0	6.1	19.2		19.8	26.5
7235377	2014		Aban	doning Red	ord - PVC	Well	
7244927	2015	1.2	6.1	19.5		21.6	91.0
7244928	2015	0.9	6.1	19.5		21.3	90.9
7244929	2015	3.7	6.4	11.9	18.3	20.4	91.0

Table 2 - MECP Water Well Records Summary

Depth to bedrock varies from at ground surface to 3.7 m bgs in the available well records. The depth to significant water bearing fractures varies from 8.2 to 35.7 m bgs.



The pumping rates recommended by the drilling contractor at the time of well installation vary from 11 to 136 liters/minute (L/min). The average rate of pumping based on the available well records that included recommended pumping rates is 59 L/min.

The site is considered to be hydrogeologically sensitive due to bedrock occurring within 2 m of the ground surface. It should be noted that although the site is considered hydrogeologically sensitive, septic impacts were not observed in the groundwater analytical results from the pumping tests of the onsite wells. The presence of relatively shallow overburden and isolated bedrock outcrops will not promote higher than anticipated rates of infiltration due to the massive nature of the upper bedrock strata. No significant fracturing was identified in bedrock outcrops at the site. No karst related features were identified in outcrops at the site. The site is not located in an area of potential or inferred karst as determined by OGS.

## 4.4 Neighbouring Water Quality

Additional water quality sampling was conducted at five (5) offsite water supply wells. The wells that were sampled are all used for private domestic water supply at residences located along Old Mill Lane, Wilson Street and Apple Street, in close proximity to the subject site.

The locations of the offsite water wells that were sampled are included on Drawing No. PH4398-2 Test Hole Location (Appendix 5). Available Water Well Record information is included in Appendix 2.

A summary of the laboratory water quality results for the offsite sampling is presented in Table 2: Groundwater Geochemistry – Offsite Wells (below). Laboratory certificates of analysis are included for reference purposes in Appendix 3.

Analysis of the water quality data for the offsite water supply wells reveals that the aquifer has not been adversely impacted as a result of the existing development in the area. The development density of the existing lots that border the subject site along Old Mill Lane and Apple Street is approximately 7.2 lots/hectare. The proposed development density is approximately 0.7 lots/hectare, so the proposed development is unlikely to have a significant impact on groundwater quality.

Several exceedances of operational and aesthetic guideline limits are noted for Hardness, TDS, colour and DOC.



		OD	ws	OFF-SITE WELL						
PARAMETER	UNITS	LIMIT	TYPE	104 Old Mill	116 Old Mill	124 Wilson	119 Old Mill	110 Apple		
		LIMIT	TYPE	15-Dec-09	01-Feb-10	23-Dec-09	28-Aug-15	28-Aug-15		
MICROBIOLOGICAL										
Escherichia Coli (E.Coli)	ct/100mL	0	MAC	0	0		0	0		
Total Coliforms	ct/100mL	0	MAC	0	0		0	0		
Heterotrophic Plate Count	ct/1mL			0	0					
Faecal Coliforms	ct/100mL			0	0					
Faecal Streptococcus	ct/100mL			0	0					
GENERAL CHEMICAL - HE	ALTH RELA	TED	•							
Fluoride	mg/L	1.5(2.4)	MAC	0.26	0.31	0.32	0.32	0.43		
Nitrite	mg/L	1	MAC	<0.10	<0.10	<0.10	<0.10	<0.10		
Nitrate	mg/L	10	MAC	0.6	0.41	5.30	<0.10	1.23		
Turbidity	NTU	1.0(5.0)	MAC/AO	0.2	0.3	0.1	0.6	0.1		
Ammonia	mg/L	, ,		< 0.02	< 0.02		0.02	0.02		
TKN	mg/L			<0.10	<0.10		<0.1	<0.1		
GENERAL CHEMICAL - AE		LATED								
Hardness	mg/L	100	OG	322	376		370	430		
Ion Balance	unitless			1.04	1.01		1.04	0.98		
TDS	mg/L	500	AO	417	487	832	506	611		
Alkalinity	mg/L	500	OG	279	339	339	319	352		
Chloride	mg/L	250	AO	19	32	177	50	84		
Colour	TČU	5	AO	4	<2	3	18	16		
Conductivity	uS/cm			641	749	1280	779	940		
pΗ	unitless	6.5-8.5	AO	7.86	7.70	7.67	8.16	8.27		
Sulphide	mg/L	0.05	AO	<0.01	<0.01		<0.02	< 0.02		
Sulphate	mg/L	500	AO	39	33	40	38	39		
Calcium	mg/L			86	98		92	98		
Iron	mg/L	0.3	AO	< 0.03	<0.03		<0.03	<0.03		
Potassium	mg/L			3	5		4	9		
Magnesium	mg/L			26	32		34	35		
Manganese	mg/L	0.05	AO	< 0.01	< 0.01		<0.01	<0.01		
Sodium	mg/L	200	AO	17	20		33	30		
Phenols	mg/L	200	710	<0.001	<0.001		<0.001	< 0.001		
Tannin & Lignin	mg/L			<0.1	<0.1	<0.1	0.2	<0.001		
DOC	mg/L	5	AO	2.2	1.8	50.1	63.9	65.1		

Table 3 - Potable Supply Well Geochemistry - Offsite Wells

## 5.0 AQUIFER ANALYSIS

The results of the groundwater review and pumping tests performed on the test wells are presented in the following sections.

#### 5.1 Static Conditions

Subsurface conditions are indicated in a cross-section which is included as Figure-5: Generalized North - South Site Cross-Section (Appendix 5). The cross-section shows bedrock and overburden units as well as static groundwater levels in the test wells. Static water level data is summarized in Table 4: Water Level Elevations (below).

Report: PH4398-1-REP.01



WATER LEVE	L ELEVATIONS	3			
Test Well ID	Date	Elevation Ground Surface (m)	Elevation Top of Casing (m)	Water Level Below Top of Casing (m)	Water Elevation (m)
	08-Jul-15			11.13	118.33
TW1	15-Jul-15	129.00	129.46	11.22	118.24
	07-Dec-21			11.12	118.34
	08-Jul-15			9.06	118.33
TW2	15-Jul-15	126.89	127.39	9.17	118.22
	08-Dec-21			8.83	118.56
	08-Jul-15			5.97	118.36
TW3	15-Jul-15	123.93	124.33	6.06	118.27
	08-Dec-21			5.94	118.39

Note: Elevations are calculated relative to assumed local elevation from topographic survey, and are not specifically accurate relative to mean sea level.

Table 4 - Water Level Elevations

Prior to the initiation of the pumping tests, water levels were measured in the three (3) test wells. The static groundwater levels were between 118.33 and 118.36 m above sea level (ASL) on July 8, 2015 prior to the pumping tests. The groundwater elevations suggest that groundwater flow in the bedrock is from south to north. The three wells were completed in the same geological unit (dolostone) and at relatively similar depths (Figure-5: Generalized North - South Site Cross-Section). This information is consistent with the expected direction of groundwater flow, which is towards the Mississippi River.

The horizontal hydraulic gradient in the shallow bedrock is estimated at be approximately 0.0003 based on an estimated head difference of 3 cm over 95 m.

## 5.2 Aquifer Characteristics

Table 5: Summary of Pumping Tests (below) provides a summary of the pumping test program including drawdown observed at each pumping well and at observation wells during pumping.



SUMMARY OF	SUMMARY OF PUMPING TESTS										
Pumping Well ID	Pumping Rate (L/min)	Maximum Drawdown in Pumping Well (m)	Observation Well ID	Max Drawdown in Observation Well (m below top of casing)	Distance between Pumping Well and Observation Well (m)						
TW1	114	0.53	TW2	0.23	140						
1001	114	0.55	TW3	0.42	95						
TMO	44.4	0.47	TW1	0.42	140						
TW2	114	0.47	TW3	0.4	206						
TM2	114	0.77	TW1	0.42	95						
TW3	114	0.77	TW2	0.4	206						

Note: Drawdown values calculated from manual field measurements taken during pumping tests

Table 5 - Summary of Pumping Tests

Pumping test data were analyzed using Aquifer Test Pro<sup>TM</sup> (V 2015.1) software. Drawdown data from dataloggers were analyzed using Theis (Theis, 1935), Theis with Jacob correction (Jacob, 1944) and Cooper-Jacob I (Cooper and Jacob, 1946) methods of analysis. Datalogger recovery data was analyzed using Theis (Theis, 1935).

All pressure data from the dataloggers was corrected for atmospheric pressure variations (i.e. barometric compensation) using Schlumberger Diver-Office<sup>™</sup> software and a barometric pressure data logger that was deployed during the investigation.

The aquifer characteristics determined from the three pumping tests are summarized in Table 6: Summary of Aquifer Characteristics (below).



Analysis	Well	Transmissivity (m2/d)	Storativity	
Test 1				
Theis	TW2	2.05E+02	3.05E-06	
Theis	TW3	2.20E+02	4.39E-06	
Theis Jacob	TW2	2.08E+02	3.20E-06	
Theis Jacob	TW3	2.22E+02	4.64E-06	
Cooper Jacob I	TW2	2.05E+02	3.05E-06	
Cooper Jacob I	TW3	2.09E+02	5.87E-06	
Theis Recovery	TW2	1.77E+02		
Theis Recovery	TW3	1.70E+02		
	Test 1 Average	2.02E+02	4.03E-06	
Test 2				
Theis	TW1	3.58E+02	1.00E-07	
Theis	TW2	1.53E+02	1.00E-07	
Theis Jacob	TW1	3.65E+02	1.00E-07	
Theis Jacob	TW2	2.80E+02	1.37E-10	
Cooper Jacob I	TW1	4.56E+02	5.39E-09	
Cooper Jacob I	TW2	2.73E+02	1.17E-10	
Theis Recovery	TW1	5.45E+02		
Theis Recovery	TW2	4.52E+02		
	Test 2 Average	3.60E+02	5.09E-08	
Test 3				
Theis	TW1	4.12E+02	1.00E-07	
Theis	TW3	2.79E+02	1.00E-07	
Theis Jacob	TW1	3.65E+02	1.00E-07	
Theis Jacob	TW3	2.85E+02	1.00E-07	
Cooper Jacob I	TW1	4.12E+02	1.00E-07	
Cooper Jacob I	TW3	2.79E+02	1.00E-07	
Theis Recovery	TW1	2.78E+02		
Theis Recovery	TW3	1.98E+02		
	Test 3 Average	3.14E+02	1.00E-07	
	Average for all tests	2.92E+02	1.39E-06	

Table 6 - Summary of Aquifer Characteristics

19



## 5.3 Groundwater Geochemistry Assessment

Water quality analysis data from the test wells is summarized in Table 7: Onsite Groundwater, General Geochemistry, and Table 8: Onsite Groundwater Geochemistry, Metals and VOCs (below). The analytical results for the six (6) groundwater samples that were obtained from the three onsite test wells show that water quality at the subject site is acceptable and that there are no exceedances of the applicable health related parameter limits of the Ontario Drinking Water Standards (ODWS).

		00	WS	TEST WELL								
					TW 1		TW 2			TW 3		
PARAMETER	UNITS	LIMIT	TYPE	11-J	ul-15	23-Jun-16	13-J	ul-15	24-Jun-16	10-J	ul-15	23-Jun-16
				3hr	6hr		3hr	6hr		3hr	6hr	
MICROBIOLOGI	CAL											
Escherichia Coli	ct/100mL	0	MAC	0	0	-	0	0	-	0	0	-
Total Coliforms	ct/100mL	0	MAC	0	0	-	0	0	-	0	1	-
GENERAL CHE	IICAL - HEA	LTH RELA	TED									
Fluoride	mg/L	1.5(2.4)	MAC	0.39	0.32	0.41	0.33	0.31	0.33	0.43	0.43	0.4
Nitrite	mg/L	1	MAC	<0.10	<0.10	<0.10	<0.10	<0.10	<0.10	<0.10	<0.10	<0.10
Nitrate	mg/L	10	MAC	0.72	0.73	1.36	0.16	0.23	0.7	0.93	1.16	0.48
Turbidity - Lab	NTU	1.0(5.0)	MAC/AO	2.7	0.2	0.1	1.0	1.6	0.5	0.2	0.2	0.3
Ammonia	mg/L			0.02	0.02	0.01	0.02	0.03	0.03	< 0.05	<0.05	0.1
TKN	mg/L			<0.10	<0.10	0.2	0.20	0.10	0.20	0.14	0.33	0.3
GENERAL CHE	MICAL - AES	THETIC RE	LATED									
Hardness	mg/L	100	OG	383	383	394	346	348	368	414	419	409
TDS	mg/L	500	AO	520	520	544	449	460	526	565	578	621
Alkalinity	mg/L	500	OG	329	343	358	322	316	327	358	369	439
Chloride	mg/L	250	AO	53	56	60	30	34	60	62	68	57
Colour	TCU	5	AO	<2	<2	<2	11	11	4	<2	<2	2
Conductivity	uS/cm			800	815	837	691	707	810	869	869	955
pН	unitless	6.5-8.5	AO	7.94	7.98	8.19	7.98	7.91	8.1	7.70	7.76	8.04
Sulphide	mg/L	0.05	AO	<0.02	<0.02	<0.02	<0.02	<0.02	<0.02	<0.02	<0.02	<0.02
Sulphate	mg/L	500	AO	40	36	40	37	37	41	36	35	34
Calcium	mg/L			94	96	95	89	90	93	100	102	98
Iron	mg/L	0.3	AO	< 0.03	< 0.03	< 0.03	0.18	0.16	0.1	< 0.03	< 0.03	<0.03
Potassium	mg/L			7	7	7	3	3	3	7	7	7
Magnesium	mg/L			36	37	38	30	30	33	40	40	40
Manganese	mg/L	0.05	AO	<0.01	<0.01	<0.01	<0.01	<0.01	0.01	0.01	0.01	0.02
Sodium	mg/L	200	AO	31	32	36	18	19	38	39	42	66
Phenols	mg/L			<0.001	<0.001	<0.001	<0.001	<0.001	<0.001	<0.002	<0.002	<0.001
Tannin & Lignin	mg/L			<0.1	<0.1	<0.1	<0.1	<0.1	<0.1	<0.1	<0.1	0.2
DOC	mg/L	5	AO	75.4	71.2	1.6	70.3	73	2.4	2.3	2.1	3.5

Table 7 - Test Well Geochemistry - Onsite Wells - General



The total coliform level in TW3 was 1 count/100 ml which exceeds the MAC of 0 counts/100 mL in the sample taken at the end of the six hour pumping test. Please note that the total coliform count was zero in the sample that was collected from TW3 after three hours of pumping. The result for the six hour sample is considered to be anomalous and is probably due to sample contamination at the time of sampling. MOE Guideline D-5-5 notes that total coliform counts of less than 6 counts/100 ml shall be considered as acceptable (MOE, 1996).

All test wells were purged and resampled on June 23, 24 2016, at which point Colour and DOC were below the Procedure D-5-5 Guideline limits.

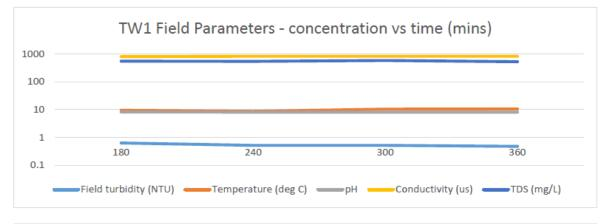
With respect to aesthetic objectives and operational guidelines, the analytical results indicate some minor exceedances of the non-health related guidelines and objectives as follows:

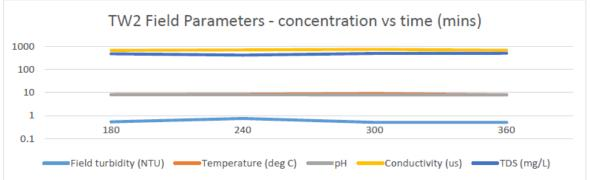
- Hardness (operation guideline) at TW1, TW2 and TW3.
- Total Dissolved Solids (aesthetic objective) at TW1 and TW3.

Laboratory determined turbidity levels were elevated at TW1 and TW2 after 3 hours of pumping at each location. The field turbidity measurement results were below Maximum Acceptable Concentration (MAC) limit, however, as were the 6 hour sample results (lab and field results). Turbidity results for the site are therefore considered to be acceptable.

Field parameter results for the final 3.5 hours of each test are shown graphically below:







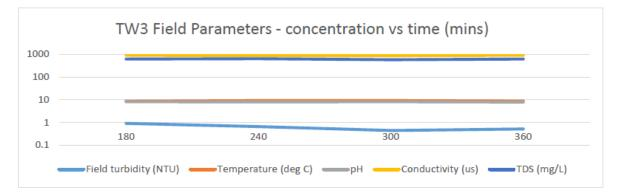


Figure 1 – Test Well Field Parameters

Hardness, an operational guideline, does not appear in the ODWS. Rather it appears in the Technical Support Documents for Drinking Water Standards, Objectives and Guidelines (Technical Support Documents) as a parameter with an operational guideline of 100 mg/L. At the measured concentrations, the water is considered to be moderately hard, which is typical of wells drilled throughout eastern Ontario.

Total dissolved solids (TDS) refers to the concentration of inorganic substances dissolved in water. The main constituents are typically chloride, sulphates, calcium, magnesium and bicarbonates. There are various levels of the constituents at a low level and it is not



anticipated that they will cause an issue with taste. A point of use reverse osmosis unit may be installed if a homeowner desires for drinking purposes. As such, no taste problems will occur when the system is used.

The Langelier Saturation Index (Langelier, 1936) is used to predict the calcium carbonate stability of water. It indicates whether the water will precipitate, dissolve, or be in equilibrium with calcium carbonate. The results of the Langelier calculation indicate the water is super saturated and tends to precipitate a scale layer of calcium carbonate (scale forming but non-corrosive). See Appendix 4 for calculation details.

The Ryznar Stability Index (Ryznar, 1944) uses a database of scale thickness measurements in municipal water systems to predict the effect of water chemistry. The RSI was developed from empirical observations of corrosion rates and film formation in steel water mains. The results of the RSI calculation indicates that scale will form. See Appendix 4 for calculation details.

Water quality analysis data for metals and VOC testing is summarized in Table 8 and Table 9 below.

		O	DWS	TW1		T\	N2	TW 3		
		LIMIT	TYPE	23-Jun-16	07-Dec-21	24-Jun-16	08-Dec-21	10-Jul-15	23-Jun-16	08-Dec-21
METALS		•	•							
Antimony	mg/L	0.006	IMAC	<0.0005	<0.0005	<0.0005	<0.0005	<0.0005	<0.0005	<0.0005
Arsenic	mg/L	0.025	IMAC	<0.001	< 0.001	<0.001	< 0.001	<0.001	< 0.001	< 0.001
Barium	mg/L	1	MAC	0.22	0.21	0.27	0.24	0.21	0.24	0.23
Beryllium	mg/L			< 0.0005	<0.0005	<0.0005	<0.0005	< 0.0005	<0.0005	< 0.0005
Boron	mg/L	5	IMAC	0.15	0.15	0.14	0.13	0.14	0.15	0.13
Cadmuim	mg/L	0.005	MAC	< 0.0001	<0.0001	<0.0001	<0.0001	<0.0001	<0.0001	<0.0001
Chromium	mg/L	0.05	MAC	<0.001	<0.001	<0.001	< 0.001	<0.001	<0.001	< 0.001
Chromium VI	mg/L			<0.010	<0.010	<0.010	< 0.010	-	<0.010	<0.010
Copper	mg/L	1	AO	<0.001	0.002	<0.001	0.002	<0.001	<0.001	0.002
ead	mg/L	0.01	MAC	<0.001	<0.001	<0.001	< 0.001	<0.001	<0.001	<0.001
Mercury	mg/L	0.001	MAC	<0.0001	<0.0001	<0.0001	<0.0001	<0.0001	<0.0001	<0.0001
Molybdenum	mg/L			<0.005	<0.005	<0.005	< 0.005	< 0.005	<0.005	<0.005
Nickel	mg/L			<0.005	< 0.005	<0.005	< 0.005	< 0.005	< 0.005	< 0.005
Selemium	mg/L	0.01	MAC	<0.001	<0.001	<0.001	<0.001	<0.001	<0.001	<0.001
Silver	mg/L			<0.0001	<0.0001	<0.0001	<0.0001	<0.0001	<0.0001	< 0.0001
Strontium	mg/L			2.33	-	2.33	-	2.40	2.36	-
Fitanium .	mg/L			<0.0001	-	<0.0001	-	<0.0001	<0.0001	-
Jranium	mg/L	0.02	MAC	0.003	0.002	0.002	0.002	0.002	0.003	0.003
Zinc	mg/L	5.0	AO	<0.01	<0.01	<0.01	< 0.01	< 0.01	< 0.01	<0.01

Table 8 - Test Well Geochemistry - Onsite Wells - Metals



DADAMETED		T\	V1	TV	V2	Τ\	N3	0014/01/17
PARAMETER	UNITS	23-Jun-16	07-Dec-21	24-Jun-16	08-Dec-21	23-Jun-16	08-Dec-21	ODWS LIMIT
Volatile Organic Compounds		•	•	•				
1,1,1,2-tetrachloroethane	ug/L	<0.5	-	< 0.5	-	< 0.5	-	-
1,1,1-trichloroethane	ug/L	<0.4	-	< 0.4	-	< 0.4	-	-
1,1,2,2-tetrachloroethane	ug/L	< 0.5	-	< 0.5	-	< 0.5	-	-
1,1,2-trichloroethane	ug/L	< 0.4	-	< 0.4	-	< 0.4	-	-
1,1-dichloroethane	ug/L	<0.4	-	< 0.4	-	< 0.4	-	-
1,1-dichloroethylene	ug/L	< 0.5	-	< 0.5	-	< 0.5	-	14 MAC
1,2-dichlorobenzene	ug/L	< 0.4	-	< 0.4	-	< 0.4	-	200 MAC / 3 AC
1,2-dichloroethane	ug/L	<0.2	-	<0.2	-	<0.2	-	5 IMAC
1,2-dichloropropane	ug/L	<0.5	-	< 0.5	-	< 0.5	-	-
1,3-dichlorobenzene	ug/L	<0.4	-	< 0.4	-	< 0.4	-	-
1,4-dichlorobenzene	ug/L	<0.4	-	< 0.4	-	<0.4	-	5 MAC / 1 AU
Benzene	ug/L	<0.5	< 0.5	< 0.5	< 0.5	< 0.5	< 0.5	5 <sup>MAC</sup>
Bromodichloromethane	ug/L	< 0.3	-	< 0.3	-	< 0.3	-	-
Bromoform	ug/L	<0.4	-	< 0.4	-	< 0.4	-	-
Bromomethane	ug/L	<0.5	-	< 0.5	-	< 0.5	-	-
c-1,2-Dichloroethylene	ug/L	< 0.4	-	< 0.4	-	< 0.4	-	-
c-1,3-Dichloropropylene	ug/L	<0.2	-	<0.2	-	<0.2	-	-
Carbon Tetrachloride	ug/L	<0.2	-	<0.2	-	<0.2	-	5 <sup>MAC</sup>
Chloroform	ug/L	< 0.5	-	< 0.5	-	< 0.5	-	-
Dibromochloromethane	ug/L	< 0.3	-	< 0.3	-	< 0.3	-	-
Dichlorodifluoromethane	ug/L	< 0.5	-	< 0.5	-	< 0.5	-	-
Dichloromethane	ug/L	<4.0	-	<4.0	-	<4.0	-	50 <sup>MAC</sup>
Ethylbenzene	ug/L	<0.5	< 0.5	< 0.5	< 0.5	< 0.5	< 0.5	2.4 AU
m/p-xylene	ug/L	< 0.4	-	< 0.4	-	< 0.4	-	-
Methyl Ethyl Ketone (MEK)	ug/L	<10	-	<10	-	<10	-	
Methyl Isobutyl Ketone (MIBK)	ug/L	<10	-	<10	-	<10	-	
Methyl Tert Butyl Ether (MTBE)	ug/L	<2	-	<2	-	<2	-	
Monochlorobenzene	ug/L	<0.2	-	<0.2	-	<0.2	-	80 MAC / 30 AC
o-xylene	ug/L	<0.4	-	< 0.4	-	<0.4	-	-
Styrene	ug/L	<0.5	-	< 0.5	-	<0.5	-	-
t-1,2-Dichloroethylene	ug/L	<0.4	-	< 0.4	-	<0.4	-	-
t-1,3-Dichloropropylene	ug/L	<0.2	-	<0.2	-	<0.2	-	-
Tetrachloroethylene	ug/L	< 0.3	-	< 0.3	-	<0.3	-	30 <sup>MAC</sup>
Toluene	ug/L	<0.5	<0.5	0.6	<0.5	<0.5	<0.5	24 AU
Trichloroethylene	ug/L	< 0.3	-	< 0.3	-	< 0.3	-	5 <sup>MAC</sup>
Trichlorofluoromethane	ug/L	< 0.5	-	< 0.5	-	< 0.5	-	-
Vinyl Chloride	ug/L	<0.2	-	<0.2	-	< 0.2	-	2 <sup>MAC</sup>
Xylene; total	ug/L	< 0.5	< 0.5	< 0.5	< 0.5	< 0.5	< 0.5	300 AU

Table 9 - Test Well Geochemistry - Onsite Wells - VOCs

# 5.4 Water Quantity Assessment

An analysis of the suitability of the aquifer to supply the proposed development was carried out using the method summarized in Procedure D-5-5 Technical Guideline for Private Wells: Water Supply Assessment (MOE 1996).



## 5.4.1 Peak Demand Water Usage

Procedure D-5-5 indicates that a per-person water requirement of 450 L/day is to be used. The peak demand, which is determined as occurring over a 120 minute period each day, results in a peak demand rate of 3.75 L/min per person.

Procedure D-5-5 suggests the utilization of the number of bedrooms plus one, to determine the minimum number of people per house. It is anticipated that each lot will have one single family home with approximately four bedrooms per home. Using the Procedure D-5-5 methodology, the number of persons per home is determined to be five (5), so the total peak demand rate per home is 18.75 L/min. The pumping rates chosen for each of the pumping tests (114 L/min at each test well location) is well above the average peak demand value, so the current and future wells in the proposed subdivision will be sufficient to handle peak demand loadings.

## 5.4.2 Long Term Safe Yield

A determination of the long term safe yield (i.e. Q20 pumping rate) of each well was calculated using the method described by Maathius & van der Kamp (2006). For comparison purposes safe yield was also calculated using the Fervolden method (Fervolden, 1959) as described in Maathius & van der Kamp, 2006. The inputs and results of the calculation are presented in Table 10 (below).



20 Year Safe Yield			
Transmissivity Calculated Using	TW1	TW2	TW3
Theis	358	205	220
Theis	365	208	222
Theis Jacob	121	205	209
Theis Jacob	545	177	279
Cooper Jacob I	412	153	285
Cooper Jacob I	365	280	159
Theis Recovery	181	118	198
Theis Recovery	278	192	229
Average Transmissivity (m2/d)	328	192	225
Average Test Pumping Rate (L/min)	113.6	113.6	113.6
Average Test Pumping Rate (m³/day)	164	164	164
Available Drawdown (m)	11.12	15.97	11.97
Drawdown at 100 mins (m)	0.41	0.41	0.74
Maximum Test Drawdown (m)	0.57	0.44	0.77
Drawdown at 20 years (extrapolated)	2.1	1.59	1.83
% of available drawdown	18.9%	2.8%	6.4%
Specific Capacity (L/min/m)	199	258	148
Q20 safe well yield (m³/day) <sub>Farvolden</sub>	1744	1468	1288
Q20 safe well yield (m³/day) <sub>Maarthius &amp; van der Kamp</sub>	606	1150	749
Q20 safe well yield (L/min) <sub>Maarthius &amp; van der Kamp</sub>	421	799	520

Farvolden, 1959

Maathius & van der Kamp, 2006

#### Table 10 – 20 Year Safe Yield

The results of the 20 year safe yield analysis indicate that the test wells could be pumped at much higher rates than what is required for normal domestic use. The lowest sustainable yield (Q20 = 421 L/min at TW1) is 3.6 times greater than the test pumping rate, and 22.5 times more than the peak demand rate of 18.75 L/min.



It is anticipated that the homes in the proposed subdivision will require a maximum water requirement of 2,250 L/day for all uses. As such, the installation of 14 more domestic water supply wells on the 6.99 ha subdivision will be sustainable.

#### 5.4.3 Potential Well Interference

Results from the pumping test program show that drawdown was observed at the observation wells during each test. Measured drawdowns and distances from each pumping well are included in Table 5: Summary of Pumping Tests (above).

It is anticipated that a total of 14 individual water supply wells (including the three existing test wells) will be used at the proposed subdivision. The lot sizes vary from approx. 0.40 to 0.57 ha. The well spacing will vary according to lot size and the locations of wells on each lot. There will be no clustering of wells as there will be one well on each lot. Considering the inherent intermittent nature of pumping, potential well interference is anticipated to be negligible.

A potential well interference model was used to reflect a hypothetical stress test scenario for drawdown at the site. The model assumes a series of 28 wells arranged in a concentric circular array. Each well is pumping continuously at a rate of 3,000 L/day, over a period of 20 years.

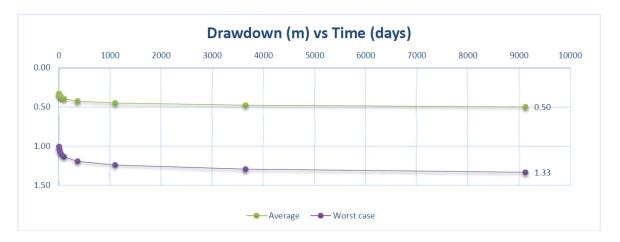


Figure 2 - Maximum Anticipated Drawdown

Analytical model worksheets are presented in Appendix 4. Calculations were based on average and worst case values for Transmissivity and Storativity (as presented in Table 6).

When average values of Transmissivity and Storativity are used the maximum anticipated drawdown based on a total of 28 wells pumping continuously for 20 years at 3,000 L/day, is 0.50 m.

Report: PH4398-1-REP.01



When worst case values of Transmissivity and Storativity are used the maximum anticipated drawdown for 28 wells pumping continuously for 20 years at 3,000 L/day, is 1.33 m.

Available drawdown at the test wells varies from 11.12 to 15.97 m (average = 13.02 m). The worst case maximum drawdown after 20 years of pumping represents a removal of approximately 10% of the available drawdown. The conclusions reached using this model are consistent with the 20 year safe yield values in Table 8: Aquifer Characteristics (above).

Based on this analysis, the proposed use of well water in the subdivision will not result in unacceptable water quantity interference conflicts between onsite and offsite well users.



#### 6.0 DEVELOPMENT CONSIDERATIONS

#### 6.1 Site Development

An adequate water supply aquifer of sufficient quality and quantity is located beneath the subject property and can be intercepted by private wells drilled in accordance with Ontario Regulation 903.

#### 6.2 Future Water Well Construction

Drilled wells completed in the bedrock aquifer should be used for water supply in the proposed development. The wells should be drilled by a suitable experienced, MECP licensed well contractor. All wells must be completed in accordance with O.Reg. 903. Due to the hydrogeologically sensitive nature of the site, a separation distance of 30 m between any proposed well location and the septic bed components, possible stormwater management ponds, and any other sources of contamination is recommended.

Future well design recommendations are based on potential hydrogeological sensitivities, potential connections to the river and the water table depths.

Future wells should be drilled to depths of between 20 m and 25 m. This will ensure that the wells are completed in the same aquifer and will eliminate any potential for cross contamination between aquifers. The casing hole should extend into sound bedrock at least 0.3 m as per O.Reg. 903, and a minimum casing length of 6.7 meters below grade should be installed.

The minimum depth for future wells is 10 m. A minimum well depth is specified in order to ensure new wells that encounter water bearing fractures at shallow depths are drilled deep enough to accommodate long term potentiometric fluctuations in the 'shallow bedrock aquifer zone'.

The measured yields of future wells will probably be in excess of 100 L/min. If any future well at the proposed subdivision is found to have a yield of less than 22 L/min consideration should be given to extending the well a further 10 m in order to providing additional storage.

At each well location the casing should be installed and grouted in place utilizing either a neat cement grout or sodium bentonite grout slurry pumped from the bottom of the annular space to the ground surface in accordance with O.Reg. 903. The creation of the casing hole, the installation of the casing and the grouting of the annular space should be inspected by a qualified Professional Engineer or Professional Geoscientist.



Each well should be developed by surging or pumping until the water is developed to a sand free state at the time of construction in accordance with O.Reg. 903. If the water is observed to be cloudy at the completion of the prescribed well development, extended well development should be performed until all visible turbidity is removed.

Chlorine should be introduced at the completion of well development in sufficient quantity to produce a free chlorine residual of at least 50 mg/L (ppm). The chlorine should be mixed with the standing water in the casing using a procedure that will result in complete mixing of the chlorine over the entire depth of the well.

Each well should be completed with a submersible pump, pitless adaptor and vermin proof well cap. All such mechanical work connected to the well is to be completed by a qualified well contractor possessing a valid Class 4 pump installer's license. After completion of the mechanical work in the well, the well should be disinfected as described above.

The grading around each well casing should be slightly elevated within 3 m in all directions from the casing to direct surface runoff away from the well. Each well casing should project a minimum of 400 mm above the mounded soil.

Due to the hydrogeologically sensitive nature of the site, a separation distance of 30 m between any proposed well location and the septic bed components and any other potential sources of contamination is recommended. New wells should be accessible for future repair and replacement and as such have been located in front and side yards. This has been shown on Paterson drawing PH4398-1 – Lot Development Plan, attached in appendix 5.

There are currently no concerns regarding connectivity between wells and the river. Further groundwater sampling has demonstrated that DOC does not occur at elevated concentrations in the onsite wells, so there is no evidence to suggest connectivity with the river.

#### 6.3 Water Treatment

The water within the bedrock aquifer displays elevated hardness which can be readily and suitably conditioned to reduce this aesthetic parameter. A standard residential grade water softener can be installed to remove the hardness in the raw water. Conventional water softeners will introduce sodium into the water supply, and it may be appropriate to bypass the water softener with a separate tap for drinking water.

The Langelier Saturation Index (LSI) and Ryznar Stability Index (RSI) were calculated for the three test wells (Appendix 4). The results indicate that scale formation should be minimal.



TDS is primarily comprised of the inorganic substances dissolved in water including chloride, sulphates, calcium, magnesium and bicarbonates. The palatability of drinking water with TDS above 500 mg/L may be unacceptable. Reverse osmosis treatment or Distillation Treatment can be used to remove TDS if raw water is considered to be unpalatable by the end user. Point of use systems (at kitchen sink) are recommended due to the relatively high cost of whole house reverse osmosis treatment, if desired by the user.

The elevated DOC noted at TW1 and TW2 (2015 results) is considered to be a laboratory error. Further development of the wells were completed and an additional sample in 2016 provided results below the aesthetic objective of 5 mg/L.

Elevated color analysis results from the pumping test at TW3 are slightly above the treatment limit indicated in MOE Guideline D-5-5. A resample was taken and was found to be below the treatment limits of D-5-5. Color in groundwater is usually associated with the mineral content of the bedrock aquifer material, but could also be associated with an organic source. Health Canada (2015) notes that color is primarily an aesthetic concern and indicates that a suitable aesthetic limit of 15 TCU should be used. Carbon filter treatment may be sufficient to reduce color to an acceptable level. Other effective methods for treating color include coagulation, distillation, and settling. Previous results indicating elevated color at TW2 are considered to be anomalous. Further development of the wells resulted in significant improvements in the color concentration.

#### 6.4 Predictive Impact Assessment for Nitrates

The groundwater within the bedrock aquifer should be protected from sewage system effluent by the available overburden and the massive layer of Oxford Formation dolomite above the shallowest point of groundwater interception.

The general overburden groundwater flow direction will be controlled by the site topography, and will mostly flow to the north and northwest, towards the Appleton Swamp.

#### Procedure D-5-4: Three - Step Assessment Process

MECP procedure D-5-4 stipulates the use of a three-step assessment process which is outlined in the MECP document "D-5-4 Individual On-Site Sewage Systems: Water Quality Impact Risk Assessment". The three-step assessment process looks at Lot Size Considerations, System Isolation Characteristics, and Contaminant Attenuation Considerations.

Step 1 - Lot Size Considerations



As the proposed lot severance will create 14 lots of varying size (0.40 ha to 0.57 ha) with the average lot size of approximately 0.43 ha, which is less than the one hectare, the proposed lot severance does not meet this consideration.

#### Step 2 - System Isolation Characteristics

Where lot sizes are less than one hectare in size, the consultant is responsible for assessing the potential risk to the groundwater. The guideline asks that the consultant demonstrate system isolation using multiple lines of evidence.

As the overburden was determined to be less than 2 m during the subsurface investigations, it was determined that the residential development does not meet the requirements for system isolation.

Due to the general groundwater flow direction of north and northwest, the contaminant attenuation zone for the proposed residential development would extend off-site towards the Appleton Swamp. The effluent would be naturally attenuated within the adjacent properties without negative impacts on the present or potential reasonable use (residential buildings) of the area properties.

#### Step 3 – Contaminant Attenuation Considerations

Cover infiltration factor 0.15

In order to demonstrate that private services would adequately support the proposed residential development, a predictive nitrate impact assessment for the subject site was completed. The values shown in the Predictive Nitrate Impact Assessment attached to this report are summarized below.

_		
	Impervious area %	7.0 %
	Daily sewage flow	1.0 m <sup>3</sup>
	Concentration of nitrate in effluent (Value based on typical effluent concentration)	40 mg/L
	Surplus Water (The surplus water value was estimated based on Environment values with a soil type comprised of clay loam (Urban Lawns) and a	
	Combined infiltration factor based on: <ul> <li>Topography infiltration factor 0.25</li> <li>Soil texture infiltration factor 0.30</li> </ul>	0.70

Report: PH4398-1-REP.01

□ Site area

19.61 ha



The topography infiltration factor of 0.25 is based upon an average of rolling land with average slope of 2.8 to 3.8 m/km for the proposed development and flat land with a average slope of less than 0.6 m/km.

The soil texture infiltration factor was based upon an average of "medium combinations of clay and loam" with a value of 0.2 and "Open Sandy Loam" with a value of 0.4, which is a reasonable generalization based upon the site investigations and available geological mapping.

The "vegetative cover infiltration factor" was calculated as 0.15 based upon an average of the value for cultivated land (0.1) and the value for Woodland (0.2).

The calculation for a standard septic system results in a predicted nitrate concentration of 4.2 mg/L nitrate concentration for the subject site, using a value of 40 mg/L nitrate concentration within the effluent. This value was based upon using a standard septic flow value of 1,000 L/day for the daily sewage flow.

Nitrate concentrations in the onsite wells are recorded to be below 1.4 mg/L. As such, additional loading will be well below the provincially mandated limit of 10 mg/L. It is Paterson's opinion that the proposed development will meet the regulatory requirements for nitrate dilution. The detailed analyses for these sections appears in Appendix 4.

Groundwater within the bedrock aquifer should be protected from sewage system effluent by the available overburden and the massive nature of the upper bedrock units.

The cumulative nitrate impact for this subdivision has been calculated to be 4.2 mg/L. Nitrate concentrations in onsite and offsite wells are typically non-detectible or below 1.2 mg/L, so the additional loading will be well below the provincially mandated limit of 10 mg/L. As such, it is Paterson's opinion that the proposed development will meet the regulatory requirements.

Groundwater samples were collected at three offsite well locations (see table below) in June 2016. Since the direction of groundwater flow in the bedrock aquifer is probably towards the north (based on the relative locations of the Mississippi and Ottawa Rivers) the concentration of nitrates in 139 Apple Street can be considered to be representative of the receiving aquifer (i.e. nitrates = 0 mg/L).



		ODWS	OFF	SITE WELL LOCA	TION
PARAMETER	UNITS	LIMIT	128 Apple	139 Apple	140 Wilson
			24-Jun-16	24-Jun-16	24-Jun-16
General Chemistry Parameters					
DOC	mg/L	5 <sup>AO</sup>	1.7	2	1.9
Nitrite	mg/L	1.0 <sup>MAC</sup>	<0.025	< 0.025	<0.025
Nitrate	mg/L	10 <sup>MAC</sup>	<0.10	<0.10	<0.10
Nitrite + Nitrate (as N)	mg/L	10 <sup>MAC</sup>	0.2	<0.10	2.52
Nutrients					
Ammonia	mg/L	-	0.2	<0.10	2.52
Organic Nitrogen	mg/L	0.15 <sup>OG</sup>	0.23	0.12	0.23
TKN	mg/L	- [	0.23	0.12	0.23

Table 11 - Potable Supply Well Geochemistry - Offsite Wells - Nitrate Species

#### 6.5 Wastewater Treatment and Disposal Options

Onsite sewage disposal needs can be accommodated with a combination of conventional absorption style and conventional filter media style Class 4 sewage systems. Standard class 4 systems consist of a septic tank and in-ground, partially or fully raised leaching beds, as per Part 8 of the Ontario Building Code. Class 4 systems with tertiary treatment are available for use, and often provide a reduced footprint, however, were not used in support of this study.

In order to minimize the impact of sewage systems on the environment the following design principals should be adhered to:

- Surface grades should promote drainage away from sewage systems such that surface water accumulation is prevented.
   Water supply wells should be properly constructed.
- ☐ Sewage systems should be properly constructed.
- ☐ The layout of each lot should maximize the separation between wells and sewage systems to ensure a minimum separation of 15 m for fully-raised sewage systems.

The proposed Lot Development Plan (Drawing No. PH4398-1 Lot Development Plan) in Appendix 5 shows details of the proposed layout at each lot. The purpose of this drawing is



to show that a typical home and private services will fit onto the proposed lot, and can meet all pertinent regulations without causing environmental constraints. The houses shown on Drawing No. PH4398-1 cover a plan area of 300 m<sup>2</sup> (four bedroom single family home). Each home is serviced by a sewage system with the capacity of 3,000 L/day.

In all instances, site specific analysis of the soil morphology in the area of each proposed leaching bed is required during the design stages of the leaching bed in order to determine if sufficient soil exists to facilitate the use of native soil for subgrade preparation. Detailed soil morphology should only be determined by a qualified geotechnical specialist.

It is not the intent of the Lot Development Plan (Drawing No. PH4398-1) to restrict placement of a dwelling on each lot. While the actual configuration and position of the home may change, the relative position of the home, sewage system and well should be maintained. In all cases, the separation criteria for the immediate and neighbouring lots should be followed. Sewage systems must be designed according to Part 8 of the Ontario Building Code (OBC). The OBC sets out minimum design and construction standards for all approved classes of sewage systems.

OBC requirements state that there must be a minimum of 900 mm of suitable soil or leaching bed fill present between the base of the absorption trenches and the high groundwater table, bedrock or soil with a percolation rate greater than 50 min/cm. Although it is not expected that groundwater conditions will affect the design of the systems, there is a potential for shallow bedrock conditions to govern the siting of leaching beds on individual lots.

#### 6.6 Phosphorous Impact Assessment

Individual onsite wastewater treatment systems are not usually a significant source of phosphorus impacts to surface water because the phosphorus rapidly binds to soil particles immediately below the leaching bed. The only concern is at locations where surface water is in close proximity to onsite wastewater treatment systems, and where soils are thin, sandy, and calcareous.

The science regarding phosphorus soil retention is complex and varies with different soil types. As effluent is dispersed to the unsaturated soil beneath the leaching bed, phosphorus is retained due to processes of precipitation and adsorption.

Precipitation occurs when negatively charged phosphate anions react with positively charged cations (e.g. iron, aluminum, and calcium). The amount of precipitation depends on pH, redox potential, and the availability of cations. Calcareous soils tend to be alkaline. Iron and aluminum cations are generally more available in acidic non-calcareous soils. Although



phosphate reacts with calcium in calcareous soils, it is more effectively immobilized by iron and aluminum in non-calcareous soils.

Adsorption occurs when phosphate anions are attracted to and bind to positively charged mineral particle surfaces. Binding by adsorption is not as strong as binding by precipitation and is reversible. Adsorption is also limited by the number of adsorption sites available.

All onsite wastewater treatment systems will be located more than 30 m away from the Mississippi River.

Soils conditions at the site are characterized by variable combinations of silt/sand/gravel. Existing soils are thin with the maximum thickness of approximately 4.6 m based on the available borehole and test pit logs.

The Mississippi River is 200 km long and drains an area of 4,450 km<sup>2</sup>. Canadian Hydro Developers Inc. operates an electrical power generation plant in Appleton, and routinely reports information about water depth and flow to the Mississippi Valley Conservation Authority (MVCA). The average flow measured at Appleton Hydro Dam is approximately 9 m<sup>3</sup>/second. This is equivalent to approximately 778 million L/day.

Ontario Ministry of the Environment, Conservation and Parks (MECP) Procedure D-5-4 indicates that the concentration of phosphate used in assessing the potential impact of sewage effluent should be 15 mg/L, at an effluent flow rate of 1,000 L/day per lot.

The MECP Ontario Provincial Water Quality Objectives (PWQO) indicate that phosphorus in lakes should not exceed 20 ug/L, and that "excessive plant growth in rivers and streams should be eliminated at a total phosphorus concentration below 30 ug/L". The United States Environmental Protection Authority (USEPA) limit is 50 ug/L if streams discharge into lakes or reservoirs. The 'Canadian Water Quality Guidelines for the Protection of Aquatic Life' (CCME, 2004), indicates that most uncontaminated freshwaters contain between 10 and 50 ug/L of total phosphorus.

Although the soils at the site are relatively coarse grained and calcareous (due to the underlying limestone bedrock), there will still be a lot of precipitation and adsorption of phosphorus immediately below each wastewater treatment system bed. Depending on the soil thickness and the relative elevation of the overburden water table, each location will have a variable amount of soil material available for binding of phosphorus beneath the wastewater treatment system, and between the wastewater treatment system and the Mississippi River. Breakout to the river will not occur for many years but can be expected to occur eventually as all of the available soil becomes saturated with phosphorus. Preferential



pathways for groundwater flow (sandy lenses, soil fractures) could also result in the transportation of some phosphorus impacted shallow groundwater to the river.

The following calculation assumes a worst case scenario where ALL of the phosphorus from 14 lots reaches the river on any given day:

14 lots x 1000 litres effluent /day x 15 mg/L phosphorus = 210 g phosphorus/day
Flow rate in the Mississippi River = 778 million litres/day
210 grams phosphorus dissolved into 778 million litres water = 0.00000027 grams/l

The resultant phosphorus concentration is equal to 0.27 micrograms/litre (ug/L). This value is two orders of magnitude less than the interim PWQO limit of 30 ug/L. If all of the phosphorus from the proposed subdivision flowed straight into the Mississippi River, there would be no significant impact. Most of the phosphorus will be retained onsite however due to precipitation and adsorption of phosphorus within the overburden soil unit, so there will be no adverse effects to the river. There are no significant concerns regarding potential phosphorus impacts to the Mississippi River that could be associated with the proposed subdivision.



#### 7.0 CONCLUSIONS

The following statements and conclusions are based on the investigation and analysis contained within this report: ☐ The test wells in the proposed subdivision have demonstrated that the underlying aquifer is capable of providing water that is safe and suitable for human consumption. ☐ The test wells in the proposed subdivision have demonstrated that the underlying aquifer is capable of providing a sufficient quantity of water for normal domestic purposes. ☐ Adverse effects on well water in the proposed subdivision from potential onsite and offsite sources are considered to be minimal/insignificant. Previous contamination issues at the site have been addressed and are fully remediated (Paterson, 2010). No potential offsite sources of contamination were identified. ☐ In Paterson's professional opinion the probable well yields determined on the basis of this investigation are representative of the yields which residents of the proposed subdivision are likely to obtain from their wells in the long term. Groundwater withdrawals in the proposed subdivision and at neighbouring properties should not exceed the long term safe yield of the aquifer, or significantly decrease base flow to sensitive water courses. Long term safe yield calculations indicate that the groundwater use in the area will be well below the long term safe yield of the aquifer. ☐ Potential well interference with neighboring offsite wells is considered to be minimal and based on the aguifer parameters determined by this study, the anticipated water demand from this subdivision should have minimal impact on the safe yield of the main water supply aquifer in the area. ☐ The subject property is suitable for development as a residential subdivision at the proposed density. Impacts to the neighbouring low density residential development area is expected to be negligible.



#### 8.0 RECOMMENDATIONS

#### 8.1 Water Supply

All new wells should be constructed such that the casing hole extends into sound bedrock at least 0.3 m as per O.Reg. 903, with a minimum casing length of 6.7 meters below grade and extend to a minimum depth of at least 10 m below grade.
Existing wells at the site which are not to be utilized for water supply wells, should be decommissioned according to the requirements of O.Reg. 903.
Due to the hydrogeologically sensitive nature of the site, a separation distance of 30 m between any proposed well location and the septic bed components, possible stormwater management ponds, and any other sources of contamination is recommended.
New wells should be accessible for future repair and replacement and as such have been located in front and side yards.
The creation of the casing hole, installation of the casing, and grouting of the annular space, should be inspected by a qualified Professional Engineer or Professional Geoscientist. All well construction must be carried out by a licensed and experienced well technician.
Wells should be developed to a sand free state in order to ensure that the residual turbidity created by the well drilling activities is completely purged from the well. Additional well development, prior to placing the well into use, is strongly recommended in order to provide adequate development of the formation and remove extraneous rock debris from the aquifer pathways. It is likely that future wells at this site will require additional well development. The additional well development should take place during well construction, or alternatively, take place during the mandatory pumping test set forth by O.Reg. 903.
All future water wells be completed such that the top of well casing is a minimum of 400 mm above the finished grade within a 3 m radius of the wellhead. The grade should slope away from the wellhead in all directions for a distance of at least 3 m.
Any remaining monitoring wells at the site should be abandoned in accordance with O.Reg. 903 requirements.
Individual future well owners should carry out semi-annual verification of potability of the raw water supply, specifically bacteriological analyses (E.coli, and total



coliforms). The well owner should ensure that the wellhead and surrounding area are maintained in accordance with the requirements of O.Reg. 903. Future well owners should refer to the MOECC Water Supply Wells Requirements and Best Management Practices, (Revised April 2015) website at:

https://dr6j45jk9xcmk.cloudfront.net/documents/4410/a-wwbmp-title-master-table-of-contents-chapter-1.pdf

	A warning clause addressed to people on low sodium diets should be registered on
	title regarding the elevated concentration of sodium (> 20 mg/L) identified at TW1
	and potentially at other future wells at the site. The warning should also address the
	potential use of water softeners to reduce hardness, which was elevated at all of the
	test wells.
_	
Ц	The raw water found in the water supply aquifer system is considered to be hard.
	Residential grade water softeners are recommended where water hardness is
	deemed unsuitable to the future homeowner.
	Additional treatment to address TDS and color may be required at each location
Ц	Additional treatment to address TDS and color may be required at each location
	depending on the specific findings of analytical testing. Additional treatments
	methods may include reverse osmosis, coagulation/flocculation processes,

#### 8.2 Wastewater Treatment

 In the proposed areas for septic systems, the water table and bedrock surface may be less than 0.9 m below the ground surface and therefore imported material may be required.

biological filtration, and/or granulated activated charcoal filtration.

- A site specific investigation should be carried out for the detailed sewage system design at each lot, as part of the building permit application process.
- The septic systems should be constructed with all appropriate setbacks as per Ontario Building Code requirements.
- Some native material is relatively permeable for septic systems; the native soils should be assessed at the proposed septic location and imported fill be used, if necessary.
- Proposed well, septic, and building locations are noted on Drawing No. PH4398-1
   Lot Development Plan (Appendix 5).



 Future owners of individual onsite wastewater treatment systems should familiarize themselves with basic safety and maintenance information which is available at: <a href="http://www.omafra.gov.on.ca/english/environment/facts/sep\_smart.htm">http://www.omafra.gov.on.ca/english/environment/facts/sep\_smart.htm</a>

In summary, it is Paterson's professional opinion that this site is suitable for development as a residential subdivision at the proposed lot density. The hydrogeological recommendations contained within this report, if followed, should ensure that the development takes place in an effective manner, with a minimal impact on the natural environment.

We trust that this information satisfies your immediate requirements.

Best Regards,

Paterson Group Inc.

Erik Ardley, BSc. Geology.

Aug 23, 2022

M. S. KILLAM
100221103

Michael S. Killam, P.Eng.



#### 9.0 STATEMENT OF LIMITATIONS

This Hydrogeology and Terrain Analysis report has been prepared in general accordance with the agreed scope-of-work and the requirements of MECP Guideline D-5: Planning for Sewage and Water Services (August 1996), Procedure D-5-4: Technical Guideline for Individual Onsite Sewage Systems: Water Quality Impact Risk Assessment (August 1996), and Procedure D-5-5: Technical Guideline for Private Wells: Water Supply Assessment (August 1996).

The conclusions presented herein are based on information gathered from a limited historical review along with limited field inspection and testing programs. The findings of this investigation are based on a review of readily available geological, historical, and regulatory information and a cursory review made at the time of the field assessment. The historical research relies on information supplied by provincial agencies and was limited within the scope-of-work, time, and budget of the project herein.

The client should be aware that any information pertaining to soils and all test hole logs are furnished as a matter of general information only and test hole descriptions or logs are not to be interpreted as descriptive of conditions at locations other than those described by the test holes themselves.

This report was prepared for the sole use of Southwell Homes LTD. Permission from the above noted party and our firm will be required to release this report to any other party.



#### 10.0 REFERENCES

Cooper, H.H. and C.E. Jacob, 1946. A generalized graphical method for evaluating formation constants and summarizing well field history, Am. Geophys. Union Trans., vol. 27, pp. 526-534.

Environment Canada, 2015. Canadian Climate Normals and Averages website: <a href="http://climate.weather.gc.ca/climate\_normals/results\_1981\_2010\_e.html?stnID=4337&lang=e&StationName=ottawa&SearchType=Contains&stnNameSubmit=go&dCode=1">http://climate.weather.gc.ca/climate\_normals/results\_1981\_2010\_e.html?stnID=4337&lang=e&StationName=ottawa&SearchType=Contains&stnNameSubmit=go&dCode=1</a>

Farvolden, 1959. Groundwater supply in Alberta. Alberta Research Council, unpublished report, 12 pp (cited in Maathius & van der Kamp, 2006.

Health Canada, 2015. Environmental and Workplace Health. Colour in drinking water website: <a href="http://www.hc-sc.gc.ca/ewh-semt/pubs/water-eau/colour-couleur/index-eng.php">http://www.hc-sc.gc.ca/ewh-semt/pubs/water-eau/colour-couleur/index-eng.php</a>

Jacob, 1944. Notes on Determining Permeability by Pumping Test Under Water Table Condition. U.S. Geological Survey (Open file report).

Maathuis and van der Kamp, 2006. The Q20 Concept: Sustainable Well Yield and Sustainable Aquifer Yield. Saskatchewan Research Council Publication No. 10417-4E06. July 2006.

Ontario Geological Survey (OGS) Earth, 2015. Ontario Ministry of Northern Development, Mines and Forestry, - Ontario Geological Survey, OGS Earth website: (http://www.mndm.gov.on.ca/en/mines-and-minerals/applications/ogsearth).

Ontario Ministry of Environment and Climate Change (MOECC), 2015. Water Supply Wells Requirements and Best Management Practices, (Revised April 2015) website at: <a href="https://dr6j45jk9xcmk.cloudfront.net/documents/4410/a-wwbmp-title-master-table-of-contents-chapter-1.pdf">https://dr6j45jk9xcmk.cloudfront.net/documents/4410/a-wwbmp-title-master-table-of-contents-chapter-1.pdf</a>

Ontario Ministry of Environment (MOE), 2003. Ontario Drinking Water Standards, Objectives and Guidelines (ODWS) (June 2003).

Ontario Ministry of Environment and Energy (MOEE), 1995. Hydrogeological Technical Information Requirements for Land Development Applications (April, 1995).

Ontario Ministry of Environment and Energy (MOEE), 1996. Guideline D-5: Planning for Sewage and Water Services (August 1996).



Ontario Ministry of Environment and Energy (MOEE), 1996. Procedure D-5-4: Technical Guideline for Individual On-site Sewage Systems: Water Quality Impact Risk Assessment (August 1996).

Ontario Ministry of Environment and Energy (MOEE), 1996. Procedure D-5-5: Technical Guideline for Private Wells: Water Supply Assessment (August 1996).

Ontario Water Resources Act, 1990. Revised Statute of Ontario (R.S.O.), Ontario Regulation 903 (O.Reg. 903), 1990, Wells.

Paterson Group Inc, 2009. Phase II Environmental Site Assessment, Former Appletex Mill, 116-122 Old Mill Lane, Appleton, Ontario. June, 2009.

Paterson Group Inc., 2010. Phase I – Environmental Site Assessment and Remediation Program. November 2010.

Theis, C.V., 1935, The relation between the lowering of the piezometric surface and the rate and duration of discharge of a well using groundwater storage, Trans. Amer. Geophys. Union, Vol. 16, pp. 519-524.

Theis, C.V., 1935. The relation between the lowering of the piezometric surface and the rate and duration of discharge of a well using groundwater storage, Trans. Amer. Geophys. Union Trans., vol. 16, pp. 519-524.

Water and Earth Science Associates Ltd. 1994. Environmental Investigations at the Former Appletex Site, Appleton, Ontario. January, 1994.



### **Appendix 1**

- Soil Profile and Test Data Sheets
- Symbols and Terms
- Grain Size Distribution Curves

### patersongroup

Consulting Engineers

154 Colonnade Road South, Ottawa, Ontario K2E 7J5

#### **SOIL PROFILE AND TEST DATA**

Phase II-Environmental Site Assessment Former Appletex Mill Appleton, Ontario

Ground surface elevations provided by G. A. Smith Surveying Ltd. **DATUM** FILE NO. PE1114 **REMARKS** HOLE NO. TP 1 **BORINGS BY** Backhoe **DATE** August 26, 2008 **SAMPLE Photo Ionization Detector** Monitoring Well Construction STRATA PLOT **DEPTH** ELEV. **SOIL DESCRIPTION** Volatile Organic Rdg. (ppm) (m) (m) RECOVERY N VALUE or RQD NUMBER TYPE **Lower Explosive Limit %** 80 **GROUND SURFACE** 0+124.9025mm Topsoil over brown SILTY **SAND** with some clay and gravel <u>0</u>.48 G 1 End of Test Pit TP terminated on bedrock surface @ 0.48m depth 200 300 500 RKI Eagle Rdg. (ppm) ▲ Full Gas Resp. △ Methane Elim.

**SOIL PROFILE AND TEST DATA** 

**Phase II-Environmental Site Assessment Former Appletex Mill** Appleton, Ontario

154 Colonnade Road South, Ottawa, Ontario K2E 7J5 Ground surface elevations provided by G. A. Smith Surveying Ltd. FILE NO. **DATUM** PE1114 **REMARKS** HOLE NO. TD 2

ORINGS BY Backhoe					ATE .	August 26			TP 2		
SOIL DESCRIPTION	PLOT		SAN	IPLE		DEPTH	ELEV.		onization De		Well
COL BECOMM THOM	STRATA P	TYPE	NUMBER	% RECOVERY	N VALUE or RQD	(m)	(m)		er Explosive		Monitoring Well
ROUND SURFACE	ิ้ง	_	<b>\(\bar{\bar{\bar{\bar{\bar{\bar{\bar{</b>	R.	zö			20	40 60	80	Ž
<b>OPSOIL</b> <u>0.10</u>						0	127.28				
		<u> </u>									
ILL: Brown silty sand with cinder	$\bowtie$										
ocks		↓ _									
<u>0.5</u> 3	3	G	1					Δ : :   : :			
rown <b>SILTY SAND</b>											
<u> 0.8</u> 1		G	2					<u> </u>			
nd of Test Pit											
P terminated on bedrock surface @											
81m depth											
								100 RKI I	200 300 Eagle Rdg. (p	400 50 pm)	JÜ
									as Resp. △ Me		

**SOIL PROFILE AND TEST DATA** 

Phase II-Environmental Site Assessment Former Appletex Mill

154 Colonnade Road South, Ottawa, Ontario K2E 7J5

Appleton, Ontario

Ground surface elevations provided by G. A. Smith Surveying Ltd. FILE NO. **DATUM** PE1114 **REMARKS** HOLE NO. TD 2

BORINGS BY Backhoe				C	DATE	August 26	TP 3				
SOIL DESCRIPTION	PLOT	SAMPLE				DEPTH	ELEV.	Photo Ionization Detector  Volatile Organic Rdg. (ppm)			
	STRATA P	TYPE	NUMBER	% RECOVERY	N VALUE or RQD	(m)	(m)	O Lowe	er Explosive	e Limit %	Monitoring Well Construction
GROUND SURFACE				24		0-	-127.94	20	40 60	80	
<b>FILL:</b> Dark brown silty clay with gravel and brick pieces											
						1-	-126.94				-
		-									
		G	1					Δ			
1. <u>6</u> 2											
Grey-brown SILTY CLAY with sand						2-	- 125.94				-
2.24		G	2					Δ			
2.34 End of Test Pit		_									-
TP terminated on bedrock surface @ 2.34m depth											
(GWL @ 1.6m depth)											
									200 300 Eagle Rdg.	(ppm)	⊣ <b>500</b>
									as Resp. △ M		

**SOIL PROFILE AND TEST DATA** 

Phase II-Environmental Site Assessment **Former Appletex Mill** Appleton, Ontario

154 Colonnade Road South, Ottawa, Ontario K2E 7J5

Ground surface elevations provided by G. A. Smith Surveying Ltd.

FILE NO.

PE1114

**REMARKS** 

**DATUM** 

BORINGS BY Backhoe				D	ATE A	August 26	, 2008		HOLE NO. TP 4
SOIL DESCRIPTION	SAMPL				DEPTH				onization Detector tile Organic Rdg. (ppm)
	STRATA	TYPE	NUMBER	% RECOVERY	N VALUE or RQD	(,	(m)	O Lowe	er Explosive Limit %
GROUND SURFACE	on a		<b>Z</b>	푒	z °	0-	-128.92	20	40 60 80 ≥
FILL: Brown sand and gravel with rubble		– G	1			U	120.32	Δ	
0.97		- - G	2			1-	-127.92	<u> </u>	
GLACIAL TILL: Brown silty sand with clay, gravel and cobbles		_				2-	-126.92		
2.67 End of Test Pit TP terminated on bedrock surface @ 2.67m depth		-							
									200 300 400 500 Eagle Rdg. (ppm) as Resp. △ Methane Elim.

**SOIL PROFILE AND TEST DATA** 

Phase II-Environmental Site Assessment Former Appletex Mill

154 Colonnade Road South, Ottawa, Ontario K2E 7J5

Appleton, Ontario

DATUM	Ground surface elevations p	FILE NO.	PE1114				
REMARKS					HOLE NO.		
BORINGS BY	Backhoe	DATE	August 26	, 2005		TP 5	

ORINGS BY Backhoe				TP 5							
SOIL DESCRIPTION	PLOT	SAMPLE						Photo Ionization Detector  Volatile Organic Rdg. (ppm)			
	STRATA I	TYPE	NUMBER	% RECOVERY	N VALUE or RQD	(m)	(m)		r Explosive		Monitoring Well
ROUND SURFACE	0,			R	z <sup>o</sup>	0-	128.72	20	40 60	80	
						0	120.72				
<b>LL:</b> Brown silty sand with gravel d clay		– G	1								
1.30		_				1-	-127.72				
LACIAL TILL: Brown silty clay with and and gravel		– G –	2					Δ			
<u>1.83</u> nd of Test Pit	1^^^^	-									
P terminated on bedrock surface @ 83m depth											
									<b>200 300</b> Eagle Rdg. (µ as Resp. △ Me	ppm)	00

### patersongroup

Consulting Engineers

154 Colonnade Road South, Ottawa, Ontario K2E 7J5

SOIL PROFILE AND TEST DATA

**Phase II-Environmental Site Assessment** Former Appletex Mill Appleton, Ontario

Ground surface elevations provided by G. A. Smith Surveying Ltd. **DATUM** FILE NO. PE1114 **REMARKS** HOLE NO. TP 6 **BORINGS BY** Backhoe **DATE** August 26, 2008 **SAMPLE Photo Ionization Detector** Monitoring Well Construction STRATA PLOT **DEPTH** ELEV. **SOIL DESCRIPTION** Volatile Organic Rdg. (ppm) (m) (m) RECOVERY N VALUE or RQD NUMBER TYPE**Lower Explosive Limit %** 80 **GROUND SURFACE** +127.70 FILL: Dark brown silty sand with topsoil G 1 0.53 Brown SILTY SAND, some clay G 2 1 + 126.70GLACIAL TILL: Grey-brown silty G 3 clay with sand, gravel and cobbles End of Test Pit TP terminated on bedrock surface @ 1.20m depth 200 300 500 RKI Eagle Rdg. (ppm) ▲ Full Gas Resp. △ Methane Elim.

### patersongroup

Consulting Engineers

**SOIL PROFILE AND TEST DATA** 

**Phase II-Environmental Site Assessment** 

154 Colonnade Road South, Ottawa, Ontario K2E 7J5

Former Appletex Mill Appleton, Ontario

Ground surface elevations provided by G. A. Smith Surveying Ltd. **DATUM** 

FILE NO. PE1114

**REMARKS** 

HOLE NO.

TP 7 **BORINGS BY** Backhoe **DATE** August 26, 2008 **SAMPLE Photo Ionization Detector** Monitoring Well Construction STRATA PLOT **DEPTH** ELEV. **SOIL DESCRIPTION** Volatile Organic Rdg. (ppm) (m) (m) RECOVERY N VALUE or RQD NUMBER TYPE**Lower Explosive Limit %** 80 60 **GROUND SURFACE** 128.63 FILL: Brown silty sand with gravel G 1 FILL: Dark brown silty sand with clay and concrete pieces G 2 FILL: Brown silty sand with gravel 1 + 127.63G 3 À G 4 GLACIAL TILL: Light brown silty sand with clay, gravel and cobbles 2+126.63 2.34 End of Test Pit TP terminated on bedrock surface @ 2.34m depth 200 300 500 RKI Eagle Rdg. (ppm) ▲ Full Gas Resp. △ Methane Elim.

154 Colonnade Road South, Ottawa, Ontario K2E 7J5

**SOIL PROFILE AND TEST DATA** 

Phase II-Environmental Site Assessment **Former Appletex Mill** Appleton, Ontario

<b>DATUM</b> Ground surface elevations p	rovide	ed by	G. A. S	Smith 9	Survey	ing Ltd.			FILE NO.	PE1114	ļ
REMARKS BORINGS BY Backhoe				_		August OC	2000		HOLE NO.	TP8	
BORINGS BY Backhoe			SAM	ا IPLE	AIE /	August 26	, 2006	Photo le	onization D		<u></u>
SOIL DESCRIPTION	PLOT				ш .	DEPTH (m)	ELEV. (m)		tile Organic Rd		Monitoring Well Construction
	STRATA	IYPE	TYPE	% RECOVERY	VALUE r RQD	1		○ Lowe	r Explosive	Limit %	Sonstr
GROUND SURFACE	, v	•	ž	RE	N O K	0-	-128.92	20	40 60	80	Ĭ
FILL: Brown silty sand with clay, cobbles, steel and topsoil		_ G _ G	2				-127.92	Δ			
									200 300 Eagle Rdg. (i as Resp. △ Me	ppm)	00

154 Colonnade Road South, Ottawa, Ontario K2E 7J5

**SOIL PROFILE AND TEST DATA** 

Phase II-Environmental Site Assessment Former Appletex Mill Appleton, Ontario

Ground surface elevations provided by G. A. Smith Surveying Ltd.  FILE NO.  PE1114													
REMARKS			_			0000		HOLE NO.	TP 9				
BORINGS BY Backhoe				ATE /	August 26	, 2008							
SOIL DESCRIPTION		SAM		H O	DEPTH (m)	ELEV. (m)		onization De		Monitoring Well Construction			
STRATA	TYPE	NUMBER	% RECOVERY	N VALUE or RQD			O Lower Explosive Limit % 20 40 60 80						
GROUND SURFACE			щ		0-	128.84	20	40 60	- OU				
FILL: Sand and gravel with concrete and steel pieces													
	G	1				107.04	<u>.</u>						
					1-	-127.84							
End of Test Pit													
TP terminated on bedrock surface @ 1.47m depth							100 BKI F	200 300 agle Rdg. (p	400 50	00			

### patersongroup

Consulting Engineers

154 Colonnade Road South, Ottawa, Ontario K2E 7J5

SOIL PROFILE AND TEST DATA

**Phase II-Environmental Site Assessment** Former Appletex Mill Appleton, Ontario

Ground surface elevations provided by G. A. Smith Surveying Ltd. **DATUM** FILE NO. PE1114 **REMARKS** HOLE NO. **TP10 BORINGS BY** Backhoe **DATE** August 26, 2008 **SAMPLE Photo Ionization Detector** Monitoring Well Construction STRATA PLOT DEPTH ELEV. **SOIL DESCRIPTION** Volatile Organic Rdg. (ppm) (m) (m) RECOVERY N VALUE or RQD NUMBER TYPELower Explosive Limit % 80 **GROUND SURFACE** 0 + 127.73**TOPSOIL** 1 Δ Brown SILTY SAND, trace clay 2 <u>0.48</u> G GLACIAL TILL: Grey-brown silty clay with sand, gravel and cobbles 3 G Δ 0.99 End of Test Pit TP terminated on bedrock surface @ 0.99m depth 200 300 500 RKI Eagle Rdg. (ppm) ▲ Full Gas Resp. △ Methane Elim.

**SOIL PROFILE AND TEST DATA** 

Phase II-Environmental Site Assessment Former Appletex Mill Appleton, Ontario

154 Colonnade Road South, Ottawa, Ontario K2E 7J5

Ground surface elevations provided by G. A. Smith Surveying Ltd.

**REMARKS** 

**DATUM** 

FILE NO.

PE1114

	BORINGS BY Backhoe				0	ATE .	August 26	, 2008				HC	)LE N	10.	T	<b>P1</b> 1		
FILL: Silty sand with gravel, concrete, metal and slag pieces  G 1  G 2  1-127.34  Brown SILTY CLAY with sand		PLOT			IPLE	1	DEPTH	ELEV.	1									Well Well
FILL: Silty sand with gravel, concrete, metal and slag pieces  G 1  G 2  1-127.34  Brown SILTY CLAY with sand		STRATA	TYPE	NUMBER	* ECOVER	VALUE or RQD	, ,	` '	0		ver						, D	Monitoring Well
FILL: Silty sand with gravel, concrete, metal and slag pieces  G 1  G 2  T 1 27.34  Brown SILTY CLAY with sand	GROUND SURFACE				24	2	0-	-128.34		20		40	· · · · ·	60		80 +		_
Brown <b>SILTY CLAY</b> with sand			_ G _	1					Δ.									
Brown SILTY CLAY with sand	0.60		_ G _	2			1-	- 127.34	Δ									
End of Test Pit	Brown <b>SILTY CLAY</b> with sand							.27.01										
End of Test Pit																		
	<u>1.83</u> End of Test Pit		-															
100 200 300 400 500										100		200		3000	2	100	50	00

**SOIL PROFILE AND TEST DATA** 

Phase II-Environmental Site Assessment

154 Colonnade Road South, Ottawa, Ontario K2E 7J5

**Former Appletex Mill** Appleton, Ontario

Ground surface elevations provided by G. A. Smith Surveying Ltd. FILE NO. **DATUM PE1114 REMARKS** HOLE NO.

BORINGS BY Backhoe					ATE .	August 26	, 2008		TP12			
SOIL DESCRIPTION	PLOT		SAN	IPLE	1	DEPTH	ELEV.	Photo Ionization Detector  Volatile Organic Rdg. (ppm)				
	STRATA E	TYPE	NUMBER	% RECOVERY	N VALUE or RQD	(m)	(m)		r Explosive Limit %			
GROUND SURFACE	ν ν		Z	H	z o			20	40 60 80	2		
ILL: Brown sand with gravel	0.45					0	128.16					
OPSOIL	0.15	1_										
	0.33	G	2					Δ .				
rown SILTY CLAY with sand		- G	1					ΔΔ		-		
	0.53	_ G	3									
	\^^^^	}										
	[^^^^	}_										
LACIAL TILL: Light brown silty and with clay, gravel and cobbles	\^,^,^,	G	4					Δ				
and with day, graver and copples	1,2,2,2,2					1-	127.16			-		
	\^^^^											
	1.07	}										
 nd of Test Pit	1.37 \\ \chi_\chi_\chi_\chi_\chi_\chi_\chi_\chi_	<u> </u>								1		
e terminated on bedrock surface (	a											
37m depth	<u>u</u>											
									200 300 400 5 Eagle Rdg. (ppm) is Resp. △ Methane Elim.	500		

**SOIL PROFILE AND TEST DATA** 

Phase II-Environmental Site Assessment

154 Colonnade Road South, Ottawa, Ontario K2E 7J5

**Former Appletex Mill** Appleton, Ontario

Ground surface elevations provided by G. A. Smith Surveying Ltd. **DATUM** 

FILE NO. PE1114

TD12

**REMARKS** 

HOLE NO.

BORINGS BY Backhoe				D	ATE .	August 26	, 2008		TP13	
SOIL DESCRIPTION	PLOT		SAN	IPLE	ı	DEPTH	ELEV.		onization Detector ile Organic Rdg. (ppm)	Well
SOIL DESCRIPTION	STRATA P	TYPE	NUMBER	% RECOVERY	N VALUE or RQD	(m)	(m)		Explosive Limit %	Monitoring Well
GROUND SURFACE	Ŋ	_	Z	RE	zo	0	-128.85	20	40 60 80	Ž
FILL: Sand and gravel with topsoil		– G –	1				120.03	A		
1.12		– G –	2			1-	-127.85	Δ		
1.73		_				2-	-126.85			
GLACIAL TILL: Light brown silty sand with clay, gravel and cobbles		_ G 	3			3-	-125.85	Δ		
End of Test Pit TP terminated on bedrock surface @ 3.05m depth										
									200 300 400 ! agle Rdg. (ppm) s Resp. △ Methane Elim.	500

154 Colonnade Road South, Ottawa, Ontario K2E 7J5

**SOIL PROFILE AND TEST DATA** 

Phase II-Environmental Site Assessment Former Appletex Mill Appleton, Ontario

Ground surface elevations provided by G. A. Smith Surveying Ltd. FILE NO. **DATUM** PE1114 **REMARKS** HOLE NO.

BORINGS BY Backhoe					ATE .	August 26	, 2008		HOLE NO.	TP14	
SOIL DESCRIPTION	PLOT		SAN	IPLE		DEPTH (m)	ELEV.				g Well
	STRATA	TYPE	NUMBER	% RECOVERY	N VALUE or RQD	(111)	(111)	O Lowe	er Explosiv	e Limit %	Monitoring Well
GROUND SURFACE				2	z °	DEPTH (m)   ELEV. (m)   Photo Ionization Detector   Volatile Organic Rdg. (ppm)					
<b>FILL:</b> Brown silty sand with clay, concrete and steel		_ _ G _	1			v	120.02	Δ			· · · · · · · · · · · · · · · · · · ·
						1-	-127.82				
GLACIAL TILL: Light brown silty sand with clay, gravel and cobbles  End of Test Pit	1. ^ . ^ . ^	G -	2					Δ			<u>;</u>
TP terminated on bedrock surface @ 1.42m depth											
								RKII	Eagle Rdg.	(ppm)	00 00

**SOIL PROFILE AND TEST DATA** 

154 Colonnade Road South, Ottawa, Ontario K2E 7J5

Phase II-Environmental Site Assessment Former Appletex Mill Appleton, Ontario

<b>DATUM</b> Ground surface elevations p	rovide	ed by (	G. A. S	Smith 9	Survey	ing Ltd.			FILE NO.	PE1114	ļ
REMARKS									HOLE NO.	TP15	
BORINGS BY Backhoe				D	ATE /	August 26	5, 2008 			11 15	
SOIL DESCRIPTION	A PLOT		SAM		Ħ Q.	DEPTH (m)	ELEV. (m)		onization De		Monitoring Well Construction
	STRATA	TYPE	NUMBER	* RECOVERY	N VALUE or RQD				r Explosive		Monito
GROUND SURFACE	XXX			щ		0-	128.04	20	40 60	80	
<b>FILL:</b> Mixture of topsoil, sand, silty clay, gravel and wood 0.51		_ G	1					Δ			
End of Test Pit	$\sim$	_									
TP terminated on bedrock surface @ 0.51m depth								100	200 300	400 50	00
								RKI E	agle Rdg. (p s Resp. △ Me	opm)	

**SOIL PROFILE AND TEST DATA** 

**Phase II-Environmental Site Assessment** 

154 Colonnade Road South, Ottawa, Ontario K2E 7J5

Former Appletex Mill Appleton, Ontario

<b>DATUM</b> Ground surface elevations p	rovide	ed by (	G. A. S	Smith 9	Surve	ying Ltd.				FII	LE NO.	Р	E1114	4
REMARKS  BORINGS BY Backhoe				п	ΔTF	August 26	2008			Н	OLE NO	). <b>T</b>	P16	
SOIL DESCRIPTION	PLOT		SAM	IPLE		DEPTH (m)	ELEV.	PI				n <b>Dete</b> Rdg. (p		g Well ction
	STRATA	TYPE	NUMBER	% RECOVERY	N VALUE or RQD	(111)	(111)	0	Lowe	er E	xplos	ive Li	mit %	Monitoring Well Construction
GROUND SURFACE	ິດ		Z	RE	z °		-127.95		20	40	) (	60	80	∫≥ັ
FILL: Sand and gravel with clay, wood and slag		_ _ G _ G	1 2				127.93	Δ						
0.91 End of Test Pit	XXX	_									: : :			
TP terminated on bedrock surface @ 0.91m depth											le Rd	g. (pp		600

**SOIL PROFILE AND TEST DATA** 

Phase II-Environmental Site Assessment Former Appletex Mill

154 Colonnade Road South, Ottawa, Ontario K2E 7J5

Appleton, Ontario

Ground surface elevations provided by G. A. Smith Surveying Ltd. FILE NO. **DATUM** PE1114 **REMARKS** HOLE NO.

ORINGS BY Backhoe				D	ATE	August 26	, 2008		HOLE NO.	TP17	
SOIL DESCRIPTION	PLOT		SAM	IPLE	Ι	DEPTH	ELEV.		<b>nization D</b> e Organic Rd		Well
	STRATA E	TYPE	NUMBER	% RECOVERY	N VALUE or RQD	(m)	(m)		Explosive		Monitoring Well
ROUND SURFACE	ω		z	E.S.	zö	0-	-127.85	20	40 60	80	J≥
FILL: Sand, gravel, wood and slag		– G	1				- 127.03	Δ			,
0.66		_									
and of Test Pit											
P terminated on bedrock surface @ .66m depth											
								100	200 300	400 5	00
								RKI Ea	a <b>gle Rdg. (</b> Resp. △ M	ppm)	<b></b>

154 Colonnade Road South, Ottawa, Ontario K2E 7J5

**SOIL PROFILE AND TEST DATA** 

Phase II-Environmental Site Assessment Former Appletex Mill Appleton, Ontario

Ground surface elevations	orovide	ed by	G. A. S	Smith S	Survey	ying Ltd.			FILE NO.	PE1114	ļ.
REMARKS									HOLE NO.	TP18	
BORINGS BY Backhoe				D	ATE .	August 26	, 2008			11 10	
SOIL DESCRIPTION	PLOT			IPLE と	<b>6</b>	DEPTH (m)	ELEV. (m)	1	onization De		Monitoring Well Construction
	STRATA	TYPE	NUMBER	% RECOVERY	N VALUE or RQD				r Explosive		Monitori Constr
GROUND SURFACE				<b>K</b>		0	125.97	20	40 60	80	_
FILL: Silty sand with clay, topsoil, wood and slag		_ _ G	1					<b>Δ</b>			
End of Test Pit	,,,,,,,,,,,,,,,,,,,,,,,,,,,,,,,,,,,,,,	=									
TP terminated on bedrock surface @ 0.63m depth											
									200 300 Eagle Rdg. (µ	opm)	00

154 Colonnade Road South, Ottawa, Ontario K2E 7J5

**SOIL PROFILE AND TEST DATA** 

Phase II-Environmental Site Assessment **Former Appletex Mill** Appleton, Ontario

Ground surface elevations provided by G. A. Smith Surveying Ltd. **DATUM** FILE NO. PE1114 **REMARKS** HOLENO

BORINGS BY Backhoe				D	ATE A	August 26	, 2008			HOLE	NO.	Γ <b>P</b> 19	)
SOIL DESCRIPTION	PLOT		SAM	IPLE		DEPTH (m)	ELEV. (m)				on Dete		g Well
	STRATA	TYPE	NUMBER	* RECOVERY	N VALUE or RQD	(,	(,	0 L	ower	Explo	sive L	imit %	Monitoring Well
GROUND SURFACE	01			22	Z	0-	_	:	20	40	60	80	
OPSOIL 0.03 and of Test Pit		L.											
P terminated on bedrock surface @ .03m depth													
								F	RKI Ea		300 dg. (pp △ Metha		<b>500</b>

SOIL PROFILE AND TEST DATA

**Phase II-Environmental Site Assessment** 

154 Colonnade Road South, Ottawa, Ontario K2E 7J5

Former Appletex Mill Appleton, Ontario

Ground surface elevations provided by G. A. Smith Surveying Ltd. **DATUM** 

FILE NO. **PE1114** 

**REMARKS** 

HOLE NO.

TP20 **BORINGS BY** Backhoe **DATE** August 26, 2008 **SAMPLE Photo Ionization Detector** Monitoring Well Construction STRATA PLOT **DEPTH** ELEV. **SOIL DESCRIPTION** Volatile Organic Rdg. (ppm) (m) (m) RECOVERY N VALUE or RQD NUMBER TYPE **Lower Explosive Limit %** 80 20 60 **GROUND SURFACE** 0 **FILL:** Brown silty sand with clay. rubber, steel, plastic and fabric G 1 À End of Test Pit TP terminated on bedrock surface @ 0.25m depth 200 300 500 RKI Eagle Rdg. (ppm) ▲ Full Gas Resp. △ Methane Elim.

**SOIL PROFILE AND TEST DATA** 

Phase II-Environmental Site Assessment **Former Appletex Mill** Appleton, Ontario

154 Colonnade Road South, Ottawa, Ontario K2E 7J5

Ground surface elevations provided by G. A. Smith Surveying Ltd.

**REMARKS** 

**DATUM** 

FILE NO. PE1114

HOLE NO.

BORINGS BY Backhoe				D	ATE .	August 26	, 2008	1	HOLE	TP21	1
SOIL DESCRIPTION	PLOT		SAN	IPLE	ı	DEPTH	ELEV.	1		on Detector ic Rdg. (ppm)	Well
GROUND SURFACE	STRATA E	TYPE	NUMBER	% RECOVERY	N VALUE or RQD	(m)	(m)			sive Limit %	Monitoring Well
FILL: Brown silty sand with clay and		G	1			0-	128.19	Δ			
T <b>OPSOIL</b>		_ _ G	2					Δ			
GLACIAL TILL: Brown silty clay with cand, gravel and cobbles		_ _ G	3			1-	127.19	Δ			
1.12 End of Test Pit	^^^^					'	127.13				
TP terminated on bedrock surface @ 1.12m depth									Eagle Ro	300 400 5 dg. (ppm) △ Methane Elim.	5000

# patersongroup

Consulting Engineers

#### **SOIL PROFILE AND TEST DATA**

Phase II-Environmental Site Assessment Former Appletex Mill Appleton, Ontario

28 Concourse Gate, Unit 1, Ottawa, ON K2E 7T7

Ground surface elevations provided by G. A. Smith Surveying Ltd.

FILE NO.

HOLE NO.

**REMARKS** 

**DATUM** 

PE1114

DODINGS BY OME SE Davis Aven

MW 1-08

BORINGS BY CME 55 Power Auger				D	ATE 2	26 Aug 08		MW 1-	80
SOIL DESCRIPTION	PLOT		SAN	<b>IPLE</b>	1	DEPTH ELEV.	1	esist. Blows/0.3m 0 mm Dia. Cone	Well ction
GROUND SURFACE	STRATA	TYPE	NUMBER	% RECOVERY	N VALUE or RQD	(m) (m)	O Lowe	r Explosive Limit %	Monitoring Well Construction
FILL: Silty sand with gravel		₩ AU	1			0+127.46			
0.8	6	RC	1	91	0	1-126.46			
		RC	2	90	60	2-125.46			
		RC	3	88	82	3-124.46 4-123.46			
		RC	4	100	44	5-122.46			234844444444444444444444444444444444444
BEDROCK: Limestone		RC	5	90	73	6-121.46 7-120.46			
		RC	6	95	92	8-119.46			
		RC _	7	100	78	9+118.46 10-117.46			
		RC	8	97	80	11-116.46			
End of Monitoring Well GWL @ 9.86m-Sept. 2/08)	9	RC	9	100	100	12-115.46			
								200 300 400 50 ch 1314 Rdg. (ppm) as Resp. △ Methane Elim.	0

# patersongroup

Consulting Engineers

#### **SOIL PROFILE AND TEST DATA**

Phase II-Environmental Site Assessment Former Appletex Mill Appleton, Ontario

28 Concourse Gate, Unit 1, Ottawa, ON K2E 7T7

Ground surface elevations provided by G. A. Smith Surveying Ltd.

FILE NO. **PE1114** 

**REMARKS** 

DATUM

HOLE NO.

BORINGS BY CME 55 Power Au	uger			D	ATE 2	26 Aug 08			HOLE NO.	MW 2-	-08
SOIL DESCRIPTION	PLOT		SAN	/IPLE		-	_EV. m)		esist. Blows 0 mm Dia. C		g Well
GROUND SURFACE	STRATA	TYPE	NUMBER	% RECOVERY	N VALUE or RQD	(11)	•••,	O Lower	r Explosive	Limit %	Monitoring Well
GROUND SURFACE	XXX					0+12	8.08	<del>-::: ::</del>	<del></del>	<del>::::::::</del>	<u> </u>
FILL: Silty sand with gravel and concrete pieces	1.90					1-12					
	111					2+12	6.08				<b>a</b>
		RC RC	1 2	93	73	3-12	5.08				
		- -	2	93	80	4-12	4.08				
		RC _	3	100	100	5-12					
BEDROCK: Limestone		RC _	4	97	87	6-12 7-12					
		RC	5	92	82	8-12	0.08				
		RC	6	100	93	9+11					
		RC	7	93	88	11-11	7.08				
	10 10	RC	8	100	100	12-11	6.08	*****			11
End of Monitoring Well  (GWL @ 7.30m-Sept. 2/08)	12.19	_ 110		100	100						
									200 300 ch 1314 Rdg as Resp. △ Me	. (ppm)	00

## patersongroup

Consulting Engineers

#### **SOIL PROFILE AND TEST DATA**

**Phase II-Environmental Site Assessment** Former Appletex Mill Appleton, Ontario

28 Concourse Gate, Unit 1, Ottawa, ON K2E 7T7

Ground surface elevations provided by G. A. Smith Surveying Ltd.

FILE NO. **PE1114** 

**REMARKS** 

DATUM

HOLE NO.

POPINGS BY CME 55 Power Auger

**MW 3-08** 

BORINGS BY CME 55 Power Aug	ger				D	ATE 2	26 Aug 08				MW 3-	80
SOIL DESCRIPTION		PLOT		SAN	IPLE	1	DEPTH	ELEV.		esist. Blows mm Dia. Co		Well tion
		STRATA I	TYPE	NUMBER	% RECOVERY	N VALUE or RQD	(m)	(m)	O Lower	Explosive L	_imit %	Monitoring Well Construction
GROUND SURFACE			. 7		- н		0-	-121.79	20	40 60	80	
TOPSOIL  FILL: Brown silty sand with	0.0ƒ		ss 7	1	33	2						
clay and gravel			SS V ss	3	17	12		-120.79				
	2.21		SS AU	5			2-	-119.79				
FILL: Grey to black silty clay with gravel			X ss	4	17	2	3-	-118.79				
	<u>3</u> . <u>7</u> 3		X ss	6	17	3	4-	-117.79				
GLACIAL TILL	4.62	^^^^^	∑ ss	7	29	74						
	2 2 2 2		SS	8	55 96	33	5-	-116.79				
BEDROCK: Limestone	3 3 3 3 3 3		- -	1	96	83	6-	-115.79				
	\\ \\ \\ \\ \\ \\ \\ \\ \\ \\ \\ \\ \\		RC	2	95	90	7-	-114.79				
End of Monitoring Well	7.62		RC	3	90	70						
(GWL @ 2.70m-Sept. 2/08)												
									100	000 000	400 5	
										200 300 h 1314 Rdg.		00
										Resp. △ Me		ı
					<u> </u>							

154 Colonnade Road South, Ottawa, Ontario K2E 7J5

#### **SOIL PROFILE AND TEST DATA**

**Proposed Residential Subdivision Old Mill Lane** Appleton, Ontario

**DATUM** 

Ground surface elevations interpolated from topo plan prepared by G.A. Smith Surveying Limited and, as such, are approximate only.

**REMARKS** 

FILE NO. PH2723

HOLE NO.

BORINGS BY Hand Auger				С	ATE	August 28	, 2015		HOLE	TH 1	
SOIL DESCRIPTION	PLOT		SAN	IPLE		DEPTH	ELEV.			Blows/0.3m Dia. Cone	ter
	STRATA	TYPE	NUMBER	* RECOVERY	N VALUE or RQD	(m)	(m)			ontent %	Piezometer
GROUND SURFACE	XXX			α		0-	126.0	20	40	60 80	-
											,
<b>.L:</b> Dark brown silty sand with avel		G	1								
						1-	-125.0				4
	55										
III OI TEST FIOIE											
								20 Shea ▲ Undist		60 80 10  igth (kPa)  △ Remoulded	00

#### **SOIL PROFILE AND TEST DATA**

**Proposed Residential Subdivision Old Mill Lane** Appleton, Ontario

154 Colonnade Road South, Ottawa, Ontario K2E 7J5

Ground surface elevations interpolated from topo plan prepared by G.A. Smith Surveying Limited and, as such, are approximate only.

FILE NO. PH2723

**DATUM** 

HOLF NO

**REMARKS** 

BORINGS BY Hand Auger				D	ATE .	August 28	, 2015		HOLE	TH 2	
SOIL DESCRIPTION	PLOT		SAN	IPLE		DEPTH (m)				Blows/0.3m Dia. Cone	eţer
	STRATA	TYPE	NUMBER	% RECOVERY	N VALUE or RQD	()	(,			Content %	Piezometer
GROUND SURFACE				<b>K</b>		0-	-128.3	20	40	60 80	
FILL: Dark brown silty sand with gravel	55	G	1				-127.3				
								20 She:		60 80 1 ength (kPa) △ Remoulded	000

154 Colonnade Road South, Ottawa, Ontario K2E 7J5

#### **SOIL PROFILE AND TEST DATA**

**Proposed Residential Subdivision Old Mill Lane** Appleton, Ontario

**DATUM** 

Ground surface elevations interpolated from topo plan prepared by G.A. Smith

FILE NO. PH2723

**REMARKS** 

Surveying Limited and, as such, are approximate only.

HOLF NO

BORINGS BY Hand Auger				D	ATE .	August 28	, 2015		НО	LE NO.	TH 3	
SOIL DESCRIPTION	PLOT		SAN	IPLE		DEPTH (m)	ELEV. (m)		Resis	t. Blo	ws/0.3m . Cone	eter
	STRATA	TYPE	NUMBER	» RECOVERY	N VALUE or RQD	(111)	(111)	0 1	<i>N</i> ate	r Cont	tent %	Piezometer
GROUND SURFACE	0,			22	zö	0-	126.0	20	40	60	80	
FILL: Dark brown silty sand with gravel  End of Test Hole	.55	G	1				-125.0	20 She ▲ Undis		trengt	) 80 h (kPa)	100

#### **SOIL PROFILE AND TEST DATA**

**Proposed Residential Subdivision Old Mill Lane** Appleton, Ontario

154 Colonnade Road South, Ottawa, Ontario K2E 7J5

**DATUM** 

Ground surface elevations interpolated from topo plan prepared by G.A. Smith

FILE NO.

PH2723

Surveying Limited and, as such, are approximate only.

**REMARKS** HOLE NO. TH 4

BORINGS BY Hand Auger				D	ATE /	August 28	, 2015	TH 4	1
SOIL DESCRIPTION	PLOT		SAN	IPLE		DEPTH	ELEV.	Pen. Resist. Blows/0.:  • 50 mm Dia. Cone	3m
COLE DESCRIPTION	STRATA P	TYPE	NUMBER	% RECOVERY	N VALUE or RQD	(m)	(m)	Water Content %	——————————————————————————————————————
GROUND SURFACE	SI	H	B	REC	N			20 40 60 8	0 0
	.05					0-	127.9		
FILL: Dark brown silty sand with some gravel and cobbles to sand-gravel, trace silt and clay		G	1			1-	-126.9		
 End of Test Pit	.13	_							
Practical refusal to augering on nferred bedrock surface at 1.13m depth									
								20 40 60 8 Shear Strength (kPa	0 100
								▲ Undisturbed △ Remou	

154 Colonnade Road South, Ottawa, Ontario K2E 7J5

#### **SOIL PROFILE AND TEST DATA**

FILE NO.

**Proposed Residential Subdivision Old Mill Lane** Appleton, Ontario

**DATUM** 

**REMARKS** 

Ground surface elevations interpolated from topo plan prepared by G.A. Smith Surveying Limited and, as such, are approximate only.

PH2723

HOLE NO.

BORINGS BY Hand Auger			D	ATE .	August 28	3, 2015	ı	HOLE	TH 5	
SOIL DESCRIPTION 및		SAN	//PLE		DEPTH (m)	ELEV. (m)			Blows/0.3m Dia. Cone	eter
GROUND SURFACE	TYPE	NUMBER	**************************************	N VALUE or RQD	(111)	(111)	○ \ 20	Water (	Content %	Piezometer
FILL: Light brown silty sand	G	1			- 0-	127.9				
Very stiff, brown <b>SILTY CLAY</b> , trace gravel	G	2								
End of Test Hole  Practical refusal to augering on inferred bedrock surface at 1.05m depth					1-	-126.9				
							20 She ▲ Undis		60 80 10 ength (kPa) △ Remoulded	 <b>00</b>

154 Colonnade Road South, Ottawa, Ontario K2E 7J5

**SOIL PROFILE AND TEST DATA** 

**Proposed Residential Subdivision Old Mill Lane** Appleton, Ontario

**DATUM** 

Ground surface elevations interpolated from topo plan prepared by G.A. Smith Surveying Limited and, as such, are approximate only.

HOLE NO. TU 6

FILE NO.

**REMARKS** 

PH2723

BORINGS BY Hand Auger				Б	ATE A	August 28	, 2015		IIOL	E NO.	TH 6	
SOIL DESCRIPTION	PLOT		SAN	/IPLE	I	DEPTH					vs/0.3m Cone	ı der
	STRATA 1	TYPE	NUMBER	RECOVERY	N VALUE or RQD	(m)	(m)	0 V	Vater	Conte	ent %	Piezometer
ROUND SURFACE	M		Z	E	z °		100.0	20	40	60	80	
OPSOIL 0.	06					0-	-128.6					
ILL: Brown silty sand with clay												
0	35											
nd of Test Hole	<u> </u>	_										
nd of Test Hole ractical refusal to augering on ferred bedrock surface at 0.35m epth												
								20 Shea • Undist			80 ( <b>kPa</b> ) Remoulde	<b>1</b>

**SOIL PROFILE AND TEST DATA** 

**Proposed Residential Subdivision Old Mill Lane** 

154 Colonnade Road South, Ottawa, Ontario K2E 7J5

Appleton, Ontario

**DATUM REMARKS**  Ground surface elevations interpolated from topo plan prepared by G.A. Smith

FILE NO.

PH2723

Surveying Limited and, as such, are approximate only.

HOLF NO

BORINGS BY Hand Auger				D	ATE A	August 28	, 2015		HOLI	ENO. <b>TH</b> 7	•
SOIL DESCRIPTION	PLOT		SAN	IPLE		DEPTH (m)	ELEV. (m)			Blows/0.3 Dia. Cone	m je
	STRATA	TYPE	NUMBER	% RECOVERY	N VALUE or RQD	(111)	(111)			Content %	0_
GROUND SURFACE				<b>K</b>	4	0	123.9	20	40	60 80	)
TOPSOIL 0.04  FILL: Brown silty sand with clay		-									
0.65 End of Test Hole		_									
Practical refusal to augering on inferred bedrock surface at 0.65m depth								20	40	60 80	0 100

154 Colonnade Road South, Ottawa, Ontario K2E 7J5

#### **SOIL PROFILE AND TEST DATA**

**Proposed Residential Subdivision Old Mill Lane** Appleton, Ontario

**DATUM** 

Ground surface elevations interpolated from topo plan prepared by G.A. Smith

FILE NO. PH2723

Surveying Limited and, as such, are approximate only.

**REMARKS** 

BORINGS BY Hand Auger				D	ATE	August 28	, 2015				Н	OLE NO	<sup>D.</sup> T	Ή8	3	
SOIL DESCRIPTION	PLOT		SAN	IPLE	1	DEPTH	ELEV.		Per			st. Bl ım Di				iţer
	STRATA 1	TYPE	NUMBER	% RECOVERY	VALUE r RQD	(m)	(m)					er Co				Piezometer
GROUND SURFACE	2		E	REC	N O N		4047		2	20	40	)	60	80	0	140
TOPSOIL 0.	.04					0-	124.7									
<b>FILL:</b> Brown silty sand with clay																
0. End of Test Hole	.91	_														
Practical refusal to augering on inferred bedrock surface at 0.91m depth																
									S	o Shea	40 or S	treng	60 jth (	80 kPa	) )	100
								4		ndist			Rer			

#### **SOIL PROFILE AND TEST DATA**

**Proposed Residential Subdivision Old Mill Lane** Appleton, Ontario

154 Colonnade Road South, Ottawa, Ontario K2E 7J5

Ground surface elevations interpolated from topo plan prepared by G.A. Smith

FILE NO.

PH2723

Surveying Limited and, as such, are approximate only.

**REMARKS** 

**DATUM** 

BORINGS BY Hand Auger				D	ATE S	Septembe	er 9. 2015	5	HOL	E NO.	TH 9	
SOIL DESCRIPTION	PLOT		SAM	IPLE		DEPTH	ELEV.	Pen. F		. Blow n Dia. 0	s/0.3m Cone	er
	STRATA P	TYPE	NUMBER	* RECOVERY	N VALUE or RQD	(m)	(m)	· \	Vater	Conte	nt %	Piezometer
GROUND SURFACE				<b>K</b>	4	0-	124.5	20	40	60	80	
TOPSOIL 0.0 SILTY SAND with clay 0.3	03	G	1									
End of Test Hole	7-1-1-1	_										
Practical refusal to augering on inferred bedrock surface at 0.34m depth								20 She. ▲ Undis		60 rength	80 (kPa)	100

**SOIL PROFILE AND TEST DATA** 

**Proposed Residential Subdivision Old Mill Lane** 

154 Colonnade Road South, Ottawa, Ontario K2E 7J5

Appleton, Ontario

**DATUM REMARKS**  Ground surface elevations interpolated from topo plan prepared by G.A. Smith Surveying Limited and, as such, are approximate only.

FILE NO.

PH2723

HOLE NO. TH10

ORINGS BY Hand Auger				C	ATE :	Septembe	er 9, 2015	)	HOLL	TH10	
SOIL DESCRIPTION	PLOT		SAN	IPLE		DEPTH				Blows/0.3n Dia. Cone	u jē:
	STRATA P	TYPE	NUMBER	% RECOVERY	N VALUE or RQD	(m)	(m)	0 V	/ater (	Content %	Piezometer
GROUND SURFACE	1.11	:		μ.		0-	123.7	20	40	60 80	:::
SILTY SAND0.2	2	G	1								
nd of Test Hole											
ractical refusal to augering on iferred bedrock surface at 0.22m epth								20	40	60 80	100
								Shea	ır Stre	ngth (kPa)	
								▲ Undist		△ Remoulde	ed

**SOIL PROFILE AND TEST DATA** 

**Proposed Residential Subdivision Old Mill Lane** Appleton, Ontario

154 Colonnade Road South, Ottawa, Ontario K2E 7J5 **DATUM** 

Ground surface elevations interpolated from topo plan prepared by G.A. Smith

FILE NO.

PH2723

**REMARKS** 

Surveying Limited and, as such, are approximate only.

HOLF NO

BORINGS BY Hand Auger				D	ATE S	Septembe	er 9, 2015		HOLI	ENO. <b>T</b>	H11	
SOIL DESCRIPTION	PLOT		SAN	IPLE		DEPTH (m)	ELEV. (m)	Pen. R ● 5		Blows Dia. C		əter
	STRATA	TYPE	NUMBER	* RECOVERY	N VALUE or RQD	(111)	()			Conter		Piezometer
		L		<u> </u>		0-	124.6	20	40	60	80 · ·   · · ·	
GROUND SURFACE TOPSOIL 0.02  SILTY SAND, some clay  0.18  End of Test Hole  Practical refusal to augering on inferred bedrock surface at 0.18m depth	<u>-                                     </u>	-	N	REC	N CO	0-	-124.6	20	40	60	80	
								20 Shea ▲ Undist	40 ar Stre	60 ength (	80 (kPa) moulded	100

Old Mil

SOIL PROFILE AND TEST DATA

Proposed Residential Subdivision

154	Colonnade	Road South,	Ottawa,	Ontario	K2E 7J5
-----	-----------	-------------	---------	---------	---------

Proposed Residential Subdivision Old Mill Lane Appleton, Ontario

<b>DATUM</b> Geodetic									FILE	NO. <b>PH27</b>	23
BORINGS BY Backhoe				D	ΔTF	August 18	3 2016		HOLE	NO. TP1	
	Ę		SAN	/PLE				Pen. R	esist.	Blows/0.3m	
SOIL DESCRIPTION	A PLOT		~	RY	邑〇	DEPTH (m)	ELEV. (m)	• 5	0 mm	Dia. Cone	Piezometer Construction
	STRATA	TYPE	NUMBER	% RECOVERY	N VALUE or RQD			o <b>v</b>	/ater (	Content %	szome nstru
GROUND SURFACE	ν V		Z	Æ	z °	0-	126.25	20	40	60 80	<u> </u>
<b>FILL:</b> Brown sand, silt, clay, rock and burnt wood debris. Slightly moist.		G	1								
FILL: Brown sand, silt and broken stone. Dry.		- G	2			1-	-125.25				
fill: Gravel, old wires, black plastic pieces. Drainage tile (pea stone) at 1.30 1.3m depth.  Fill: Brown sand, silt and fabric debris		- G	3			·	120.20				
1.60 End of Test Pit		_									: : :
Refusal on bedrock at 1.60 m depth								20	40	60 80	100
								Shea	ar Stre	60 80 ength (kPa)	

**Old Mill Lane** 

**Proposed Residential Subdivision** 

**SOIL PROFILE AND TEST DATA** 

Shear Strength (kPa)

△ Remoulded

▲ Undisturbed

154 Colonnade Road South, Ottawa, Ontario K2E 7J5

Appleton, Ontario **DATUM** Geodetic FILE NO. PH2723 **REMARKS** HOLE NO. TP2 **BORINGS BY** Backhoe **DATE** August 18, 2016 **SAMPLE** Pen. Resist. Blows/0.3m STRATA PLOT DEPTH ELEV. Piezometer Construction **SOIL DESCRIPTION** 50 mm Dia. Cone (m) (m) RECOVERY N VALUE or RQD NUMBER Water Content % **GROUND SURFACE** 80 20 0+128.17FILL: Brown silt, sand and clay with G 4 gravel. Slightly moist. **FILL:** Light brown silt, sand, some gravel. Slightly moist. 5 G 0.40 FILL: Black sand and silt, trace clay G 6 and charcoal. Slightly moist. 0.70 G 8 1 + 127.17FILL: Light brown coarse sand, silt, gravel. Moist. 7 G End of Test Pit Refusal on bedrock at 1.70 m depth 40 60 80 100

Old Mill Lane

**Proposed Residential Subdivision** 

**SOIL PROFILE AND TEST DATA** 

▲ Undisturbed

△ Remoulded

154 Colonnade Road South, Ottawa, Ontario K2E 7J5 Appleton, Ontario **DATUM** Geodetic FILE NO. PH2723 **REMARKS** HOLE NO. TP3 **BORINGS BY** Backhoe **DATE** August 18, 2016 **SAMPLE** Pen. Resist. Blows/0.3m STRATA PLOT **DEPTH** ELEV. Piezometer Construction **SOIL DESCRIPTION** • 50 mm Dia. Cone (m) (m) N VALUE or RQD RECOVERY NUMBER Water Content % **GROUND SURFACE** 80 20 0+128.60FILL: Dark brown sand, silt, clay topsoil. Moist **FILL:** Light brown sand, silt, clay and gravel. Slightly moist. G 8 1 + 127.60End of Test Pit Refusal on bedrock at 1.83 m depth 40 60 80 100 Shear Strength (kPa)

SOIL PROFILE AND TEST DATA

154 Colonnade Road South, Ottawa, Ontario K2E 7J5

Proposed Residential Subdivision Old Mill Lane Appleton, Ontario

DATUM Geodetic									FILE NO.	23
REMARKS BORINGS BY Backhoe					ATE	August 18	2016		HOLE NO. TP4	
SOIL DESCRIPTION	PLOT		SAN	/IPLE	TAIL I	DEPTH	ELEV.		esist. Blows/0.3m 0 mm Dia. Cone	
	STRATA I	TYPE	NUMBER	% RECOVERY	N VALUE or RQD	(m)	(m)		Vater Content %	Piezometer Construction
GROUND SURFACE			z	RE	z °		127.95	20	40 60 80	<u>i</u> Š
FILL: Brown sandy silt, trace clay 0.09 \topsoil. Slightly moist.		_					127.93			
<b>FILL:</b> Light brown sand, silt, clay, gravel with debris (wood and plastic). Slightly moist.		_				1-	126.95			
		G	9							
1.92										
End of Test Pit		_								
Refusal on bedrock at 1.92 m depth								20	40 60 80	100
								She  Mundis	ar Strength (kPa)	

154 Colonnade Road South, Ottawa, Ontario K2E 7J5

**SOIL PROFILE AND TEST DATA** 

Proposed Residential Subdivision Old Mill Lane Appleton. Ontario

					/ 'r	<del></del>	O ca c			
<b>DATUM</b> Geodetic									FILE NO. PH2723	
REMARKS									HOLE NO. TP5	
BORINGS BY Backhoe					ATE	August 18	8, 2016 		175	T
SOIL DESCRIPTION	PLOT		SAN	/IPLE		DEPTH (m)	ELEV. (m)		esist. Blows/0.3m 0 mm Dia. Cone	er ion
	STRATA	TYPE	NUMBER	» RECOVERY	VALUE r RQD	(,	(,	0 W	/ater Content %	Piezometer Construction
GROUND SURFACE	ST	H	NO	REC	N V		400 70	20	40 60 80	Piez
FILL: Brown sandy silt with roots 0.11 topsoil. Moist.		_				- 0-	128.78			
FILL: Light brown fine sand, silt, some clay and gravel. Slight moist.		G	10			1-	-127.78			
1.17		_								
End of Test Pit										
Refusal on bedrock at 1.17 m depth								20 Shea		000
								Shea  ▲ Undist	ur Strength (kPa) urbed △ Remoulded	

Old Mill Lane

**Proposed Residential Subdivision** Appleton, Ontario

**SOIL PROFILE AND TEST DATA** 

154 Colonnade Road South, Ottawa, Ontario K2E 7J5 **DATUM** Geodetic FILE NO. PH2723 **REMARKS** HOLE NO. TP6 **BORINGS BY** Backhoe **DATE** August 18, 2016 **SAMPLE** Pen. Resist. Blows/0.3m STRATA PLOT DEPTH ELEV. Piezometer Construction **SOIL DESCRIPTION** • 50 mm Dia. Cone (m) (m) N VALUE or RQD RECOVERY NUMBER Water Content % **GROUND SURFACE** 80 20 0+127.88FILL: Brown sandy silt topsoil. Slightly moist. FILL: Light brown sandy silt, some G 11 1 + 126.88clay and gravel. Moist. 1.51 End of Test Pit Refusal on bedrock at 1.51 m depth 40 60 80 100 Shear Strength (kPa) ▲ Undisturbed △ Remoulded

Old Mill Lane

154 Colonnade Road South, Ottawa, Ontario K2E 7J5

**Proposed Residential Subdivision** Appleton, Ontario

**SOIL PROFILE AND TEST DATA** 

DATUM Geodetic					•				FILE	E NO. <b>PH272</b>	3
REMARKS BORINGS BY Backhoe					ATE	August 18	3 2016		HOL	E NO. TP7	
SOIL DESCRIPTION	A PLOT			<b>I</b> PLE		DEPTH (m)	ELEV. (m)			. Blows/0.3m n Dia. Cone	eter
	STRATA	TYPE	NUMBER	% RECOVERY	N VALUE or RQD			0 W		Content %	Piezometer Construction
GROUND SURFACE				2	2	0-	128.42	20	40	60 80	<u> </u>
FILL: Brown sandy silt topsoil. Dry.		_									
FILL: Light brown sandy silt, trace clay, debris. Dry.		G	12			1-	-127.42				
	XX	_							#		<u>:  </u>
Refusal on bedrock at 1.17 m depth											
										60 80 ength (kPa)	100

**Proposed Residential Subdivision** 

**SOIL PROFILE AND TEST DATA** 

Shear Strength (kPa)

△ Remoulded

▲ Undisturbed

Old Mill Lane 154 Colonnade Road South, Ottawa, Ontario K2E 7J5 Appleton, Ontario **DATUM** Geodetic FILE NO. PH2723 **REMARKS** HOLE NO. TP8 **BORINGS BY** Backhoe **DATE** August 18, 2016 **SAMPLE** Pen. Resist. Blows/0.3m STRATA PLOT DEPTH ELEV. Piezometer Construction • 50 mm Dia. Cone **SOIL DESCRIPTION** (m) (m) N VALUE or RQD RECOVERY NUMBER Water Content % **GROUND SURFACE** 80 20 0 FILL: Brown to light brown sandy silt. Dry. G 13 1 End of Test Pit 40 60 80 100

Old Mill Lane

154 Colonnade Road South, Ottawa, Ontario K2E 7J5

**Proposed Residential Subdivision** 

**SOIL PROFILE AND TEST DATA** 

						ppietori, v	Officario				
DATUM Geodetic									FILE NO	o. <b>PH2723</b>	
REMARKS BORINGS BY Backhoe				п	ΔTF	August 18	3 2016		HOLE N	10. <b>TP9</b>	
SOIL DESCRIPTION	PLOT		SAN	/IPLE	AIL /	DEPTH	ELEV.			Blows/0.3m ia. Cone	
	STRATA E	TYPE	NUMBER	% RECOVERY	VALUE r RQD	(m)	(m)			ontent %	Piezometer Construction
GROUND SURFACE	STR	ΤY	NOM	RECO	N V			O V	40	60 80	Pieze
FILL: Brown sandy silt topsoil. Slightly moist.  0.56		_				0-	-128.31				
<b>FILL:</b> Light brown to grey sandy silt, gravel and wood debris. Slightly moist.		G	14			1-	-127.31				
End of Test Pit  Refusal on bedrock at 1.18 m depth		_									
								20 Shea ▲ Undis	40 ar Stren	60 80 1 gth (kPa) △ Remoulded	000

154 Colonnade Road South, Ottawa, Ontario K2E 7J5

**SOIL PROFILE AND TEST DATA** 

Proposed Residential Subdivision Old Mill Lane Appleton, Ontario

**DATUM** Geodetic FILE NO. PH2723 **REMARKS** HOLE NO. **TP10 BORINGS BY** Backhoe **DATE** August 18, 2016 **SAMPLE** Pen. Resist. Blows/0.3m STRATA PLOT DEPTH ELEV. Piezometer Construction **SOIL DESCRIPTION** 50 mm Dia. Cone (m) (m) N VALUE or RQD RECOVERY NUMBER Water Content % **GROUND SURFACE** 80 20 60 0+127.85FILL: Brown topsoil. Slightly moist. FILL: Brown sandy silt, some clay. G 15 Slightly moist. End of Test Pit Refusal on bedrock at 0.55 m depth 40 60 80 100 Shear Strength (kPa) ▲ Undisturbed △ Remoulded

Old Mill Lane

154 Colonnade Road South, Ottawa, Ontario K2E 7J5

**Proposed Residential Subdivision** 

**SOIL PROFILE AND TEST DATA** 

<b>DATUM</b> Geodetic									FILE NO	). <b>PH</b> :	2723	
REMARKS BORINGS BY Backhoe				D	ATE /	August 18	3, 2016		HOLE N	ю. <b>ТР1</b>	1	
SOIL DESCRIPTION	PLOT		SAN	/IPLE		DEPTH	ELEV.			lows/0.0		r o
	STRATA	TYPE	NUMBER	% RECOVERY	N VALUE or RQD	(m)	(m)	0 W	/ater Co	ontent %	6	Piezometer Construction
GROUND SURFACE	Ω.	<b>.</b>	ğ	REC	z ö	0	127.55	20	40	60 8	0	O Pie
FILL: Dark brown sandy topsoil. Dry.						0-	127.55					
0.32  FILL: Brown sandy silt, clay and gravel. Dry. 0.49  End of Test Pit	$\otimes \otimes$	– G –	16									
Refusal on bedrock at 0.49 m depth												

**Proposed Residential Subdivision** Old Mill Lane

154 Colonnade Road South, Ottawa, Ontario K2E 7J5

**SOIL PROFILE AND TEST DATA** 

					1	pietori, v	Ontano				
<b>DATUM</b> Geodetic									FILE NO.	PH2723	
REMARKS					<b>4 T</b> F	Λαat 10	0.016		HOLE NO	<sup>D.</sup> TP12	
BORINGS BY Backhoe	PLOT	DATE August 18, 201 SAMPLE DEPTH ELE							esist. Bl		
SOIL DESCRIPTION	STRATA PI	PE	BER	% OVERY	ALUE RQD	(m)	(m)		) mm Dia		Piezometer Construction
GROUND SURFACE	STR	TYPE	NUMBER	% RECOVERY	N VALUE or RQD		107.05	O W		ntent % 60 80	Piezo Cons
<b>FILL:</b> Dark brown sandy silt topsoil. Slightly moist.						0-	-127.85				
<b>FILL:</b> Light brown fine sand, silt, trace clay. Dry.		G	17								
End of Test Pit	XXX	-									
Refusal on bedrock at 0.88 m depth								20 Shea ▲ Undistr	r Streng	50 80 10 th (kPa)	000

**Proposed Residential Subdivision** 

**SOIL PROFILE AND TEST DATA** 

Old Mill Lane

154 Colonnade Road South, Ottawa, Ontario K2E 7J5 Appleton, Ontario **DATUM** Geodetic FILE NO. PH2723 **REMARKS** HOLE NO. **TP13 BORINGS BY** Backhoe **DATE** August 18, 2016 **SAMPLE** Pen. Resist. Blows/0.3m STRATA PLOT DEPTH ELEV. Piezometer Construction **SOIL DESCRIPTION** • 50 mm Dia. Cone (m) (m) N VALUE or RQD RECOVERY NUMBER Water Content % **GROUND SURFACE** 80 20 0+128.03FILL: Brown mixture of sand, silt, clay and gravel. Dry. G 18 1 + 127.03End of Test Pit Refusal on bedrock at 1.27 m depth 40 60 80 100 Shear Strength (kPa) ▲ Undisturbed △ Remoulded

Old Mill Lane

**Proposed Residential Subdivision** Appleton, Ontario

**SOIL PROFILE AND TEST DATA** 

154 Colonnade Road South, Ottawa, Ontario K2E 7J5 DATUM Geodetic FILE NO. PH2723 **REMARKS** 

SOIL DESCRIPTION    Total Name of Control of	BORINGS BY Backhoe				D	ATE A	August 18	8. 2016		HOLE N	NO. <b>TP14</b>			
FILL: Brown sandy silt, gravel. Slightly moist.  G 19  End of Test Pit				SAN	<b>IPLE</b>		DEPTH	ELEV.		n. Resist. Blows/0.3m				
FILL: Brown sandy silt, gravel. Slightly moist.  G 19  End of Test Pit		TRATA	TYPE	UMBER	COVER	VALUE r RQD			0 N	Vater Co	ater Content %			
Slightly moist.  G 19  End of Test Pit		o o		Z	RE	z o	0-	126 90	20	40	60 80	<u> </u>		
	FILL: Brown sandy silt, gravel. Slightly moist.  0.28 End of Test Pit				% RECOV	N VA.	0-	-126.89				Piezor		

**Proposed Residential Subdivision** Old Mill Lane

154 Colonnade Road South, Ottawa, Ontario K2E 7J5

Appleton, Ontario

**SOIL PROFILE AND TEST DATA** 

<b>DATUM</b> Geodetic									FILE	NO.	H2723		
REMARKS				_		August 18	0.0010		HOL	E NO.	P15		
BORINGS BY Backhoe			CAR		Don I	) Doolot	. Blows/						
SOIL DESCRIPTION	A PLOT			SAMPLE		DEPTH (m)	ELEV. (m)			Dia. Co		Piezometer Construction	
GROUND SURFACE	STRATA	TYPE	NUMBER	RECOVERY	N VALUE or RQD					/ater Content %			
GROUND SURFACE		_		<b>K</b>		0-	121.62	20	40	60	80	100	
FILL: Brown sandy silt, clay,													
boulders, concrete, asphalt, plastic and stell debris. Slightly moist.													
<b>,</b>		G	20			1-	120.62						
1.98	8 XX	= G	21				110.00						
		– G	21			2-	119.62						
FILL: Grey/black clay, sand, gravel													
and organics. Very moist.													
3.0	ე‱						110.00						
End of Test Pit		_				3-	118.62						
Test pit terminated due to maximum reach of backhoe.													
								20 She ▲ Undis		60 ength (k △ Rem	Pa)	00	

Old Mill Lane

154 Colonnade Road South, Ottawa, Ontario K2E 7J5

**Proposed Residential Subdivision** Appleton, Ontario

**SOIL PROFILE AND TEST DATA** 

DATUM Geodetic						•			FILE	NO.	H2723				
REMARKS BORINGS BY Backhoe				<b>.</b>	ATE .	August 19	2016		HOL	E NO.	P16				
SOIL DESCRIPTION	PLOT	DATE August 18, 2016  SAMPLE DEPTH ELEV.								Resist. Blows/0.3m 50 mm Dia. Cone					
	STRATA E	TYPE	NUMBER	% RECOVERY	N VALUE or RQD	(m)	(m)					Piezometer Construction			
GROUND SURFACE	STR	ΤΥ	NUM	RECO	N VZ			○ W 20	ater 40	Content 60	% 80	Piezc Cons			
						0-	-121.06								
FILL: Brown sandy silt, clay and cobbles/boulders. Moist.		G	24			1-	-120.06								
		G	22			2-	-119.06								
Black organics, cat tails. Very wet.  3.00  End of Test Pit  Test pit terminated due to maximum reach of backhoe.		– G –	23			3-	-118.06								
(GWL @ 1.57 m depth)										60 ength (kl	Pa)	000			

**Proposed Residential Subdivision** 

**SOIL PROFILE AND TEST DATA** 

40

▲ Undisturbed

Shear Strength (kPa)

60

80

△ Remoulded

100

Old Mill Lane 154 Colonnade Road South, Ottawa, Ontario K2E 7J5 Appleton, Ontario **DATUM** Geodetic FILE NO. PH2723 **REMARKS** HOLE NO. **TP17 BORINGS BY** Backhoe **DATE** August 18, 2016 **SAMPLE** Pen. Resist. Blows/0.3m STRATA PLOT DEPTH ELEV. Piezometer Construction **SOIL DESCRIPTION** • 50 mm Dia. Cone (m) (m) N VALUE or RQD RECOVERY NUMBER Water Content % **GROUND SURFACE** 80 20 0+120.63FILL: Brown sandy silt topsoil. 0.13 Slightly moist. FILL: Brown to dark brown sandy silt, clay, gravel, brick, plastic and concrete debris. Moist. 1 + 119.63G 27 2+118.63 FILL: Grey clay, sand. Very wet. G 26 2.34 End of Test Pit Test pit terminated due to inflow of groundwater. (GWL @ 1.78 m depth)

SOIL PROFILE AND TEST DATA

154 Colonnade Road South, Ottawa, Ontario K2E 7J5

Proposed Residential Subdivision Old Mill Lane Appleton. Ontario

					^	pietori, v	Cintario								
DATUM Geodetic										F	ILE N	10.	РН	2723	3
REMARKS BORINGS BY Backhoe				D	ATE .	August 18	3, 2016			Н	OLE	NO.	TP1	8	
SOIL DESCRIPTION	PLOT		SAN	/IPLE		DEPTH	ELEV.	F		Resi 50 n					ir On
	STRATA	TYPE	NUMBER	% RECOVERY	VALUE r RQD	(m)	(m)		0	Wat	~" C	onto	t 0		Piezometer Construction
GROUND SURFACE	STR	ΤΥ	NOM	RECO	N VI				20		er C 0	Piezo			
						0-	121.74								
FILL: Brown silty sand, some clay, gravel. Dry		G	29				-120.74								
FILL: Black to grey clay, sand, fabric, garbage bag. Slightly wet.  3.00  End of Test Pit  Test pit terminated due to maximum reach of backhoe.		G -	28				-119.74								
									20 Sh Und	4 ear S	0 Strei ed	60 ngth △ F	( <b>kPa</b>	a)	100

154 Colonnade Road South, Ottawa, Ontario K2E 7J5

**SOIL PROFILE AND TEST DATA** 

Proposed Residential Subdivision Old Mill Lane Appleton, Ontario

<b>DATUM</b> Geodetic									FILE	NO.	PH2723						
BORINGS BY Backhoe				D	ATE A	August 18	3. 2016		HOLI	HOLE NO. TP19							
	)Ţ		SAN	/IPLE				Pen. R	esist.	/0.3m							
SOIL DESCRIPTION	A PLOT		· · · · · · · · · · · · · · · · · · ·		邑口	DEPTH (m)	ELEV. (m)	• 5	one	Piezometer Construction							
	STRATA	TYPE	NUMBER	% RECOVERY	N VALUE or RQD			0 V	Vater (	Conten	t %	ezomo					
GROUND SURFACE	0		Z	RE	z °	0-	120.63	20	40	60	80	i Š					
FILL: Brown sandy silt topsoil. Slightly moist. 0.1	3	-				0	120.63										
FILL: Brown to dark brown sandy																	
silt, clay, gravel, brick, plastic and concrete debris. Moist.						1-	119.63										
1.9	12																
		_				2-	118.63										
FILL: Grey clay, sand. Very wet.																	
<u>2.3</u> End of Test Pit	4	_										-					
Test pit terminated due to inflow of																	
groundwater.																	
(GWL @ 1.78 m depth)																	
								20	40	60		00					
										ength (k	-						

SOIL PROFILE AND TEST DATA
Proposed Residential Subdivision

154 Colonnade Road South, Ottawa, Ontario K2E 7J5

Proposed Residential Subdivision Old Mill Lane Appleton. Ontario

						pietori, v	Officario									
DATUM Geodetic											FILE	NO.	P	H2	723	
REMARKS BORINGS BY Backhoe				г.	ATE	August 18	2016				HOL	E NO	). TI	P20		
SOIL DESCRIPTION			SAN	/IPLE	MIE	DEPTH	ELEV.		Pen	. Res				⁄0.3r		. =
GOIL BLOOM HON	STRATA PLOT	日田	BER	VERY	VALUE r RQD	(m)	(m)		_							meter
GROUND SURFACE	STR	TYPE	NUMBER	% RECOVERY	N VA				C 2		ater Content % 40 60 80					Piezometer Construction
FILL: Dark brown sandy silt. Slightly moist.						0-	-127.07									
FILL: Light brown sand, silt, clay, gravel, wood debris. Slightly moist.		G	30													
End of Test Pit																
Refusal on bedrock at 0.68 m depth									20 S	hear	40 Str	eng	50 th (k	80 Pa)		00
								4	Ur	<b>near</b> ndistur	عن bed	eng △	tn (k . Rem	r <b>a)</b> rould	ed	

Old Mill Lane

**Proposed Residential Subdivision** 

**SOIL PROFILE AND TEST DATA** 

Shear Strength (kPa)

△ Remoulded

▲ Undisturbed

154 Colonnade Road South, Ottawa, Ontario K2E 7J5 Appleton, Ontario **DATUM** Geodetic FILE NO. PH2723 **REMARKS** HOLE NO. **TP21 BORINGS BY** Backhoe **DATE** August 18, 2016 **SAMPLE** Pen. Resist. Blows/0.3m STRATA PLOT DEPTH ELEV. Piezometer Construction **SOIL DESCRIPTION** • 50 mm Dia. Cone (m) (m) N VALUE or RQD RECOVERY NUMBER Water Content % **GROUND SURFACE** 80 20 0 FILL: Brown sand, silt, clay, stone, wood and fabric debris G 31 1 End of Test Pit 40 60 80 100

OF 7 IF

**SOIL PROFILE AND TEST DATA** 

154 Colonnade Road South, Ottawa, Ontario K2E 7J5

Proposed Residential Subdivision
Old Mill Lane
Appleton Ontario

					1, ,	piotori, ·	Oiitaiio		
<b>DATUM</b> Geodetic									FILE NO. <b>PH2723</b>
REMARKS							2 2012		HOLE NO. TP22
BORINGS BY Backhoe	_		041		ATE /	August 18	3, 2016	D D	
SOIL DESCRIPTION	PLOT		SAN	<b>IPLE</b>	Ι	DEPTH	ELEV.		esist. Blows/0.3m 0 mm Dia. Cone
		<b>3</b> .	3ER	ÆRY	VALUE r RQD	(m)	(m)		0 mm Dia. Cone Vater Content % 40 60 80
	STRATA	TYPE	NUMBER	% RECOVERY	N VA or F				Vater Content %
GROUND SURFACE				м.		0-	123.68	20	40 60 80
FILL: Dark brown sand, silt, gravel, wood, fabrick, concrete, glass, metal and plastic debris. Dry.  1.48  FILL: Brown sand, silt, metal, glass, wood and plastic debris. gravel. Dry.  1.82  End of Test Pit  Refusal on bedrock at 1.82 m depth		G - G	33			1-	-122.68		
								20 Shea ▲ Undist	40 60 80 100  ar Strength (kPa)  urbed $\triangle$ Remoulded

Old Mill Lane

154 Colonnade Road South, Ottawa, Ontario K2E 7J5

**Proposed Residential Subdivision** Appleton, Ontario

**SOIL PROFILE AND TEST DATA** 

DATUM Geodetic FILE NO. PH2723 **REMARKS** HOLE NO. TD23

BORINGS BY Backhoe				D	ATE .	August 18	TP23					
SOIL DESCRIPTION	PLOT		SAN	<b>IPLE</b>		DEPTH	ELEV.	Pen. Resist. Blows/0.3m  • 50 mm Dia. Cone				
2012-2001-11		TYPE	NUMBER	% RECOVERY	VALUE r RQD	(m)	(m)		Water Content %			
GROUND SURFACE	STRATA	Ħ	Į N	RECO	N O H		100.40	20		60 80	Piezometer	
FILL: Dark brown sandy silt. Dry.						0-	-123.42					
<u>0.53</u>		_										
FILL: Light brown sandy silt, some lay, gravel. Dry.						1-	-122.42					
lay, gravel. Dry.		G	35									
1.74		_										
ILL: Brown clay, some sand, silt nd gravel		G	36			2-	-121.42					
nd of Test Pit												
Refusal on bedrock at 2.17 m depth												
								20 Shea ▲ Undis	ar Strenç	60 80 1 gth (kPa) △ Remoulded	00	

Old Mill Lane

**Proposed Residential Subdivision** Appleton, Ontario

**SOIL PROFILE AND TEST DATA** 

154 Colonnade Road South, Ottawa, Ontario K2E 7J5 Geodetic DATUM FILE NO. PH2723 **REMARKS** HOLE NO.

ORINGS BY Backhoe				0	TP24								
SOIL DESCRIPTION	PLOT		SAN	<b>IPLE</b>		DEPTH	ELEV.		esist. Blows/0.3m 0 mm Dia. Cone				
	STRATA 1	TYPE	NUMBER	% RECOVERY	N VALUE or RQD	(m)	(m)	0 W	Vater Content %	Piezometer			
GROUND SURFACE	01		4	22	z °		-123.16	20	40 60 80	ä			
<b>ILL:</b> Dark brown sandy silt, some lay. Slightly moist.		G -	39			0	120.10						
<b>ILL:</b> Light brown sandy silt, some lay and gravel. Dry.													
lay and gravel. Dry.		G	38			1-	-122.16						
1.67_		_											
FILL: Dark grey clay with sand and oulders. Wet.		G	37			2-	-121.16						
		_											
Refusal on large boulders at 2.23 m lepth.													
								20 Shea	40 60 80 ar Strength (kPa)	100			

154 Colonnade Road South, Ottawa, Ontario K2E 7J5

**SOIL PROFILE AND TEST DATA** 

Groundwater Sampling Program Former Appletex Mill Appleton, Ontario

**DATUM** FILE NO. PE1114 **REMARKS** HOLE NO. **BH 1-18** BORINGS BY CME 55 Power Auger **DATE** March 16, 2018 **SAMPLE Photo Ionization Detector** Monitoring Well Construction STRATA PLOT DEPTH ELEV. **SOIL DESCRIPTION** Volatile Organic Rdg. (ppm) (m) (m) RECOVERY VALUE r RQD NUMBER Lower Explosive Limit % N VZ **GROUND SURFACE** 80 0 TOPSOIL 0.10 SS 1 42 15 SS 2 50 13 1 RC 1 86 2 RC 2 10 3 FILL: Brown silty sand, some gravel, cobbles and boulders, trace concrete RC 3 10 5 6 7.01 RC 4 100 48 8 ¥ 5 RC 100 52 **BEDROCK:** Grey limestone 9 RC 6 72 100 10 End of Borehole (GWL @ 8.46m - June 7, 2018) 200 300 500 RKI Eagle Rdg. (ppm) ▲ Full Gas Resp. △ Methane Elim.

154 Colonnade Road South, Ottawa, Ontario K2E 7J5

**SOIL PROFILE AND TEST DATA** 

Groundwater Sampling Program Former Appletex Mill Appleton, Ontario

**DATUM** FILE NO. PE1114 **REMARKS** HOLE NO. **BH 2-18** BORINGS BY CME 55 Power Auger **DATE** March 16, 2018 Monitoring Well Construction **SAMPLE Photo Ionization Detector** STRATA PLOT **DEPTH** ELEV. **SOIL DESCRIPTION** Volatile Organic Rdg. (ppm) (m) (m) RECOVERY N VALUE or RQD NUMBER Lower Explosive Limit % **GROUND SURFACE** 80 0 FILL: Topsoil with organics, trace RC 1 100 52 gravel, cobbles and boulders 1 1.83 RC 2 100 94 2 3 RC 3 100 68 **BEDROCK:** Grey limestone RC 4 100 93 5 6 RC 5 100 92 End of Borehole (GWL @ 3.35m - June 7, 2018) 200 300 500 RKI Eagle Rdg. (ppm) ▲ Full Gas Resp. △ Methane Elim.

#### **SYMBOLS AND TERMS**

#### **SOIL DESCRIPTION**

Behavioural properties, such as structure and strength, take precedence over particle gradation in describing soils. Terminology describing soil structure are as follows:

Desiccated	-	having visible signs of weathering by oxidation of clay minerals, shrinkage cracks, etc.
Fissured	-	having cracks, and hence a blocky structure.
Varved	-	composed of regular alternating layers of silt and clay.
Stratified	-	composed of alternating layers of different soil types, e.g. silt and sand or silt and clay.
Well-Graded	-	Having wide range in grain sizes and substantial amounts of all intermediate particle sizes (see Grain Size Distribution).
Uniformly-Graded	-	Predominantly of one grain size (see Grain Size Distribution).

The standard terminology to describe the strength of cohesionless soils is the relative density, usually inferred from the results of the Standard Penetration Test (SPT) 'N' value. The SPT N value is the number of blows of a 63.5 kg hammer, falling 760 mm, required to drive a 51 mm O.D. split spoon sampler 300 mm into the soil after an initial penetration of 150 mm.

Relative Density	'N' Value	Relative Density %
Very Loose	<4	<15
Loose	4-10	15-35
Compact	10-30	35-65
Dense	30-50	65-85
Very Dense	>50	>85

The standard terminology to describe the strength of cohesive soils is the consistency, which is based on the undisturbed undrained shear strength as measured by the in situ or laboratory vane tests, penetrometer tests, unconfined compression tests, or occasionally by Standard Penetration Tests.

Consistency	Undrained Shear Strength (kPa)	'N' Value		
Very Soft	<12	<2		
Soft	12-25	2-4		
Firm	25-50	4-8		
Stiff	50-100	8-15		
Very Stiff	100-200	15-30		
Hard	>200	>30		

#### **SYMBOLS AND TERMS (continued)**

#### **SOIL DESCRIPTION (continued)**

Cohesive soils can also be classified according to their "sensitivity". The sensitivity is the ratio between the undisturbed undrained shear strength and the remoulded undrained shear strength of the soil.

Terminology used for describing soil strata based upon texture, or the proportion of individual particle sizes present is provided on the Textural Soil Classification Chart at the end of this information package.

#### **ROCK DESCRIPTION**

The structural description of the bedrock mass is based on the Rock Quality Designation (RQD).

The RQD classification is based on a modified core recovery percentage in which all pieces of sound core over 100 mm long are counted as recovery. The smaller pieces are considered to be a result of closely-spaced discontinuities (resulting from shearing, jointing, faulting, or weathering) in the rock mass and are not counted. RQD is ideally determined from NXL size core. However, it can be used on smaller core sizes, such as BX, if the bulk of the fractures caused by drilling stresses (called "mechanical breaks") are easily distinguishable from the normal in situ fractures.

RQD %	ROCK QUALITY
00.100	Eventlent intest year sound
90-100	Excellent, intact, very sound
75-90	Good, massive, moderately jointed or sound
50-75	Fair, blocky and seamy, fractured
25-50	Poor, shattered and very seamy or blocky, severely fractured
0-25	Very poor, crushed, very severely fractured

DOCK OHALITY

#### SAMPLE TYPES

DOD o/

SS	-	Split spoon sample (obtained in conjunction with the performing of the Standard Penetration Test (SPT))
TW	-	Thin wall tube or Shelby tube
PS	-	Piston sample
AU	-	Auger sample or bulk sample
WS	-	Wash sample
RC	-	Rock core sample (Core bit size AXT, BXL, etc.). Rock core samples are obtained with the use of standard diamond drilling bits.

#### **SYMBOLS AND TERMS (continued)**

#### **GRAIN SIZE DISTRIBUTION**

MC% - Natural moisture content or water content of sample, %

Liquid Limit, % (water content above which soil behaves as a liquid)
 PL - Plastic limit, % (water content above which soil behaves plastically)

PI - Plasticity index, % (difference between LL and PL)

Dxx - Grain size which xx% of the soil, by weight, is of finer grain sizes

These grain size descriptions are not used below 0.075 mm grain size

D10 - Grain size at which 10% of the soil is finer (effective grain size)

D60 - Grain size at which 60% of the soil is finer

Cc - Concavity coefficient =  $(D30)^2 / (D10 \times D60)$ 

Cu - Uniformity coefficient = D60 / D10

Cc and Cu are used to assess the grading of sands and gravels:

Well-graded gravels have: 1 < Cc < 3 and Cu > 4 Well-graded sands have: 1 < Cc < 3 and Cu > 6

Sands and gravels not meeting the above requirements are poorly-graded or uniformly-graded.

Cc and Cu are not applicable for the description of soils with more than 10% silt and clay

(more than 10% finer than 0.075 mm or the #200 sieve)

#### **CONSOLIDATION TEST**

p'<sub>o</sub> - Present effective overburden pressure at sample depth

p'c - Preconsolidation pressure of (maximum past pressure on) sample

Ccr - Recompression index (in effect at pressures below p'c)
Cc - Compression index (in effect at pressures above p'c)

OC Ratio Overconsolidaton ratio =  $p'_c/p'_o$ 

Void Ratio Initial sample void ratio = volume of voids / volume of solids

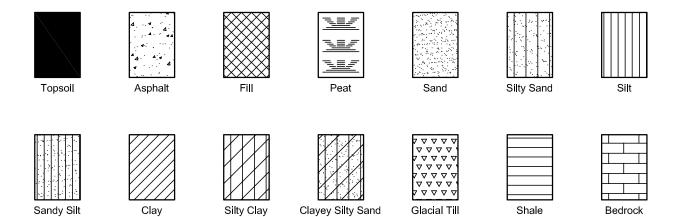
Wo - Initial water content (at start of consolidation test)

#### PERMEABILITY TEST

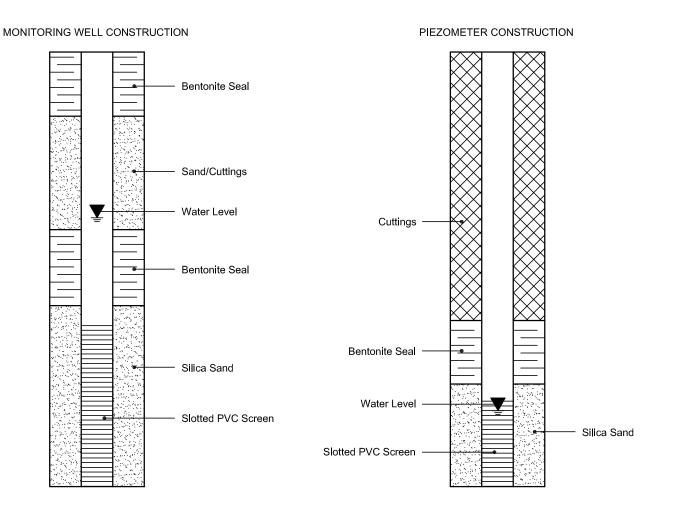
Coefficient of permeability or hydraulic conductivity is a measure of the ability of water to flow through the sample. The value of k is measured at a specified unit weight for (remoulded) cohesionless soil samples, because its value will vary with the unit weight or density of the sample during the test.

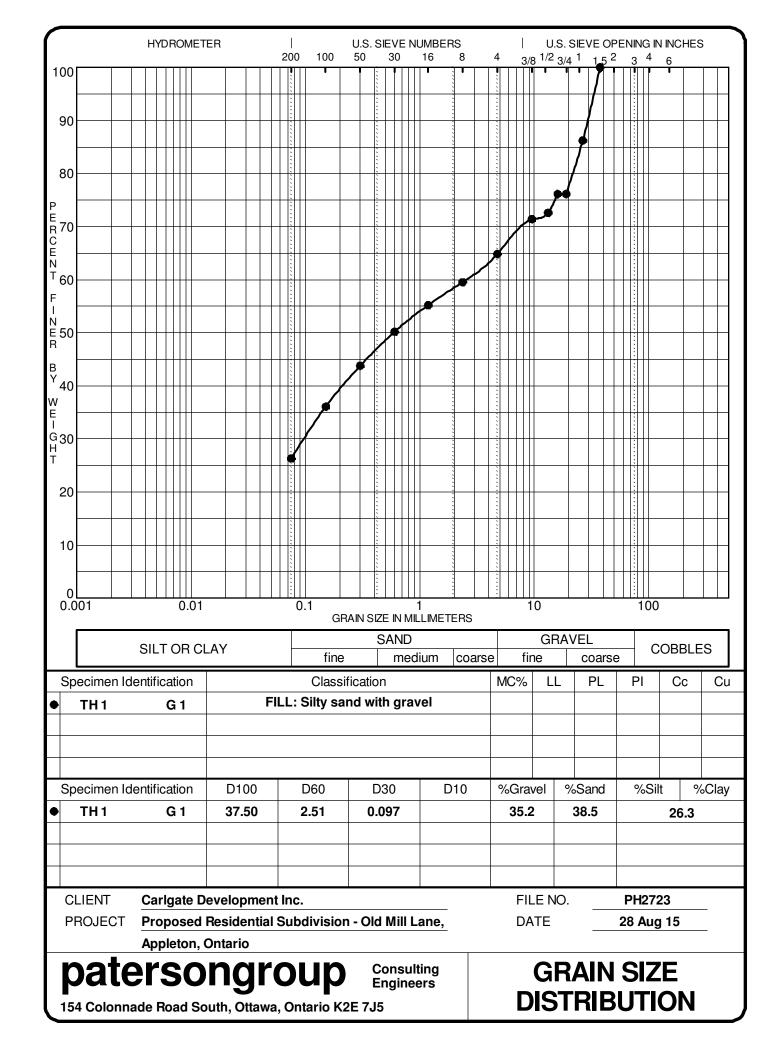
### SYMBOLS AND TERMS (continued)

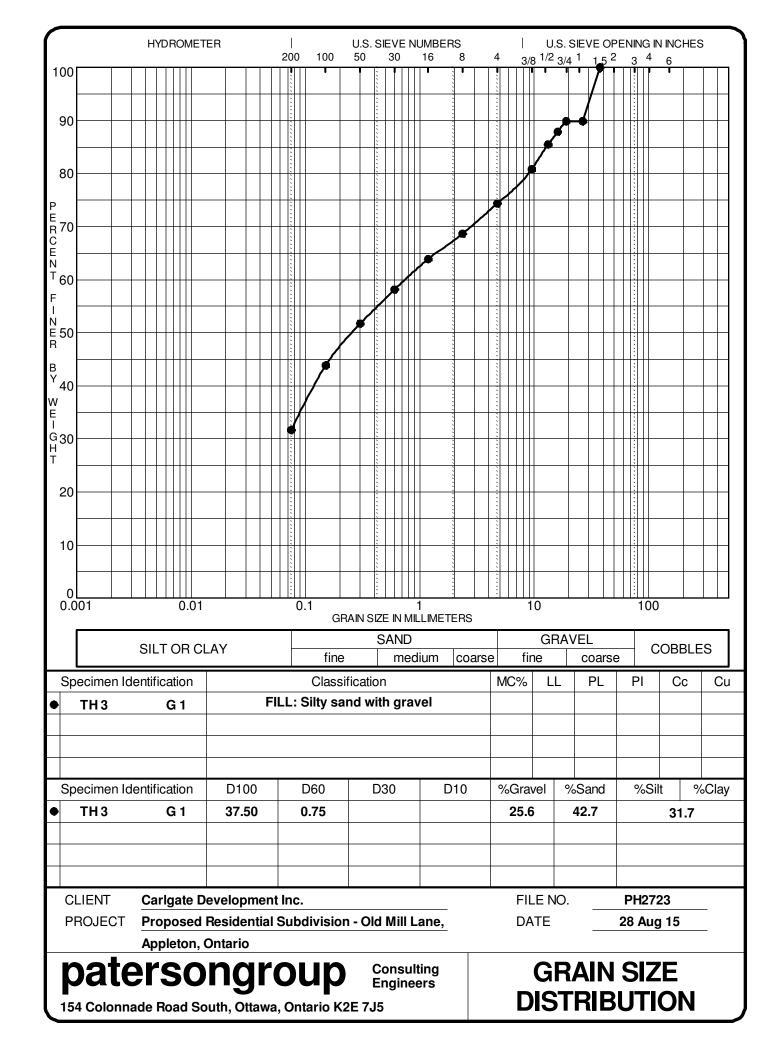
#### STRATA PLOT

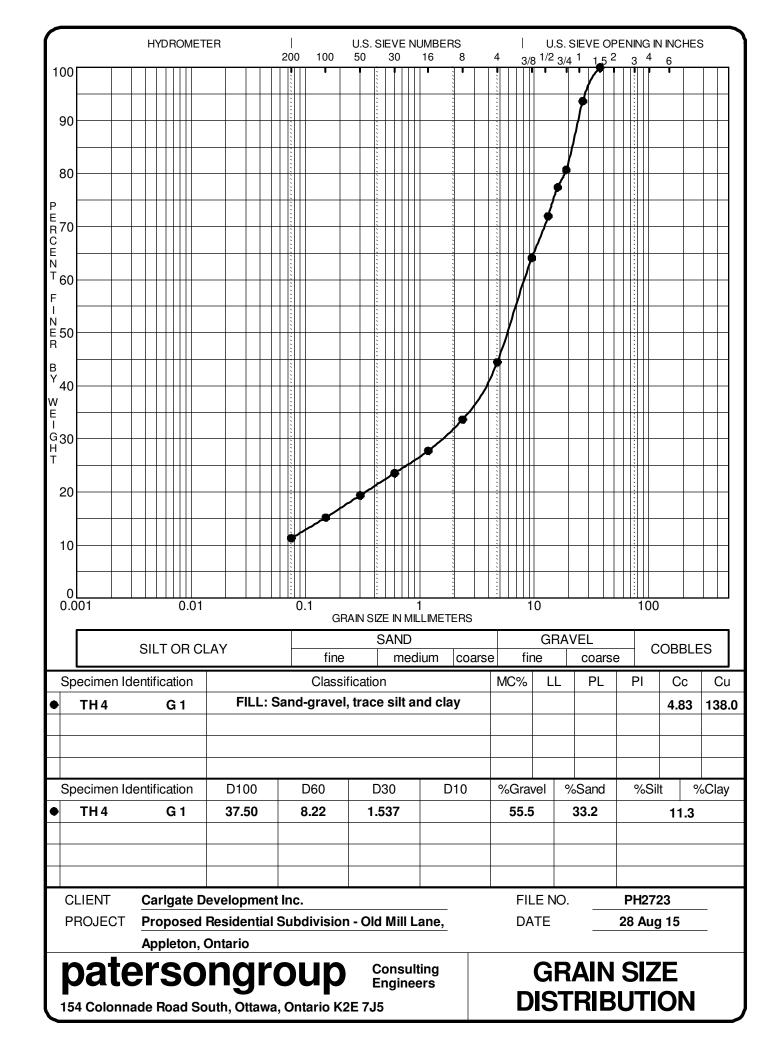


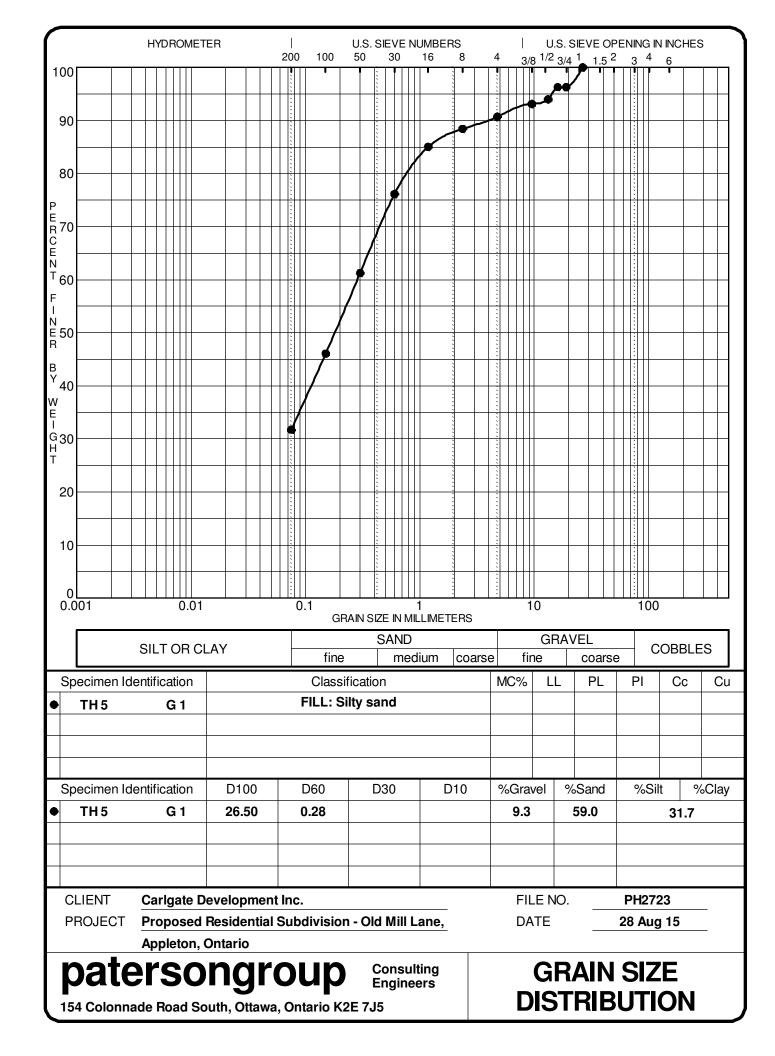
#### MONITORING WELL AND PIEZOMETER CONSTRUCTION













### **Appendix 2**

- MECP Water Well Records for Test Wells TW 1 to TW 3
- MECP Water Well Records for Existing Neighbouring Wells

Ontario	Ministry of the Environment	w <b>Tag#: A187</b> A187038	038 Below)	Regulation 903 Ontario	Well Record
Measurements record	~			Pag	
Well Owner's Infor	mation Last Name / Organization Cangale	Development Inc.	E-mail Address		Well Constructed by Well Owner
Mailing Address (Street	Number/Name)	Municipality Carleton F	Province ON	K7C 3P3	ie No. (Inc. area coda)
Well Location Address of Well Location	or (Street Number/Name) Old Mill Lane		(lississippi Miils	Lot Pfl_4 Conces	
County/District/Municip	ality	City/Town/Village Appleton		Province Ontario	Postal Code
VTM Coordinates Zone	Easting Northing 5003	Municipal Plan and S 662 Plan 288	ublot Number	Other 1.01.7	
Overburden and Bed	rock Materials/Abandonment Se				Depth (mag)
General Colour	Most Common Material	Other Materials	Gen	eral Description	From To
Grev & Brown	Limestone	• ; .	-		4 85
	- Limestone	Sel ons process			65 71'
	-010	//0	1 - 0	T- 4017 1	70.4
* RP27R9	884 10-Fts LT	54-/ KP26K	06 18 Pa	rts 4,9,17,18	4 08 18
		51 51 3			
	I BY WELL #		Sant Constitution of the	THE STATE OF THE S	Sacrem Johan Joh
Depth Set at (m/h)	Annular Space Type of Sealant Used	Volume Placed			n Recovery
From To	(Material and Type)	(11/102)	☐ Clear and sand	Time Water L Not tested (min) (min	evel Time Water Level (min) (min)
			If pumping discorting	Contlet	38.04 37.5
			_   X	1 44.31	35.5
			Pump intake set at	(m <b>Q)</b> 2 31-30	36.5
				<u> </u>	36.2
Method of Cor		Well Use	Pumping rate (Vinin		7 4 36.2
Cable Tool Rotary (Coriventional)	☐ Diamond ☐ Public ☐ Letting ☐ Domestic	☐ Commercial ☐ Not use ☐ Municipal: ☐ Dewate	Duration of pumpin	9	
Rotary (Roverse)	☐ Driving ☐ Livestock	☐ Test Hole ☐ Monitor		As a complete (m.th)	70 000
☐ Borfrig	☐ Digging ☐ Irrigation ☐ Industrial		E 46-37:5	4.7.	000
Other, specify	Other, specify		If flowing give rate	Virtin / GPM)	- VIII
	Struction Record Casing OR Material Wall Dep	oth (m/fi) Water Supply	Recommended pur	np depth (msp) 20	
Diameter (Galvanize	d Fibreglass, Thickness From		el   80	25	7.5 <sub>25</sub> 36.2
AVA Steel	1884	28 🗀 Recharge Well	Recommended pur (Varia / SCH)	np rate 30	7∈5 : <sub>30</sub> : 3 <b>6.2</b>
/ Open	Hôle 200	☐ Dewatering We		40 3	7.5 40 36.2
6	as a design and the second as a second	Monitoring Hole	20 at 1		7-5 - <sub>50°</sub> 3 <b>6</b> :2·
		(Construction)	Disinfected?	60 3	751 60 38 21
		Abandoned, Insufficient Sup	ply (25 124 22 4 24 5 4 5 4 5 4	Map of Well Locations	esta herrialinatus
Outside	onstruction Record - Screen Department	th (m/tt) Water Quality	Please provide a ma	ap below following instructions on t	
	varized, Steel) Slot No.	To Abandoned, of	ier,	200	Chia
			-  -	(mara)	42.5
		Other, specify			4
	Water Details			[#WT]	E#
	Kind of Water, Fresh Maleste	d Depth (m/ft) Diam		Oc4 100	NE SOL
Water found at Denth	☐ Other, specify Kind of Water: ☐ Fresh ☐ Unleste	d g' 20' 93/	(pr	<b>1</b>	#
(m/ft) ☐Gas	Other, specify	20 71 4"	<del></del>	0.5KM	横
	Kind of Water: Fresh Uniteste	ed 29	ll	₩.	/ ବ
	Other, specify	ian information ( )	₩ KPP	E STREET	
Business Name of Well	Contractor	Well Contractor's Licence	No.	· · ·	(
Air Rock Drillin		Multigationd	Comments: 1/2 HP 1/	O GPM SET (0,60 FT.	`
Province Pr	ostal Code Business E-mail A	ock@sympatico.ca	TEST	WELL OF	
			I información		inistry Use Only
5138382,170. <sub> </sub>	Nemo of Well Technician المعالمة المعا	ny.,	Date Date	2015 NOVE D 24	- TOTORT
Well Technician's Licence	No. Signature of Technician and/or		30   \ \ \ \ \ \ \ \ \ \ \ \ \ \ \ \ \ \	2015 06 22	
1508F (2007/12) 6 Oliver	n's Printer for Ontario. 2007	Y Y Y Y M M C	الخائد حجيا الكلا	Y Y M M D D Receive	<u> </u>

### CERTIFICATE OF WELL COMPLIANCE

	TIK ROCK JAKILL ING CITY DO HEREBY CI	ERTIFIY that I am
	licensed to drill wells in the Province of Ontario, and that I have sup	
	a well on the property of (Name of Landowner)	
	CARLGATE DEVELOPMENT	INC.
	(Legal Description, Lot, Conc. Plan No.) in the Geographical Town in the County of LANAL	PPLETON
	in the County of LANARK  PIL #4 CON 10 PLAN 288	ISHIP OF MISSIBSIPPI MILL (RAMSAY)
	CERTIFY FURTHER that I am aware of the well divin	07
	installations in the Province of Ontario and the stand of	nent governing well
RP27R98	agreement and hydrogeological report applicable to this site and City 84 Parts 1-64/RP26R2678 Parts A 2 17 18	Standards.
:	AND DO HEREBY CERTIFIY THAT the said well has been dri (cement or bentonite) as applicable and constructed in strict c standards required.	illed, cased, grouted
	A = 41D	omormity with the
	Signed this Oans day of June	2015
	(Well Driller/Company) Air Rock Drilli	ing Co. Ltd.
	(wen Dimercompany) Kenny Desaul niers	3
	The Engineer on behalf of the land	
	The Engineer on behalf of the landowner set out above Certifies that he the well and it was constructed in accordance with the specifications report and the Hydrogeological Report with records.	ne/she has inspected in O.Reg 903, this
	report and the Hydrogeological Report with regards to casing le requirements.	ngth and grouting
	Signed this day of	
•		
(	(Engineer)	
· 1	Please fax - 613-838-3277	TEST WELL 1 053
		TAG# A187038
		2015232

Ontario	Ministry of the Environment	W Tag#: A1870:		Well Record
Measurements recorded		74107433		Page of
Well Owner's Inform First Name		Development Inc.	E-mail Address	☐ Well Constructed
Maiking Address (Street Ni BOX 44		Municipality Carleton Place	Province Postel Coc	by Well Owner
Well Location		TownshipmsayiMis	sissippi Mills Lot P/L	Cancession
County/District/Municipalit	energie, restaurent augent in inner	City/Town/Village Appleton	an allaga proprio en se sal callada plan en sedi	Province Postal Code Ontario
UTM Coordinates Zone , E	asting Northing	Municipal Plan and Subto	ot Number	Other Lot 7
		alling Record (see instructions on the		Donth (m/9)
General Colour N	fost Common Material	Other Materials Stones	General Description	ri From To
Grey & Brown	A dimestone			3 / 80 /
Grey-& Brown	Limestone			60 64 7
Grey & Brown	ap escapedimestone a -			64 70
	Λ .	1.	0 1	
# RP278988	84 arts 1204	F/RP26 R267	8 GRS 49	17.189-28 8
		7		
	ST WELL	#d Of	<u>`</u> 3	
	Annular Space		Results of V	
Depth Set at (mgt)	Type of Sealant Used (Meterial and Type) Neglicomesticom	Volume Placed	☐ Clear and sand free ☐ Cither specify Not test	
20	A CONCURSION OF THE PROPERTY O	at and the first har the first throught	If pumping discontinued, give reason	Sauc Survey Survey Survey
				Level 2757
			Pump intake set at (mg/lip	29.9 29.8
			and the second second second	3 -30 3 298
Method of Consti		Well-Use	Pumping rate (Umin / CPID)	28.5°
☐ Cable Tool ☐ Rotary (Conventional) :: [	☐ Diamond ☐ Public ☐ Jetting ☐ Domostic	☐ Commercial ☐ Not used ☐ Municipal ☐ Dewlatering	Ouration of pumping	29:5
	☐ Driving ☐ Livestock ☐ Digging ☐ Imgation	☐ Test Hole ☐ Monitoring ☐ Cooling & Air Conditioning	Final water level end of pumpling (m)	30.4
Air percussion	industrial Other, specify		30.5	4 3 15 10 30 5 1 15 29.5
Other, specifyConstr	uction Record Casing	2 Status of Wella	If flowing give rate (Vmin / GPM)	20-5-4
Inside Open Hole OF	Material Wal Dept	h (mt) Water Supply	Recommended pump depth (n@)	20 20
	tic Steel) (cm/m) Hom	To Replacement Well Test Hole	Recommended pump rate	25 25
	第4年 100 1887 +26	28 Recharge Well Dewatering Well	(Umin / 65 W)	30 30
Open Ho		Observation and/or Monitoring Fiole	Well production (l/mln / CPM)	40 40
		Atteration (Construction)	Disinfected?	50 50
		Abandoned.	DAS os □ No	60 4
Contract 11 11 11	. Pri and a street Wind A	Insufficient Supply  Abandoned, Poor	Map of Ma	Well-Location
Outside Materia Diameter (Plasso, College)	CIAFNA	h (m/ft) Water Quality Abandoned, other,	The second of the second control of the seco	is a second of the second
taring's		specify	[-7-3	is law
		Other, specify	110	0-3KW/0-
	Vater Details	Hole Diameter	TW3) 1	1 -17
Water found-at Depth Kin	d of Water: Fresh Untested			Lift Muss 1
(m@) ∐Gas ∐	Other, specify	-1/ -2/		11000
64 (m@ Ges [		20' 70' 6"	[ (TWI)	To.
_ ' +	d of Water. Fresh Untested			
(m/fi) ☐Gas ☐		in Information	100.	-0
Business Name of Well Co Air Rock Drilling		Well Contractor's Licence No.	APPLES	(REEN /
Busing Co. Principle of P		MuriRipsinin on d	Commonts 1/2 HP - 10 GPM SET	
Province Posts	Business E-mail Ad	深登sympatico.ca	TEST WEIL Well owner's Date Package Delive	# 2 0 t 3
Bus Telephone No. Inc. srea	code) Name of Well Technician / Hanna, Jerem		linormation 2015	6 24 Audit Noz 191503
	1 1 1 /		defivered Pate Work Complete	
weil rechnician's Licence No.	Signature of Technician and/or Co	ontractor Date Swift Mod 30		D D Received
OSORE MODIFICAL CONSENSE P	Printer for Contain 2007	Belalataria Acass	1 m 1 m 1 m 1 m 1 m 1 m	

### CERTIFICATE OF WELL COMPLIANCE

AIR ROCK DRILL ING COLD DO HEREBY CERTIFIY that I am
licensed to drill wells in the Province of Ontario, and that I have supervised the drilling of
a well on the property of (Name of Landowner)
CARLGATE DEVELOPMENT INC.
(Legal Description, Lot Conc. Plan No.) in the C.
(Legal Description, Lot, Conc. Plan No.) in the Geographical Township of MISIESIPPI MILL PIL #4 CON 10 DIAN 388
CERTIFY FURTHER that I am experience of the will it is
recommendations and regulations of the Ministry of the Environment governing well installations in the Province of Ontario, and the standard in the Province of Ontario, and the standard in the Province of Ontario and O
agreement and hydrogeological scientific and the standards specified in any subdivision
AND DO HEREBY CERTIFIC THAT the said 4,9,17, 189 28 *
(cement or bentonite) as applicable and constructed in strict conformity with the
Signed this 23 RD day of JUNE 305
Van S
(Well Driller/Company) Kenny Desaul niers
Kenny Desaulniers
The Engineer on behalf of the landowner set out of
The Engineer on behalf of the landowner set out above Certifies that he/she has inspected the well and it was constructed in accordance with the specifications in O.Reg 903, this report and the Hydrogeological Report with regards to accordance in O.Reg 903, this
report and the Hydrogeological Report with regards to casing length and grouting requirements.
Signed this day of
(Engineer)
Please fax - 613-838-3277 TEST WELL* 2 04-3
Please fax - 613-838-3277 EST WELL & OF 3

2015233

Ontario Ministry of the Environment	Tag#: A18704	t Belaw)	Regulation 903 Ontario		
Measurements recorded in: Metric Vimperial	ay ma co-constate transfer a constant accombine	NZ. 10 31. 15 15 14.	Pag		_
Well Owner's Information  First Name   Last Name / Organization		E-mall Address	is a managar	☐ Well Construct	غنث امط
100 100 miles (100 mil	Development Inc.			- by Well Owner	F
Malling Address (Street Number/Name) Box 44	Municipality Carleton Pla	Province Ce ON	Postal Code Telephon	e No. (inc. aree cod	°)
Well Location				307500088970	
Address of Well Location (Street Number/Name)	Township Ramsay/Mis	eiseinni Mille	Lot Concess		_
County/District/Municipality	City/Town/Village	Allertin transfer state of the sail	Province	Postal Code	
w Lanarky roses ky wy the first with the	Appleton	-100	Ontario		1
UTM Coordinates   Zone   Easting   Northing   NAD   8   3   1185   411297   50036	Municipal Plan and Sublo	ot Number	Other Lot 7		
Overburden and Bedrock Materials/Abandonment Se		back of this form)	1		7
General Colour Most Common Material	Other Materials	Genera	al Description	Depth (m(f) From 16	<u>,                                    </u>
s Sandses 4	bekfill		to control types a concentrate for a	0. / 12.	
Grey&Brownski kuti seestakimestone	ж. м, *		et i jog ovister dag, et i e	12/ 38	
Grey & Brown Limestone	<del>.</del>	,		39 / 60	
Grey & Brown School Limestone	ş •		Maria Mariang and Co	60.' 67.'	_
	. /00 . 0			<u> </u>	
* K1278 9884 Pers 1-12	+/R126K267	8 Ports 4	9,17,1800	8 *	
TERY MEN & D	<u> </u>	Traverselle in the		G	_
Depth Set at (n Type of Sealant Osed	Volume Placed	After test of well yield, w	esults of Well Yield Testin rater was: Draw Down	Recovery	
From To: (Material and Type)	(m <b>/E</b> )	☐ Clear and sand fre ☐ Other, specify	Time Water Le		vei·
	Land Control and a second of the second section of the second sec	If pumping discontinued	The contract of the contract o		
		V	1 21	2 34 20	<u> </u>
		Pump intake set et (m	2 21	40 :: 25 - 5 > 19	<u>:</u>
		50 Kg	21	4) 35 39	5.
The state of the s	Well-Use	Pumping rate (Vinin / C		e ta sug	21.
☐ Cable Tool ☐ Diemond ☐ Rubito ☐ Rotary (Conventional). ☐ Jetting ☐ Rotary	☐ Commercial ☐ Not used ☐ Municipal ☐ Dewatering	Duration of pumping	Parameter and the Parameter State of the Para	8 5 19	STEET
☐ Rotary (Reverse) ☐ Driving ☐ Livestock ☐ Boring ☐ Digging ☐ Imagetteri	☐ Test Hote ☐ Monitoring ☐ Cooling & Air Conditioning	Tins + 0 m			<u> 7.                                    </u>
Air percussion	Cooling a 757 Containering	10 co. 22/2	25 1-12 - 2-12 -		
Other, specify Other, specify	Sa casa-secretaria de maioria de carrier anti-se d	If flowing give rate (Vimi	in / GPM)	√4 -154 · · · · · · · · · · · · · · · · · · ·	
Inside Coen Hole OR Majorial Wall Depti	Status of Well:	Recommended pump	depth (ndD):	10200 ±100- <b>19</b>	_
Diameter (Galvantzed; Fibreglass, Thickness (cm/g) Concrete, Plastic, Steel) (cm/g) From	To Replacement Well	50	25 2.22		.4
6/4 Steel - 1981 - 424	211 Recharge Well	Recommended nump	30: 1: <b>22</b>	30 - 19	, <b>4</b> .,
∠ a SoperiHole v a 20%	Dewatering (Well Dewater)	Well production (Vmin.)	(30 j.22	s 40° ) 12 18	24
	Monitoring Hole  Alteration	11 <b>第20 第</b> 第 第 1		第2505 扩张48	<b>14</b> (\$
	(Construction)	Disinfected?	60 ***22	60059748	45
Construction Record - Screen	Insufficient Supply  Abandoned, Poor	KERATURA DA	Map of Well Location	93497999 AK	<u>.</u>
Diameter State of State of State No.	(m/ft) Water Quality	Please provide a map b	pelow following instructions on th	e back.	
(cm/n) (Plastic, Ga.vanized, Steel) From	To Specify			/ / M	
	Other, specify			7 /105	;
		TW3	1-0.7K1	w Tr	Ţ
Mator Dotalls	<del> </del>	<u> </u>	,	→ ¥.	٦
Water found at Depth Kind of Water. □ Fresh Wintested	From To (cm/in)	]		3.0	بـ
Walter found at Dopth Kind of Water: Fresh Adutested	21/93/4	akm	(50)	7	₹
(mg) ☐ Gas ☐ Other, specify Water found at Depth Kind of Water: ☐ Fresh ☐ Untested	24 - 67 L"	• 1		#	^
(m/ft) □Gas □Other, specify		→		<b>1</b>	7
Yell Contractor and Well Technicia		A 00.			2
Business Name of Well Contractor  Air-Rock-Drillings Contribution (Control of Contribution)	Well Contractor's Licence No.     Diametrical at 1418	AYYE	ESTREE	1	
Business (Street House) Brand 1 x	Murei 22 Mond	Comments:	SH SET WENT		
	Imas	TEST NE	PM SET 00 SO FT.	3	
Province Postal Code Business E-mail Add	ress K@sympatico.ca *- Dividing	Well owners Date Pa	ckage Delivered Mil	istry Use Only	<u></u>
Bus Telephone No. (nc. area code). Name of Well Technician (1.158382-170)	ast Name, First Name)		115 TO 6004 AUGUNG	Z19149	0
Well Technician's Licence No. Signature of Technician and/or Co	•	Xres Date We	ork Completed		-
173632 Kringe	9 G M M Y Y Y Y		Y Y M M D D Received		<u></u>
0506E (2007/12)	Ministras Come				

### CERTIFICATE OF WELL COMPLIANCE

	AIR ROCK DRILL ING COLD DO HEREBY CERTIFIY that I am	٠.
	licensed to drill wells in the Province of Ontario, and that I have supervised the drilling of	
	a well on the property of (Name of Landowner)	
	CARLGATE DEVELOPMENT INC.	
	CERTIFY FURTHER that, I am aware of the well drilling requirements, the guidelines,	MILL
KP27R98	installations in the Province of Ontario, and the standards specified in any subdivision agreement and hydrogeological report applicable to this site and City Standards.  884 Parts - 184 RPARABOTE For Standards.  AND DO HEREBY CERTIFIY THAT the said well has been drilled, cased, grouted (cement or bentonite) as applicable and constructed in strict conformity with the standards required.	•
	Signed this 23KD day of JUNE . 2015	
·	(Well Driller/Company) Kenny Desaul niers	
	The Engineer on behalf of the landowner set out above Certifies that he/she has inspected the well and it was constructed in accordance with the specifications in O.Reg 903, this report and the Hydrogeological Report with regards to casing length and grouting requirements.	
	Signed this day of	
	(Engineer)	
	(Engineer)	
	Please fax - 613-838-3277 TEST WELL*3	<b>%</b> 3
	TAG# A 187	040
	·	

\$ 3/7/1 ust 35 Nº UTA 18 4 41/1/161610 E 5 R 501012191715 N Elev. 5 R 014215 DEPARALLENT of MINES The Well Drillers Act Basin 215 Department of Mines, Province of Ontario Water Well Record (Appleton) Cost of Well (excluding pump)... **Pumping Test** Pipe and Casing Record Date april 9 Casing diameter (s) . . . 6 //4. Static level. overflows Length(s) of casing(s)...!4 Pumping level . 1/2 feet about Type of screen..... Pumping rate... 1200 golf Length of screen..... Duration of test.....30 me Distance from top of screen to ground level..... Distance from cylinder or bowls to ground level... Is well a gravel-wall type?..... Water Record No. of Feet Water Rises Kind (fresh or mineral)..... Kind of Water Depth(s) to Water Horizon(s) Quality (hard, soft, contains iron, sulphur, etc.) nather soft 43 11 For what purpose(s) is the water to be used?... Dames. How far is well from possible source of contamination?. What is the source of contamination?..... Enclose a copy of any mineral analysis that has been made of water... Well Log Location of Well From To Overburden and Bedrock Record gram below show distances of 0 ft. *J.* ft. well from road and lot line. In-10 43 dicate north by arrow. 43 <u>44</u> HH Situation: Is well on upland, in valley or on hillside?... Drilling Firm. ... ... ... ... ...

Signature of Licensee

FORM 5

3/7/i east

UTM 11814 41/1/16/510 E 19,2 5/010/3/2/010 N Elev. 9 R 0/3/90

2 E



The Well Drillers Act Department of Mines, Province of Ontario

35 Йo AUG 1 1 1952 GEOLOGICAL BRANCH

Lot - 3	Water	<b>W</b> 011	Roce	ard	DEPARTMENT	of MINES
	water	<b>AA C</b> 11	Kec		AMSAY	
Country on Touristanial District	Karak	Township, V	Village, Town	or City. Ray.	near	• • • • • • • •
		Гом	n or City)	appelor	5. Ø	
		s				
Date Completed	(month) (year)	ost or vven (excl	uding pump) 🎜	301.50		• • • • • • • •
(day)	(morphity (year)					
Pipe and Casi	ing Record			umping Test		
Casing diameter (s) 6	~ <u>~</u>	Date A.	ray 6			
Length(s) of casing(s)6.10	<b></b>	Static leve	1500	` 		• • • • • • • • • • • • • • • • • • • •
Type of screen		Pumping 1	evel. 25.6.	•••••		
Length of screen		Pumping r	ate9.00	salpe h	<b></b>	
Distance from top of screen	to ground level	Duration o	of test. 30 m	m		
Is well a gravel-wall type?		Distance fr	rom cylinder o	r bowls to ground	ł level	• • • • • • • •
-		Water Recor	·d	·		
	1 h		<del></del>	5	1	1
Kind (fresh or mineral)	M. Mesor C.	1 2	· · · · · · <u>· ·</u> · · · · · ·	Depth(s) to Water	Kind of Water	No. of Feet Water Rises
Quality (hard, soft, contains	iron, sulphur, etc.)	of we no	un	. Horizon(s)		
Appearance (clear, cloudy, c	coloured)	Juan C		61.68		46
For what purpose(s) is the v	vater to be used?	rouse				
How far is well from possibl	e source of contamination	on?		-		
What is the source of contain				1 1 1 1 1	nonto	*
Enclose a copy of any miner	al analysis that has bee	n made of water		·		
	Well Log			J.n	ation of Wel	1 r
Overburden and	l Bedrock Record	Fron	n To	/400	ation of Wei	4
Jandey wan		0 ft	. 3.ft.		pelow show dis	T
Shall			5		oad and lot li	ne. In-
from Aaro	lations.	5	67	dicate north	by arrow.	rik
				A.		
				The	The	pad o
				2		See
				# P	Wifean	Ovel
				27	activity	
				)	in the	liker.
				( K 4 %)	to falle	
				Last	14	
				\	المورا	1
					المعود /	
				}	/- <b>J</b> r	
					M	
			2	<b>/s</b>	' <b>1</b>	
Situation: Is well on uplane	d, in valley, or on hillsi	de?ufl	and			
Drilling Firm	, // was	<del> </del>				
Address Mew	how Ext		/			
Name of Driller		hie	Address	Lanach		
Date			Licence N			<i>[</i>
		literplace	<i>p</i>	Jame	o Cross	ne
Form 5	Kar	wwy	~ <b>~</b> .	Signature o	t Licensee	
	1					

UIM /18 41/1/15 215 E

C 09 1/R 30 10 13 13 10 10 N

Elev. 09 1/R 30 13 19 15

Basin 25



GROUND WATER BRANCH

35 1 1958

ONTARIO WATER
RESOURCES COMMISSION

The Water-well Drillers Act, 1954

Department of Mines

### Water-Well Record

County or Territorial District	Lanark	Town	nship, Village, Town or	City Karr	wit
			in Village, Town or C	City) 20 le lor	***************************************
			8		***************************************
(day)	(month)	(year)			-
Pipe and Casing				Pumping Test	
Casing diameter(s)  Length(s) 23	••••••	•••••	Static level	·····	**********************
Length(s)			Pumping rate	gast.	par ho
Type of screen			Pumping level	ny.	
Length of screen			Duration of test		•••••
Well Log				Water Record	
Overburden and Bedrock Record	From ft.	To ft.	Depth(s) at which water(s) found	No. of feet water rises	Kind of wate (fresh, salty or sulphur)
Sand Lour	1	4'	46'	32	A. 1. 2. 4
My Cince Con	4	20	,		
		20			
For what purpose(s) is the water	to be used?	1			ander ?
tual				cation of Well	15. 15. 16.
Is water clear or cloudy?	lean			show distances of . Indicate north	
Is well on upland, in valley, or on				2	
Drilling firm	Jua Br	7		10X	
Address Sana	ZiR.	····		16,	Pridge
	**************************************	•••••	_	01	\
Name of Driller	Illight as Red	<i></i>	A	T. A	•
Address		•••••		50	$\sim$
Licence Number / 6 7 7		••••••		U BORN	•
I certify that the f			7	X Commence of the Commence of	2
statements of fact					
Date 7 6 May Ceca Sig	nature of Licensee	•			5
orm 5					<b>*</b>
va mae. V			and the second second		> > c c q

The Appendix of the Appendix o	2 31	17/i east	4		
UTM / 18 4 / 1 / 1510 10 E	* 60 *		_3	5 Nº	2129,
19 R 501013141010 N			RECEI	VED	<b>X</b> .
Flev. 9 R 0141017	ONTARIO				4
Tho	Wall Drillars	Act	DEC 21	1	
Basin 25 Department of	of Mines, Provi	nce of Or	GEOLOGICAL	BRANCH	
			the same of the sa	OF MINES	V
Water	Well	Rec	ord		
$\rho$	n see		40.	>	
	Q p	plita	On. O. Lot	Pt. Lot .♣	
	TOTAL (MODE AND ENDINGED AND EN	ng pump).			
Pipe and Casing Record			Pumping Test		
Casing diameter(s)	Date				
Length(s) of casing(s)	1				
Length of screen					
Type of screen	1				
Type of pump  Capacity of pump	<b>!</b>				
Depth of pump setting					
			Political		
_	Water Record				
Kind (fresh or mineral)	<b>7.</b>		Depth(s) to Water Horizon(s)	Kind of Water	No. of Fe Water Ris
ea .					24
Appearance (clear, cloudy, coloured)	"				-9/-
For what purpose(s) is the water to be used?	<b>*****</b>	<del></del>	• • •		
How far is well from possible source of contaminatio	n?	• • • • • • • • • • •			
What is source of contamination?					
Enclose a copy of any mineral analysis that has been	n made of water.				
Well Log		1			·
Drift and Bedrock Record	From	To	Loca	tion of Well	
	O ft.	ft.	In diagram below from road and lo	w show distar	nces of wel
_			from road and 10	ine	
loam	4				
amisting	53 /				
				. 1	01 %
				150	HPY"
				2001	
	•			300	biels
					1
			•		
	· ·				
			<u> </u>		
Situation: Is well on upland, in valley, or on hillsi	der			• • • • • • • • • • • • • • • • • • • •	
Drilling Firm					
Address		· · · · · · · · · · · ·	• • • • • • • • • • • • • • • • • • • •		

Recorded by Address

Date Licence Number

1	4	` <u> </u>
UT	18	12 4111141010 E
		50101314115N
	. 0 in	ا س ، س ا



OEP ARTMENT 35 AND 2189

OCT - 2 1951

Elev. 9 12 014:015

Basin 25

The Well Drillers Act
Department of Mines, Province of Ontario

### Water Well Record

vvater v	/ V C 1 1 .	Kec	oru		
Comment Tomismin Dismin Lawrench	Township, Vill	age, Town	on City. K. a.r.	nsuj.	
	$\Gamma$ own	or City)	specta	·	• • • • • • • • •
	s. 🔑	pplit	F	• • • • • • • • • • • • • • • • • • • •	
Date Completed (day) (month) (year)	or wen (excludi	ng pump)			
Pipe and Casing Record			oumping Test		
Casing diameter(s). S. T. Length(s) of casing(s).	Date &c	pt.3.	1.9.51.		
Length(s) of casing(s)	Static level.	.2.9.1	,	• • • • • • • • • • • • • • • • • • • •	
Type of screen	Pumping leve				
Length of screen	Pumping rate	l.Q	Roma.	markey.	
Distance from top of screen to ground level		-			
Is well a gravel-wall type?	Distance fron	ı cylinder o	r bowls to ground	level	• • • • • • • • •
V	Vater Record				
Kind (fresh or mineral)	····· <i>K</i> ······		Depth(s) to Water	Kind of Water	No. of Fee Water Ris
Appearance (clear, cloudy, coloured)				frak	<b>**</b>
For what purpose(s) is the water to be used?	d	• • • • • • • • •			
How far is well from possible source of contamination?.	<0'		-	<del> </del>	
What is the source of contamination?	····	• • • • • • • • •	•		
Enclose a copy of any mineral analysis that has been ma					
	ade of water		•		
Well Log Overburden and Bedrock Record	From	То	Loca	tion of Well	·
	0 ft.	ft.	In diagram b	elow show dista	ances of
Class	-   P	K	<del>-</del>	ad and lot lin	
line Att	8	611	dicate north	by arrow.	
	7	-	12/1	(S)	
			25	M. J. C.	
			35		
			see	00	15%
			over	Z	75
				1-170	1430
				Y	~<
					•
				,	\
			والمعارض والمراوا والمعارض وال	and the control of the second second control of the second second second second second second second second se	<b>y</b> .
Situation: Is well on upland, in valley, or on hillside?.	21-1160	s me			
Drilling Firm. G. Land Carry				• • • • • • • • • • • • •	• • • • • • • •
A 4 4 4 4 4 4 4 4 4 4 4 4 4 4 4 4 4 4 4					
Name of Driller	anovičia a a a a a a a a a a	. Address	Ver		
Date. 3 1951		.Licence N	umber		
FORM 5		./.	جبر راز	Licensee	

317/11/15



MAR 9 1959

ONTARIO WATER

ne Ontario Water Resources Commission Act, 1957RESOURCES COMMISSION

WATER WELL RECORD

Town or City County or District Lanark W. 1/2 of te completed 4 dress Appleton

Casing and Screen Record

Inside diameter of casing.......5" Total length of casing 10. Type of screen......nil Length of screen Depth to top of screen 

Static level 12' Pumping level 12' Duration of test pumping 10 Minutes

Water clear or cloudy at end of test cloudy 

**Pumping Test** 

with pumping level of \_\_\_\_\_\_

Well Log

**Water Record** 

Overburden and Bedrock Record	From ft.	To ft.	at which water(s) found	No. of feet water rises	Kind of water (fresh, salty, sulphur)
Overburdem	0 •	6"			_
Limestone	6"	64 •	50 •	<u>38 •</u>	fresh
					_
		-			
					_
				_	

For what purpose(s) is the water to be used?

demestic

Is well on upland, in valley, or on hillside?....

upland

Drilling Firm BLAIR FHILLIPS DRILLING CO. LTD.

.....

Address 1119 Falaise Road, Ottawa 5, Ont.

Licence Number 190

Name of Driller M. Sztepa

Address 90 Grove Ave., Ottawa

Location of Well

In diagram below show distances of well from road and lot line. Indicate north by arrow.

Form 5 15M-58-4149

C55.58

GRANCE BRANCE 317/1 east UTM /18 4/1/151010 E 5 R 5003400The Ontario Water Resources Commission Act RESOURCES COMMISSION Elev. 5 R 0141015 Township, Village, Town or City RAM'SE Bounty & District LAA Date completed **Pumping Test** Casing and Screen Record 22 Static level Inside diameter of casing..... Test-pumping rate Total length of casing Pumping level. Type of screen Duration of test pumping Length of screen Water clear or cloudy at end of test 2 down old ! Depth to top of screen. Recommended pumping rate Diameter of finished hole feet below ground surface with pump setting of. **Water Record** Well Log Depth(s) at Kind of water From (fresh, salty, sulphur) which water(s) Overburden and Bedrock Record found Location of Well For what purpose(s) is the water to be used? In diagram below show distances of well from road and lot line. Indicate north by arrow. Is well on upland, in valley, or on hillside?.... Drilling or Boring Firm Address. Licence Number. Name of Driller or Borer..... (Signature of Licensed Drilling or Boring Contractor) Form 7 15M-60-4138 OWRC COPY

#### MINISTRY OF THE ENVIRONMENT

The Ontario Water Resources Act

ONTARIO		ATER WE		_	MUNICIP.	con.	. j . j	- // <del>-</del> -
OUNTY OR DISTRICT	1. PRINT ONLY IN 2. CHECK 🗵 CORE	RECT BOX WHERE APPLICABLE 1 2 TOWNSHIP, BOROUGH, CITY, TOWN, VILL		03276	BLOCK, TRACT, SURVE	4 15 Q1/ EY_EIC	<u> </u>	22 23 LOT - 3
d A	MACIA	15 mary	B. T	, , , , , , , , , , , , , , , , , , ,	<u> </u>	DATE COMPL	ETED 09	18-53
		10 0 3 5 5 0	RC. ELEVA	TION RC.	BASIN CODE	DAY	III	YM.Z
2   19	10 12	OG OF OVERBURDEN AND BE	25 - 26	30	31			
ENERAL COLOUR	MOST COMMON MATERIAL	OTHER MATERIALS			RAL DESCRIPTION		DEPTH FROM	- FEET
	F. 11						0	2
brown 1	inrestone	£	. 4 %	4		,	2	12
STay	11		5	N - 1 - 1		- ,	12	103
/				14.91				
	· .							
As we so so								
								ļ
								<u> </u>
1) 0002	91111991	raleinst I I lanadanst I						
2 10 14	15 21	51 CASING & OPEN H	OLE RECOR	SIZI	54 E(S) OF OPENING	65 31-33 DIAMET	ER 34-38	75 LENGTH
	R RECORD	51 CASING & OPEN H	DEPTH - F	EET H	OT NO.)		INCHES DEPTH TO TOP	41-4
	RESH 3 SULPHUR 14	INCHES INCHES	FROM	70 25 S	<b>.</b>		OF SCREEN	FEE
	RESH 3 SULPHUR 19	GALVANIZED  GONCRETE  GOPEN HOLE	0 :	61		IG & SEAL	ING RECO	ORD
20-23 1 D FF	RESH 3 SULPHUR 24	17-18 1 STEEL 19 2 GALVANIZED		FROM		MATERIAL AND		ENT GROUT. ACKER, ETC
25-28 1  FF	RESH 3 SULPHUR 29 ALTY 4 MINERAL	3 GONCRETE 4 OPEN HOLE 24-25 1 STEEL 26		0/03 6	10-13 14-17 18-21 22-25	Cutti	1758	
30-33 1 [] FF	RESH 3 SULPHUR 34	BO 2 ☐ GALVANIZED 3 ☐ CONCRETE		/-	28-29 30-33 80	CETTION		
2 SA	ALTY 4 MINERAL 10 PUMPING RA	TE 11-14 DURATION OF PUMPING			LOCATION	OF WELL		
	BAILER OOI	6 GPM 00 15-16 30 15-16 30 15-16 15 15-16 15 15-16 15 15-16	17-18 MINS.		LOW SHOW DISTANC			AND.
LEVEL	END OF WATER PUMPING	LEVELS DURING 2 TRECOVERY S   30 MINUTES   45 MINUTES   60 MIN	IUTES	LOT LINE. II	NDICATE NORTH BY	ARROW.	, 1	Ŋ.
015	35 FEET 035°F	28 29-31 32-34 EET 035 FEET FEET	35-37 FEET	200	bridge			T
IF FLOWING. GIVE RATE  RECOMMENDED PUMP TO	38-41 PUMP INTAK		.OUDY			#=		
I CHALLOW E	YPE RECOMMEND PUMP SETTING	ED 43-45 RECOMMENDED PUMPING RATE O//5	46-49 GPM.		,			
50-53	00,8. gpm./ft. sf	PECIFIC CAPACITY			الموار وي	200	9	
FINAL STATUS	WATER SUPPLY OBSERVATION W			1	11.53.00	N		
OF WELL	3 TEST HOLE 4 RECHARGE WELL				Mississ 1981 RIVET	V.	70'	
WATER	DOMESTIC  STOCK  IRRIGATION	5 ☐ COMMERCIAL 6 ☐ MUNICIPAL 7 ☐ PUBLIC SUPPLY				•	3	
USE 01	4   INDUSTRIAL   OTHER	8 COOLING OR AIR CONDITIONING 9 NOT USED						
57	1 CABLE TOOL	6   BORING			/			
METHOD OF	2 ROTARY (CONVE 3 ROTARY (REVERS				[			
DRILLING	AIR PERCUSSION			ERS REMARKS:				
NAME OF WELL CON		Hins Co.		ATA 58 OURCE	1119	O I C	373	63
ADDRESS R. I	p#1 Ta	per OnT.	jo ji	ATE OF INSPECTION	INSPECTOR	K		
NAME OF DRILLER C	OR BORER	LICENCE NUMB	ER BOOK	EMARKS:		1 % 8		n 1/

WI

FORM 7 07-091

MINISTRY OF THE ENVIRONMENT COPY

MINISTRY OF THE ENVIRONMENT The Ontario Water Resources Act 311/10 WELL RECOR 350.12 3563**339** 2. CHECK 🗵 CORRECT BOX WHERE APPLICABLE TRACT, SURVEY, ETC COUNTY OR DISTRICT TOWNSHIP, BOROUGH, CITY, TOWN, VILLAGE ¥ 003 10 Lanark Ramsey X DATE COMPLETED мо. 🖸 5 DAY B YR. 73 Ave. Ottawa. Ontario. Grandaur 1251 الجيا 0420 LOG OF OVERBURDEN AND BEDROCK MATERIALS (SEE INSTRUCTIONS) DEPTH - FEET MOST COMMON MATERIAL GENERAL DESCRIPTION OTHER MATERIALS GENERAL COLOUR 0 1 sand gravel packed arey 65 hard limestone 100.04 122.81 1 1 100.6552/15[ ] ] ] ] ] ] **3** 32 SIZE(S) OF OPENING (41) (51) **CASING & OPEN HOLE RECORD WATER RECORD** WATER FOUND AT - FEET KIND OF WATER MATERIAL DEPTH TO TOP OF SCREEN FRESH 3 SULPHUR 2 SALTY 4 MINERAL 00 27 64 19 0 0625 2 GALVANIZED
3 CONCRETE 00 64 15-18 1 FRESH 3 SULPHUR
2 SALTY 4 MINERAL PLUGGING & 61 SEALING RECORD 25 65 STEEL ¹ ☐ FRESH 3 ☐ SULPHUR FROM 2 GALVANIZED 2 SALTY 4 MINERAL 3 CONCRETE **ง** □ รบเคยบล ■ ☐ OPEN HOLE FRESH 1 🗆 27-30 18-21 1 🗌 STEEL 2 SALTY 4 MINERAL 2 ☐ GALVANIZED 3 CONCRETE 1 🗆 FRESH 3 🖂 SULPHUR 26-29 4 | MINERAL 2 SALTY 4 OPEN HOLI LOCATION OF WELL 15-16 HOURS 00 12 00 17-18 MINS JA PUMP 2 🗌 BAILER WATER LEVEL END OF PUMPING 22-24 IN DIAGRAM BELOW SHOW DISTANCES OF WELL FROM ROAD AND 1 DUMPING WATER LEVELS DURING LOT LINE. INDICATE NORTH BY ARROW APPLETON 2 | RECOVERY 15 MINUTES 26-28 30 MINUTES FEET 045 045 0 15 2 CLOUDY 1 🙀 CLEAR RECOMMENDED PUMP TYPE RECOMMENDED RECOMMENDED PUMP SETTING 50 FEET RATE OOO S ☐ SHALLOW ☐ DEEP 000, WATER SUPPLY
OBSERVATION WELL \$ ABANDONED, INSUFFICIENT SUPPLY FINAL ▲ □ ABANDONED, POOR QUALITY **STATUS** 7 UNFINISHED 3 TEST HOLE OF WELL 4 | RECHARGE WELL 1 E DOMESTIC S COMMERCIAL ■ MUNICIPAL STOCK **WATER** IRRIGATION
INDUSTRIAL 7 D PUBLIC SUPPLY COOLING OR AIR CONDITIONING

NOT USED USE INDUSTRIAL □ OTHER 10 BORING
DIAMOND
JETTING 1 CABLE TOOL **METHOD** 2 ROTARY (CONVENTIONAL)
3 ROTARY (REVERSE) 4 | ROTARY (AIR) ■ □ DRIVING **DRILLING** S AIR PERCUSSION NAME OF WELL CONTRACTOR LICENCE NUMBER OFFICE USE ONLY 140673 Capital Water Supply Ltd. Row 490 Stittsville, Onterio LICENCE NUMBER REMARKS Lenny DAY 10 \_ MO. \_ 07-091 FORM 7

#### MINISTRY OF THE ENVIRONMENT The Ontario Water Resources Act L RECORD 3503366 1. PRINT ONLY IN SPACES PROVIDED 3.5012 CON 2. CHECK S CORRECT BOX WHERE APPLICABLE Ramsey 600 Lanark 2 0395 LOG OF OVERBURDEN AND BEDROCK MATERIALS (SEE INSTRUCTIONS) DEPTH - FEET GENERAL COLOUR OTHER MATERIALS GENERAL DESCRIPTION Kill 0 2 Lime stone 2 64 SIZE(S) OF OPENING (SLOT NO.) (51) CASING & OPEN HOLE RECORD WATER RECORD SCREEN TER FOUND AT - FEET FROM 1 FRESH 3 SULPHUR 2 SALTY 4 MINERAL 2 GALVANIZED 0 0022 1 FRESH 3 SULPHUR 2 SALTY 4 MINERAL 61 **PLUGGING & SEALING RECORD** 4 OPEN HOLE DEPTH SET AT - FEET (CEMENT GROUT, LEAD PACKER, ETC.) 1 STEEL 1 \_ FRESH 2 GALVANIZED 3 CONCRETE 2 SALTY 4 MINERAL 1 FRESH 3 SULPHUR 2 SALTY 4 MINERAL 4 OPEN HOLE 27 20 1 D STEEL 1 | FRESH 3 | SULPHUR 2 | SALTY 4 | MINERAL 3 CONCRETE LOCATION OF WELL 0020 2 🗌 BAILER IN DIAGRAM BELOW SHOW DISTANCES OF WELL FROM ROAD AND LOT LINE. INDICATE NORTH BY ARROW. WATER LEVEL END OF PUMPING PUMPING RECOVERY WATER LEVELS DURING 30 MINUTES FEET 030 FEET PUMP SETTING O 4/5 ☐ SHALLOW 💋 DEEP OO & . GPM. / FT. SPECIFIC CAPACITY Migs 1991PF WATER SUPPLY 5 ABANDONED, INSUFFICIENT SUPPLY FINAL OBSERVATION WELL 6 ABANDONED, POOR QUALITY **STATUS** TEST HOLE RECHARGE WELL 7 UNFINISHED OF WELL 4 🗆 1 A DOMESTIC 5 COMMERCIAL GR 11403 2 🗆 STOCK IRRIGATION 6 | MUNICIPAL WATER PUBLIC SUPPLY USE O 4 🗆 INDUSTRIAL 8 COOLING OR AIR CONDITIONING 9 NOT USED ☐ OTHER 6 D BORING 7 DIAMOND **METHOD** ROTARY (CONVENTIONAL) ROTARY (REVERSE) DRILLING ROTARY (AIR) 5 AIR PERCUSSION OFFICE USE ONLY Air-Rock Drilling Co 1119 R.R. #2 Jasper OnT WI

FORM 7

07-091

NAME OF WELL CONTRACTOR

ADDRESS

NAME OF DELLER OR BORER

NAME OF DELLER OR BORER

NAME OF DELLER OR BORER

SIGNATURE OF CONTRACTOR

SIGNATURE OF CONTRACTOR

DAY O MO. 12 YR. 23

DATA SOURCE SB CONTRACTOR 59-62 DATE RECEIVED 63-68 80 DATE OF INSPECTOR 28 C T 74 INS

OWNER (SURN	AME FIRSTY	uction	ADDRESS (		any	erio	DAY /2	MO. 07	YR. 27
	<b>8</b> 1, 7	#11/14	90 5003	<u>010</u> §	2390	S SICODE			1 1 47
	<u> </u>	LOG	OF OVERBURDEN	AND BEDRO	OCK MATERIAL	S (SEE INSTRUCTIONS)			
GENERAL CO		OST	OTHER MA	TERIALS		GENERAL DESCRIPTION		DEPTH -	TO
	COMMON	MATERIAL							
10	-							0	4
Troc	51 00	om-							
		·						//	75
Grac	usi d'en	ustone					-	4	/
					,				
		-							
}						-			* ,
				·					
<u> </u>									
				1 1 1 1					1.1.1
$\sim$	0004602	11 0075	649 11 11		] <u> </u>	. 1 . 1 1 1 1 .		<u> </u>	
32	10 14 15		32		43	54 SIZE(S) OF OPENING	65 31-33 DIAMETER	34-38 L	75 8 ENGTH 39-4
(41)	WATER REC	<b> </b>	51) CASING &	OPEN HOLE	RECORD DEPTH - FEET	Z (SLOT NO )		INCHES	FEE
WATER FOUR AT - FEET			DIAM. MATERIAL INCHES	THICKNESS	FROM TO	MATERIAL AND TYPE		PTH TO TOP SCREEN	41-44
269. "	2 SALTY 4	MINERAL	2 ☐ GALVANIZED	12 /88	0 -213-15				FEET
	1   FRESH 3	SULPHUR 19	66 1 CONCRETE		0022		SING & SEALIN		
20			17-18 1   STEEL 2   GALVANIZED	19	20-23	DEPTH SET AT - FEET FROM TO	MATERIAL AND TY	PE LEAD PA	NT GROUT. CKER, ETC.)
	2 SALTY 4	[] MINERAL	3 CONCRETE	<i>z</i> 1		10-13 14-17			
1 "	1  FRESH 3 2  SALTY 4	[] SULPHUR	24-25 1 [] STEEL	26	2.7-30	18-21 22-25			
30	1   FRESH 3	[] SULPHUR 34 60	2 GALVANIZEE 3 CONCRETE 4 OPEN HOLE			26-29 30-33	80		
	g TEST METHOD	IO PUMPING RATE	11-14 DURATION OF		7	LOCATION	N OF WELL		
A TT	G TEST METHOD		0/	15-16 00 17-18	. 1 1				
	TATIC WATER LEVEL END OF PUMPING	EL 25 WATER LEY	T I	TOMPING  RECOVERY	ro1 r	AGRAM BELOW SHOW DIST	ANCES OF WELL FR BY ARROW.	OM KOAD A	AN U
TEST OV	19-21	2-24 15 MINUTES	1 30 MINUTES 1 45 MINUT		Uu	loge of		11	1
E .	FEET	FEET FEET	FEET	FEET. FEE	. opp	u.co		11 1	
Z IF FLO		SE 41 PUMP INTAKE SE	. Witte			K >		111	
IF FLO GIVE R	MENDED PUNP TYPE	RECOMMENDED	3-45 RECOMMENDE	ED / 46-4	<b>-</b> ∤ !	<b>&gt; &lt;</b>	·	111	
	SHALLOW DEEP	PUMP O E	S FEET PUMPINO O	OPP GPA	1		-71		
50-53					_11	and the second s			1

1 WATER SUPPLY
2 OBSERVATION WELL
3 TEST HOLE
4 PECHARGE WELL 5 ABANDONED, INSUFFICIENT SUPPLY
6 ABANDONED POOR QUALITY
7 UNFINISHED FINAL **STATUS** OF WELL DOMESTIC COMMERCIAL 6 MUNICIPAL
7 PUBLIC SUPPLY
8 COOLING OR AIR CONDITIONING 2 STOCK
3 RRIGATION WATER USE DI 4 🗌 INDUSTRIAL 9 🗌 NOT USED OTHER. METHOD 4 6 BORING
7 DIAMOND
8 DETTING CABLE TOOL
ROTARY (CONVENTIONAL)
ROTARY (REVERSE)
ROTARY (AIR)
AIR PERCUSSION 9 DRIVING DRILLING

ONTRACTOR	Squnders WELL	DKILLINS	4767
	ADDRESS RRF# 2 GRAPRI	_	
	NAME OF DRILLER OR BORER		LICENCE NUMBER
၁	SIGNATURE OF CONTRACTOR	SUBMISSION DATE	 

LOCATION OF WELL			
IN DIAGRAM BELOW SHOW DISTANCES OF WELL FROM ROAD AND LOT LINE INDICATE NORTH BY ARROW.  WOOD  A  SNEDDEN  DRILLERS REMARKS:  SNEDDEN  SNE			
DATA SOURCE / 58 CONTRACTOR 59-62 DATE RECEIVE 2 07 77 63-68 40			

FORM NO. 0506-4--77

31F/

OFFICE USE

7

FORM NO. 0501

				$A/\Delta T$	FR 1	WF		RECO	RD
Ontario	a.e.	350 52 3			350523		MUNICIP. 35012		109
COUNTY OF D	Z.	CHECK 🗵 CORRECT BOX W		TOWN, VILLAGE	3	- Linear	10 14 LOCK TRACT, SURVEY.		22 23 24 LOT 25-27
OWNER (SUR	RNAME FIRST)	Tuestion K	ADDRESS	40				DAY MO.	<b>2</b> <sub>yr.</sub> 77
21	1. Costa	TILLO	5002	190 S	0400	5 8	26	" "	V
	M Id	LOG OF C	OVERBURDEN A	AND BEDRO	CK MATERIAL	S (SEE INS	STRUCTIONS)	DEPT	H - FEET
GENERAL C		N MATERIAL	OTHER MATE	RIALS		GENERAL	. DESCRIPTION	FROM	ТО
Dro	un do	2271						0	4
Low	n Lim	estore	***					4	75
						, t			
				· · · · · · · · · · · · · · · · · · ·					
					#				
31	0004602								
41	WATER REC	INSIDE			ECORD DERTH - FEET	Z (SLOT )	NO )	55 31-33 DIAMETER 34-38 INCHES	75 80 LENGTH 39-40
0068	10-13 1 FRESH 3 2 SALTY 4		MATERIAL  11 1 STEEL  2 GALVANIZED	THICKNESS FRO	1	S MATER	IAL AND TYPE	DEPTH TO TOP OF SCREEN	FEET
'	15-18 1 FRESH 3	CI SULPHUR 19	3 CONCRETE		8 1				
20	2 SALTY 4	MINERAL 17-	4 GPEN HOLE  18 1 STEEL  19		0022	DEPTH SE		G & SEALING REC	
	0-23	MINERAL   17.	4 OPEN HOLE  18 1 STEEL  2 GALVANIZED  3 CONCRETE  4 OPEN HOLE		3	DEPTH SE	TO 14-17		
2:	0-23	MINERAL   17-   SULPHUR 24   17-   MINERAL   24-   MINERAL   24-   SULPHUR 34 80   34 80	4 OPEN HOLE  18 1 STEEL  2 GALVANIZED  3 CONCRETE  4 OPEN HOLE		20-23	DEPTH SE FROM	TO 14-17 22-25		
30 71) YUMPI	0-23	MINERAL   17:	4	6 00 17-18	20-23	DEPTH SI FROM 10-1 18-2 26-2	10 10 14-17 21 22-25 9 30-33 80 OCATION O	AATERIAL AND TYPE LEAD	MENT GROUT. PACKER, ETC.)
2: 3( 71) UMPJJ	0-23	MINERAL   17   17   17   17   17   17   17   1	1	FUMPING RECOVERY  60 MINUTES	20-23	DEPTH SI FROM 10-1 18-2 26-2	10 10 14-17 21 22-25 9 30-33 80 OCATION O	OF WELL	MENT GROUT. PACKER, ETC.)
30 31 71 17 18 18 18 18 18 18 18 18 18 18 18 18 18	0-23	MINERAL   17	0   4   OPEN HOLE	6 00 17-18 RS 00 MINS PUMPING RECOVERY  60 MINUTES 34 65 15-37 RET FEET	20-23 27-50	DEPTH SI FROM 10-1 18-2 26-2	TO 14-17 21 22-25 9 30-33 80 OCATION O	OF WELL	MENT GROUT. PACKER, ETC.)
30 MPING TEST	1   FRESH 3 2   SALTY 4 2   SALTY 4 2   SALTY 4 3   FRESH 3 2   SALTY 4 4 0-33   FRESH 3 2   SALTY 4 0-33   BAILE STATIC   WAPER LEVEL EVEL   SALTY 4  WONTEST METHOD  19-21   WAPER LEVEL EVEL   WAPER LEVEL EVEL   SALTY 4  OWING   SALTY 4  WAPER LEVEL OWING   SALTY 4  WAPER LEVEL   SALTY 4  OWING   SALTY 4  WAPER LEVEL	MINERAL   17   17   17   17   17   17   17   1	0   4   OPEN HOLE   19   2   GALVANIZEO   3   OPEN HOLE   2   GALVANIZED   3   OPEN HOLE   3   OPEN HOLE   3   OPEN HOLE   4   OPEN HOLE   11-14   DURATION OF PUL   OPEN HOLE   11-14   DURATION OF PUL   OPEN HOUS   15-14   OPEN HOUS	PUMPING RECOVERY 34 60 MINUTES 34 55-37 LET FEET OF TEST 42 2 CLOUDY 46-49	20-23 27-50	DEPTH SI FROM 10-1 18-2 26-2	TO 14-17 21 22-25 9 30-33 80 OCATION O	OF WELL	MENT GROUT. PACKER, ETC.)
30 MPING TEST	O-23 1 FRESH 3 2 SALTY 4 15-28 1 FRESH 3 2 SALTY 4 10-33 1 FRESH 3 2 FRESH 3 10-33 1 FRESH 3 2 SALTY 4 10-34 1 FRESH 3 10-34 1 FRE	MINERAL   17   17   17   17   17   17   17   1	1	FUMPING RECOVERY  60 MINUTES 34 65 S-37 FEET FEET OF TEST 42	IN DIA LOT L U i Ho	DEPTH SI FROM 10-1 18-2 18-2 18-2 18-2 18-2 18-2 18-2 18	TO T	OF WELL S OF WELL FROM ROAD	MENT GROUT. PACKER, ETC.)
TSJ PUMPU TSJ PUMPU	1   FRESH 3 2   SALTY 4 2   SALTY 4 3   FRESH 3 2   SALTY 4 4 0-33   FRESH 3 2   SALTY 4 0-33   AND	MINERAL   17   17   17   17   17   17   17   1	0   4   OPEN HOLE   19   2   GALVANIZEO   3   OPEN HOLE   2   GALVANIZED   3   OPEN HOLE   3   OPEN HOLE   3   OPEN HOLE   4   OPEN HOLE   11-14   DURATION OF PUL   OPEN HOLE   11-14   DURATION OF PUL   OPEN HOUS   15-14   OPEN HOUS	THE TEST AT THE TE	IN DIA LOT L U i Ho	DEPTH SI FROM 10-1 18-2 18-2 18-2 18-2 18-2 18-2 18-2 18	TO 14-17 21 22-25 9 30-33 80 OCATION O	OF WELL S OF WELL FROM ROAD	MENT GROUT. PACKER, ETC.)
TI VUMPU TEST	O-23  1	MINERAL   17   17   17   17   17   17   17   1	O 4 OPEN HOLE  18 1 STEEL  2 GALVANIZEO  3 CONCRETE  4 OPEN HOLE  25 1 STEEL  26 GALVANIZED  3 CONCRETE  4 OPEN HOLE  11-14 DURATION OF PU  GPM HOUI  15-14 GPM HOUI  15-15 GPM HOUI  15-16 GP	THE TEST AT THE TE	IN DIA LOT L U i Ho	DEPTH SI FROM 10-1 18-2 18-2 18-2 18-2 18-2 18-2 18-2 18	TO T	OF WELL S OF WELL FROM ROAD	MENT GROUT. PACKER, ETC.)
TI DOMPING TEST	O-23 1   FRESH 3 2   SALTY 4    15-28 1   FRESH 3 2   SALTY 4    10-33 1   FRESH 3 2   SALTY 4    NG TEST NETHOD   BAILE STATIC   WAPER LEVEL   END OF PUMPING LEVEL   PUMPING RATE   SHALLOW   DEEP    INAL   SHALLOW   DEEP    ATUS   3   WELL   55-56   LEP    ATER   3   DEEP    ATER   3	MINERAL   17   17   17   17   17   17   17   1	O 4 OPEN HOLE  18 1 STEEL 19 2 GALVANIZEO 3 OPEN HOLE 25 1 STEEL 26 2 OPEN HOLE 25 1 OPEN HOLE 26 1 OPEN HOLE 27 OPEN HOLE 28 1 OPEN HOLE 29 OPEN HOLE 20 OPEN HOLE 3 OPEN HOLE 4 OPEN HOLE 4 OPEN HOLE 4 OPEN HOLE 5 OPEN HOLE 6 OPEN HOLE 6 OPEN HOLE 7 OPEN HOLE 7 OPEN HOLE 7 OPEN HOLE 7 OPEN HOLE 8 OPEN HOLE 9 OPEN HOLE 9 OPEN HOLE 10 OPEN HOLE 11 OPEN HOLE 11 OPEN HOLE 12 OPEN HOLE 13 OPEN HOLE 14 OPEN HOLE 15 OPEN HOLE 16 OPEN HOL	FICIENT SUPPLY	IN DIA LOT L U i Ho	DEPTH SI FROM 10-1 18-2 18-2 18-2 18-2 18-2 18-2 18-2 18	TO T	OF WELL S OF WELL FROM ROAD	MENT GROUT. PACKER, ETC.)
TO THE FILE OF THE STATE OF THE	O-23  1	MINERAL   17-   SULPHUR 24   17-   MINERAL   24-   MINERAL	O 4 OPEN HOLE  O 4 OPEN HOLE  O GALVANIZEO  O OPEN HOLE  O OPEN HOLE  O OPEN HOLE  IL-14 OPEN HOLE  IL-15 OPEN HOLE  IL-16 OPEN HOLE  IL-17 OPEN HOLE  IL-18 OP	FICIENT SUPPLY QUALITY  17-18 RS	IN DIA LOT L U i Ho	DEPTH SI FROM 10-1 18-2 18-2 18-2 18-2 18-2 18-2 18-2 18	TO T	OF WELL S OF WELL FROM ROAD	MENT GROUT. PACKER, ETC.)
DOWNER OF ST. OF	O-23  1	MINERAL   17   17   17   17   17   17   17   1	O 4  OPEN HOLE  O 4  OPEN HOLE  O GALVANIZEO  O OPEN HOLE  OPEN HOL	TITIONING  TOTAL  TOTAL	IN DIJLOT L U 1 116- O PEP	DEPTH SI FROM 10-1 18-2 18-2 18-2 18-2 18-2 18-2 18-2 18	TO T	F WELL S OF WELL FROM ROAD RROW.	MENT GROUT. PACKER, ETC.)
DOWNER OF ST. OF	O-23  1	MINERAL   17   17   17   17   17   17   17   1	O 4  OPEN HOLE  O 4  OPEN HOLE  O GALVANIZEO  O OPEN HOLE  OPEN HOL	FICIENT SUPPLY QUALITY  17-18 RS	DRILLERS REMARE  DATA SOURCE  DATE OF INSP	DEPTH SI FROM 10-1 18-2 18-2 18-2 18-2 18-2 18-2 18-2 18	TAT FEET  TO  TO  TAT IN THE IT IN T	F WELL S OF WELL FROM ROAD RROW.	MENT GROUT. PACKER ETC.)  AND
DOUTHAGTOR  PUMPING TEST  OLE ST.  OLE	O-23  1	MINERAL   17   17   17   17   17   17   17   1	O 4  OPEN HOLE  18	TITIONING  TOTAL  TOTAL	DRILLERS REMAR	DEPTH SI FROM 10-1 18-3 26-2  L ( AGRAM BELO INE INDI SECTION  KS  S8 C	TAT FEET  TO  TO  TAT	OF WELL S OF WELL FROM ROAD RROW.	MENT GROUT. PACKER ETC.)  AND

2 CHECK © CONFECT NOTHER APPLICABLE  TOWNSHIP, BOROUGH CITY TOWN. VILLAGE  CON. BLOCK HARCI. SUPEY ETC	Minis of the	е		WA	TE	The On		Vater Reso		CO	RD
SOURCE STATES AND STAT	Ontario Envi		SPACES PROVIDED					MUNICIP.		31 1 6N	
CONTINUED CONTIN	COUNTY OR DISTRICT	2. CHECK 🗵 CORR			GE		- 1	BLOCK, TRACT, SU	RVEY, ETC.	4	22 23 24 LOT 25-27
LOG OF OVERBURDEN AND BEDROCK MATERIALS CHE DESIGNATIONS  DESIGNATION OF THE VALUE			15	AT			10		DATE CO		18-53
COG OF OVERBURDEN AND BEDROCK MATERIALS FALL WISHOUTDOOD  STATE OF THE SENTIMALS  OTHER SEN			THING	P. 3	<u> </u>	MOL LEVATION	JE.	BASIN CODE	DAY		VR/
STATES OF THE ST	Ų.	M 18 12	, , , , , 0, 0	73,2,00	25	0400	30	31		1.1.1.1	
SPECIAL Short   Short	GENERAL COLOUR	MOST	T		DROCK	MATERIAL					
Should Sh		COMMON MATERIAL	OTHER			F			<del></del>		
32 QOOPLOSS   COMBINETITIES   CONTINUES	Brown	Shail				T				J	68
SOUNTERNOL TO MATER RECORD  STATE FOR A SAND OWNERS  STATE OF STATE A SAND OWNERS  STATE OF S	2.001			Yaz y							
SOUND WATER RECORD  WATER RECO											
SOUND WATER RECORD  WATER RECO				8							-
THE STATE OF THE S				·							
WATER RECORD  WAS FREEDRA TO MALE RECORD  WAS FREEDRA TO SHARE STATES  SECOND STATES OF MALE AND THE STATES OF MAL											
WATER RECORD  ***RAND OWNERS**  ***RAND OWNERS**											
WATER RECORD  ***RAND OWNERS**  ***RAND OWNERS**											
WATER RECORD  ALTO POWER PRODUCT											
WATER RECORD  WEST SOUND IN SUR DIVISION OF THE CONTROL OF THE CON	31 4002		1 1 1 1 1 1 1 32						65	HETER	75
SOURCE TEST RELIAND  TO PRISE 1   STATE   STAT	WATER FOUND		INSIDE	WALL			Z SIZE (S		31-33 DIA	INCHES	FE
THE STATUS OF WELL FOR MATER SET AT STATUS OF WELL FROM ROAD AND STATUS OF	20-23 1 C 25-28 1 C 20-33 1 C	SALTY	2   GALVANI   3   CONCRET   4   OPEN HG   17-18   1   STEEL   2   GALVANI   3   CONCRET   4   OPEN HG   24-25   1   STEEL   2   GALVANI   3   CONCRET   3	TE /88  19 17.7.2.0  TE 0.1.2.  26 17.2.0  TE 0.1.2.  17.2.0  TE 0.1.2.  17.2.0	06	23. <u>3</u>	DEPTH S FROM 10-	TO 13 14-17 21 22-25	MATERIAL A	NO TYPE (CEMI	)RD
WATER CUT LEVEL SUPPLY S ARANGONED INSUFFICIENT SUPPLY STATUS OF WELL STATUS OF WELL SUPPLY STATUS OF WELL SUPPLY STATUS OF WELL SUPP	71 PUMPING TEST MET		- 09				L	OCATION	OF WE	LL	
STATUS OF WELL  STATUS OF WELL  OF WORKERIAN  OF WORKERIAN  OF WORKERIAN  OF WORKERIAN  OF WORKERIAL  OF WORKERIAN  OF WOR	SHALLOW	WATER LEVEL END OF PUMPING  ZZ-Z4 IS MINUTES Z6- Z6- Z7- Z6- Z6- Z7- Z7- Z6- Z7- Z7- Z7- Z7- Z7- Z7- Z7- Z7- Z7- Z7	LEVELS DURING  30 NINUTES 29-31 LET FEET WATER AT  FEET 1 COMME	PUMPING RECOVERY NUTES SO MINUT 32-34 SO MINUT 1 END OF TEST  CLEAR 2 CLOU	ES 15-37 FEET 42 JDY 6-49	LOT LIN	IE IND	CATE NORTH B	Y ARROW.	du Tre N	or 1 K.
WATER OI   RIRIGATION   PUBLIC SUPPLY   PUBLIC	STATUS OF WELL	2 OBSERVATION WE 3 TEST HOLE 4 RECHARGE WELL 5-56 DOMESTIC	LL 6 ABANDONED 7 UNFINISHED 5 COMMERCIAL		PLY		H	a de la companya de l	1 M. 14		
METHOD OF OF DRILLING    ROTARY (CONVENTIONAL)   DIAMOND		3   IRRIGATION 4   INDUSTRIAL   OTHER	7   PUBLIC SUPPLY 8   COOLING OR AIR 9	NOT USED			li .	/			
ADDRESS  ADDRESS  DATE OF INSPECTION  INSPECTOR  DATE OF INSPECTION  INSPECTOR  OF THE PROPERTY OF THE PROPERT	∴ OF	POTARY (CONVENT OF THE POTARY (REVERS A DESCRIPTION OF THE POTARY (AIR)	ITIONAL) 7 DIAME) 4 DIAME	HOND TING	DR	LLERS REMARKS					
NAME OF DRILLER OR BOREF  LICENCE NUMBER  D  SIGNATURE OF CONTRACTOR  SUBMISSION DATE  D  REMARKS:  TO  C.F. 13		OCAM	1 <u>111</u> 2	1567		SOURCE		1/		110	79
1   F. J.	NAME OF DRILL	EN OR BOREF	SUBMISSION D	ATE	FFICE U	i .			Œ	fisht	

FORM NO. 0506-4-77 FORM 7

THE ENVIRONMENT COPY

	Ministry
(43)	of the
W	Environment

Ontario	1. PRINT ONLY IN S	PACES PROVIDED  CT BOX WHERE APPLICABLE	350725	3	35012	Je ji	1,0
COUNTY OR DISTRICT	IARK	RAMSAY		CON. BL	OCK, TRACT, SURVEY	ETC.	LOT 25-27
OWNER (SURNAME FI	DAY HOM	ADDRESS	CARLE		PLACE	DAY 4 M	. 12 YR 85
21	ZONE EASTING	NORTHING RC			ISIN CODE		11 12 47
		G OF OVERBURDEN AND BEDRO	<del> </del>	S (SEE INST	RUCTIONS)		
GENERAL COLOUR	MOST COMMON MATERIAL	OTHER MATERIALS		GENERAL	DESCRIPTION		DEPTH - FEET ROM TO
BROWN		GRAVEL STO	NE'S				0' 10'
GREY	LIMESTONE	· · · · · · · · · · · · · · · · · · ·				/	10' 65'
			ı				
		11 1 1 1 1 1 1 1 1 1		1.11.	. 11 . 1 . i		
31 4				با لبل با لبل			
1 2 10 41 WA	TER RECORD	51 CASING & OPEN HOLE	RECORD	SIZE(S) O	F OPENING	65 31-33 DIAMETER	75 80 34-38 LENGTH 39-40
WATER FOUND AT - FEET	KIND OF WATER  FRESH 3   SULPHUR 14	INCHES TRETES	DEPTH - FEET  ROM TO	MATERIA	L AND TYPE		TO TOP 41-44 30 REEN
63 2	SALTY 4   MINERAL	1 CONCRETE	20 <sup>7</sup> L	61	DULICCING	& SEALING	PECORD
	SALTY 4 MINERAL  FRESH 3 SULPHUR 24	6" 4 CKOPEN HOLE	20' 65'	DEPTH SET	AT - FEET	TATERIAL AND TYPE	(CEMENT GROUT, LEAD PACKER, ETC.)
2 (	SALTY 4   MINERAL   FRESH 3   SULPHUR 29	T ☐ GALVANIZED  CONCRETE  DEN HOLE		10-13	14-17		
2 [	SALTY 4   MINERAL	24-25 1 STEEL 25 2 GALVANIZED	27-30	18-21	30-33 80		
2	SALTY 4 MINERAL	3 CONCRETE 4 OPEN HOLE		20-23			
71 PUMPING TEST MI	2 BAILER	20 GPM 11-14 DURATION OF PUMPING 17-18 HOURS MINS			CATION O		
STATIC LEVEL	PUMPING	1	IN DIAGF LOT LINI		SHOW DISTANCES ATE NORTH BY AR		ROAD AND
<u> </u>    <sub>Noc</sub>	Hi) 보이	29-31 32-34 35-37 LIN 21 D					
O P FEE	38-41 PUMP INTAKE S	WATER AT END OF TEST 42					一
RECOMMENDED P	GPM RECOMMENDED PUMP SETTING	43-45 RECOMMENDED 46-49 PUMPING				1.	4Kh E
10-53	W DEEP Service	JO FEET RATE GPM					
FINAL STATUS	1 WATER SUPPLY 2 OBSERVATION WEL				1,216	<b>,</b> ′	
OF WELL	3 TEST HOLE 4 RECHARGE WELL	) UNFINISHED			×		5
WATER	?3··3*	5 COMMERCIAL  5 MUNICIPAL  7 PUBLIC SUPPLY	/				2
USE	4   INDUSTRIAL	Cooling or Air Conditioning     Not used	APPLETOR	$\checkmark$			00
METHOD	57   CABLE TOOL	6   BORING	1 April			<b>X</b> 1	
OF DRILLING	3 G ROTARY (REVERSE					$\sim$	٢
NAME OF WELL	CONTRACTOR	LICENCE NUMBER	DRILLERS REMARKS:  DATA SOURCE	58 CONT	FRACTOR 59-62	DA QECTED 1	285"
M. KAU		WELL DRULING 3142	DATE OF INSPECTI	ION	INSPECTOR	OII	< 00
ADDRESS NAME OF DRILL SIGNATURE OF	LER OR BORER	ON PLACE LICENCE NUMBER	REMARKS				
SIGNATURE OF		UANA6H 3142	OFFICE		WDE	CSS	SES
LING	nonagh	DAY 5 NO. 6 YR.85	ō				NO. 0506—4—77 FORM 7

Ministry of the Environment

Well Tag No. (Place Sticker and/or Print Below)

······································			
)	***		

Well Record

						~-	14.					-	•••	_
Regulation	903	Ontario	V	/a	te	*	R	es	60	u	rce	95	A	£
r ·														

Measurements recorded in:     Metric   Imperial	110 1 1 1 C / CICH!	regulatio S-(C)	Regulation 903 Ontario Water Resources A				
Address of Well Location (Street Number/Name) 니유이 및 Nor 및	Township	Lot	Concession	D <b>n</b>			
County/District/Municipality	City/Town/Village	~~~~~~~~~~~~~~~~~~~~~~~~~~~~~~~~~~~~~~	Province Ontario	Postal Code			
UTM Coordinates   Zone   Easting   Northing   NAD   8   3   1   8   4   1   6   4   1   6   0   3   3   0   €	Municipal Plan and Sublot N		Other				
Overburden and Bedrock Materials/Abandonment Sealing R General Colour Most Common Material	ecord (see instructions on the bac Other Materials	ck of this form)  General Description		Depth ( <i>m/ft</i> ) From To			
	······································						
	***************************************						
		//////////////////////////////////////		······································			
Annular Space		Results of We	Il Yield Testing				
Depth Set at ( <i>m/ft</i> )  From To  (Material and Type)	(m³/ft³)	ter test of well yield, water was:  ] Clear and sand free	Draw Down Time Water Leve	Recovery			
		Other, <i>specify</i> oumping discontinued, give reason:	(min) (m/ft) Static Level	(min) (m/ft)			
	P	ımp intake set at (m/ft)	1				
Method of Construction Well		imping rate (I/min / GPM)	3	3			
Method of Construction   Well	mercial Not used	iration of pumping	4	4			
☐ Rotary (Reverse)       ☐ Driving       ☐ Livestock       ☐ Test         ☐ Boring       ☐ Irrigation       ☐ Cooli	Hole Monitoring	hrs + min al water level end of pumping (m/ft)	10	10			
☐ Air percussion ☐ Other, specify ☐ Other, specify		owing give rate (I/min / GPM)	15	15			
Construction Record - Casing   Inside   Open Hole OR Material   Wall   Depth (m/ft)   Diameter   (Galvanized, Fibreglass, Thickness   From 1.7.	Status of Well  Water Supply Re Replacement Well	commended pump depth (m/ft)	20	20			
(cm/in) Concrete, Plastic, Steel) (cm/in) From To	☐ Test Hole ☐ Recharge Well ☐ Recharge Well	commended pump rate	30	30			
	☐ Dewatering Well ☐ Observation and/or We Monitoring Hole	Il production (I/min / GPM)	40	40			
	Alteration Dis	infected? Yes No	50 60	50 60			
Construction Record - Screen  Outside Material Depth (m/ft)	Insufficient Supply  Abandoned, Poor	Map of Wel	Location				
(cm/in) (Plastic, Galvanized, Steel) Slot No. From To	Abandoned, other, specify	ase provide a map below following in	Structions on the ba	ack.			
	Other, specify		1 <sup>1</sup> (2)				
\\\ \ \ \ \ \ \ \ \ \ \ \ \ \ \ \ \ \	Hole Diameter  pth (m/ft) Diameter	(a) manufacture of the second					
(m/ft) Gas Other, specify Water found at Depth Kind of Water: Fresh Untested	To (cm/in)						
(m/ft) Gas Other, specify Water found at Depth Kind of Water: Fresh Untested							
(m/ft) Gas Other, specify Well Contractor and Well Technician Information			••				
Discipana Nama of Mail O - 1	/ell Contractor's Licence No.						
165 5hields cr+	unicipality Com	ments:		······································			
Province Postal Code Business E-mail Address LARAVA WARCONS CONS	2725011,6015 Well	owner's Date Package Delivered	Ministr	y Use Only			
Bus. relephone No. (inc. area code) Name of Well Technician (Last Name, 9757649649804 Beath Roland	First Name) packa delive	ered Date Work Completed	Audit No.Z	1.98167			
Well Technician's Licence No. Signature of Technician and/or Contractor Da Contractor	10)141a12	Yes Roll Recompleted Roll Roll Roll Roll Roll Roll Roll Rol	<b>?</b>				
0506E (2007/12) © Queen's Printer for Ontario, 2007	Ministry's Copy						

14 2815 C7241 2P8/67

O' Officario the	nistry of Environment  Metric Metric	Tag#: A1870 A187038	38t Below)	Regulation		ell Record ter Resources Act
Well Owner's Information					-	
First Name	Last Name / Organization Carigate Dev	velopment Inc.	E-mail Address			Well Constructed by Well Owner
Mailing Address (Street Number) Box 44		Municipality Carleton Pla	Province ON	Postal Code K7C	3P3 Telephone N	No. (inc. area code)
Well Location Address of Well Location (Street	Number/Name)	Township		Lot	Concessior	1
#116-#122 Old M	ill Lane	Hamsay/Mis	sissippi Mills	PIL	10	
County/District/Municipality  Lanark  UTM Coordinates   Zone , Easting	, Northing	City/Town/Village  Appleton  Municipal Plan and Subl	ot Number		Ontario Other	Postal Code
	1380   5003662	oggi (A)Alau) et est (sperius Area per región), Asuado Attabation (SilbAla			Lot 7	
Overburden and Bedrock Ma General Colour Most Co	terials/Abandonment Sealing	g Record (see instructions on the Other Materials	1	ral Description		Depth (ndp) From   To
	Sand Sand	Approximately 1995 to the second seco	January Barrell 1990			0'4'
Grey & Brown	Limestone					4' 85
Grey & Brown	Limestone					85 <sup>71</sup>
* RP27R9884	Parts 1-toc	-/RP26R5	678 Par	ts 4,9	1,17,18	4 28 <b>%</b>
TES	TWELL #1	0F 3		200000000000000000000000000000000000000		
	Annular Space		Contract to the Contract of th		Il Yield Testing	1 5
Depth Set at (m(ff)) From To	Type of Sealant Used (Material and Type)	Volume Placed (m³/€⊅	After test of well yield,  Clear and sand fi	ee l	Draw Down Time Water Leve	Ark districtive from the experimental into
20' 0' Nes	it cement	10.9	Other, specify  If pumping discontinue	Not teste		(min) (m/ft) 2" 37.5°
			Y	a, give reason.	Level 36.5	1 36.8
			Pump intake set at (n	nD	2 36.7	2 36.5
			60   Pumping rate (//min / (	65(4)	3 36.9	3 36.2
Method of Constructio		Vell Use  Commercial ☐ Not used	20 20	GEWID	4 37	4 36.2
Cable Tool Dian Rotary (Conventional)	ng Domestic 🗆	Municipal Dewatering	Duration of pumping  1 hrs + 0 n	nin	5 37	5 36.2
☐ Rotary (Reverse) ☐ Drivi ☐ Boring ☐ Digg		Test Hole	Final water level end o		10 37.2	10 36.2
Air percussion Other, specify	☐ Industrial ☐ Other, specify		37.5 If flowing give rate (I/n		15 37.5	15 36.2
Construction	n Record - Casing	Status of Well	]  X		20 37.5	20 36.2
Inside Open Hole OR Materi Diameter (Galvanized, Fibreglas	ss, Thickness	(ff) Water Supply  Replacement Well	Recommended pump	o depth (m@)	25 37.5	25 36.2
(cm/in) Concrete, Plastic, Steel  61/4" Steel	SI) (GIVIII)	Test Hole  20' Recharge Well	Recommended pump	rate	30 37.5	30 36.2
6" Open Hole		71 Dewatering Well	(l/min / \$20) Well production (l/min	CONO	40 37.5	40 36.2
6 .		Monitoring Hole  Alteration	20+	COLUN,	50 37.5	50 36.2
		(Construction)	Disinfected? Yes No		60 37.5	1 60 36.2
Constructio	n Record - Screen	Insufficient Supply Abandoned, Poor			ell Location	
Outside Material Diameter (Plastic, Galvanized, St	eel) Slot No. From	· · · · · · · · · · · · · · · · · · ·	Please provide a map	below following	instructions on the b	Dack.
(cm/in) (1 leasue, early mized, or		specify		T	W (6#0)	当
		Other, specify	(TW#3)		4	4.4
Water	Details	Hole Diameter	[ T	TWHI	***	-
Water found at Depth Kind of W	/ater: Fresh Vontested	Depth (m/ft)         Diameter           From         To         (cm/in)	<u> </u>	004	QOAKIN.	200
65 (m) Gas Other,		0' 20' 93/4"	To the state of th	1	7	E
(m/ft) Gas Other,		20 71 6"		0,5	kn 7	
Water found at Depth Kind of W (m/ft) Gas Other,	hassacord homeometr			<u> </u>		ବ
Well Contra Business Name of Well Contracto	actor and Well Technician Ir	Well Contractor's Licence No.	APPLI	E STRE	ET	
Air Rock Drilling Co. L		Munitipelity and	Comments:		\	
Business Province			1/2 HP - 10	GPM SET ( ルビレゼ		3
Province Postal Code	parameter		Well owner's Date P	ackage Delivere	d Minis	stry Use Only
Bus.Telephone No. (inc. area code) 6138382170 Well Technician's Licence No. Signa	Name of Well Technician (Last Hanna, Jeremy		delivered Date V	Vork Completed		191501
Well Technician's Licence No. Signal	inve or recymician and/or Contra		□ No □ □	2015 6	<b>22</b> 	2 1 2015
0506E (2007/12) © Queen's Pfinter fo	r Ontario, 2007	Ministry's Copy		yaanuu ka miran ka		a second

Ontario  leasurements recorded	Ministry of the Environment in: ☐ Metric ☑ Imperial	N Tag#: A18704 A187040			Well Rois Water Reso	
Vell Owner's Inform						
irst Name	Last Name / Organization Carloate [	Development Inc.	E-mail Address		☐ Well C by Wel	onstructed I Owner
lailing Address (Street Nu	umber/Name)	Municipality	Province Postal Coo	de Telepl	hone No. (inc. a	rea code)
Box 44		Carleton Pla	ce on K70	>  <b>&gt; </b> -		
/ell Location ddress of Well Location (	Street Number/Name)	Township	Lot		ession	
#116-#122 O	ld Mill Lane	Ramsay/Mis	sissippi Mills P/L	Province	10 Postal	Code
ounty/District/Municipalit <b>Lanark</b>	y Yankan halio kalendari	City/Town/Village  Appleton		Ontario		
	asting Northing	Municipal Plan and Sublo		Other 7		
NAD 8 3 18	4 11 297      50036	15 Plan 288 aling Record (see instructions on the	back of this form)	<u>  Lot 7</u>		
	lost Common Material	Other Materials	General Description	on	From	h ( <i>m/t</i> t)
	Sand	Bookfill		angs na sening appeties		12.1
Grey & Brown	Limestone		. The state of the state of the protection		12/	39 '
Grey & Brown	Limestone		e e e e e e e e e e e e e e e e e e e		39 /	60
Grey & Brown	Limestone	Recognition of the second	ya ya didike eyere da	nestestavenes englis (i.e. espet)	60 ′	67′
FRIATR 98	84 Ports 1 to 4	1/Rf26R267				
Dooth Set at (n/ff)	Annular Space Type of Sealant Used	Volume Placed	Results of \ After test of well yield, water was:	Nell Yield Tes		covery
Depth Set at (n(ft) From To	(Material and Type)	(m³ <b>€</b> D	Clear and sand free	Time Wate		Nater Level (m/ft)
24 0 (	Neat cement	10.9	Other, specify Not test  If pumping discontinued, give reaso	n: Static	19/41/	22
				Level	21.2 1	20.1
			Pump intake set at (m/ft)		21.4 2	19.8
			50		21.4 3	19.5
Method of Const		Well Use	Pumping rate (I/min / @M)		21.5 4	19.4
	☐ Diamond ☐ Public ☐ Domestic	☐ Commercial     ☐ Not used       ☐ Municipal     ☐ Dewatering	Duration of pumping			19.4
Rotary (Reverse)	☐ Driving ☐ Livestock ☐ Irrigation	☐ Test Hole ☐ Monitoring ☐ Cooling & Air Conditioning	1 hrs + 0 min  Final water level end of pumping (m.	/ <del>//</del> /		
Air percussion	☐ Industrial	Cooling & All Conditioning	22′	10		19.4
Other, specify	Other, specify	Status of Well	If flowing give rate (I/min / GPM)		22   15	19.4
Inside Open Hole OF	R Material Wall Depth	Water Supply	Recommended pump depth (n@#)	7	22 20	19.4
Diameter (Galvanized, F (cm(m) Concrete, Plas	itic, Steel) (cm/😡 From	To	50		22 25	19.4
Steel Steel	.188" +2"	21′ Recharge Well	Recommended pump rate		22   30	19.4
6" Open Ho	le 21′	□ Observation and/or	Well production (I/min / OPM)	40	22 40	19.4
		Monitoring Hole  Alteration	20+ Disinfected?		22 50	19.4
		(Construction)  Abandoned,	Yes No	60	<b>22</b> ′ 60	19.41
Const	truction Record - Screen	Insufficient Supply  Abandoned, Poor		Well Location		
Outside   Materia	Clot No	n ( <i>m/ft</i> ) Water Quality ☐ Abandoned, other,	Please provide a map below following	ng instructions o	n the back.	~ 1
(cm/in) ( lastic, Galvarii	Pioni	specify		TIN	16	1977
		Other, specify	7-12	100	9	100 E
			TW3	0.71	<u>km</u>	#-7
	<b>Vater Details</b> d of Water: ☐ Fresh <b>☐ V</b> untested	Hole Diameter  Depth (m/ft)  Diameter	A			17-1
39 (n <b>@</b> □ Gas □	Other, specify	From To (cm/in)			•	1
ater found at Depth Kin (m <b>/f</b> t) ☐ Gas ☐	d of Water: Fresh Untested		gtm (=	DWI	,	3/2
ater found at Depth Kin		21 / 67 6"	1			MA
	Other, specify		<u> </u>	Handridakoo (Marayayo ya Maraya Maraya	manuschi de manuschi de menerale de me	7 7
siness Name of Well Co		Well Contractor's Licence No.	APPLES	TREF	=7	10
Air Rock Drilling (		the same and the s				1
1 19876) AREIDDACE BUSIN	40.313 ( Astria) 1	Municipalityond	Comments: 1/2 HP - 10 GPM SET		<u>.</u>	
rovince Posta	I Code Business E-mail Add	ress k@sympatico.ca	TEST WELL #			
	<u> </u>		Well owner's Date Package Delive information	LAndi	Ministry Use	Only
ıs.Telephone No. <i>(inc. area</i> <b>6138382170</b>	Hanna, Jerems		package deliyered Date Work Complete	9 27	-19]	1490
	Signature of Technician and/or Co	ontractor Date <b>Subititi</b> ted <b>6</b> 30	Yes Date Work Complete	6 23	JUI	2   2
T 3632 06E (2007/12) © Queen's P	rinter for Ontario, 2007	Y   Y   Y   M   M   D   D     Ministry's Copy	No y y y y M	100 D Rece	ived	



Elev. 9 R 0141013

The Water-well Drillers Act, 1954 Department of Mines

Basin 215

10+3				ll Recor		
County or Territor	ial District	anar	ZTown	ship, Village, Town or	City Ram	Saif
				in Village, Town or Address	City)	
				Address	frieder San Sold M. M. S.	***************************************
•	(day)	(month)	(year)			
Pi	pe and Casing	Record			Pumping Test	
Casing diameter(s)	5"		1	Static level	5'	
Length(s)2			B C	Pumping rate	000 est1	ser h
Type of screen			1	Pumping level	+0	-g. <del></del>
Length of screen				Duration of test	1 kac	
		<del> </del>				
	Well Log				Water Record	
Overburden and Bedi	ock Record	From ft.	To ft.	Depth(s) at which water(s) found	No. of feet water rises	Kind of water (fresh, salty, or sulphur)
sandy lo	2 000	17)	10	411	75/	
may in			70		<del>- 33</del>	fresh
Land lin	restone	10'	67			
		<del></del>				<u> </u>
	-	<del></del>				
						ļ
<del></del>						
For what purpose(s)	_	be used?	1	Lo	cation of Well	
Is water clear or cle		- 00		In diagram below	show distances of	well from
				road and lot line	e. Indicate north	by arrow.
Is well on upland, in		mside {			,	14
Drilling firm 2	V. V. n	ygen/	t	: <i>p</i>	A 26	A
Address	anan			<u> </u>	AM	
				(	1	•
Name of Driller	Secil 1	nuns	0			
Address	anan	<u>k</u>		and	_ / //※	
	1077			appletor	7///x 2/2	M
	077				1111	•
	ify that the for				111 1124	en
4 4	ents of fact ar	e true.		(F)		
Date Left 30	Cecl	Munature of Licensee	No.			

UTM /8 2 41/1/6100 E

9 R 510013171215 N

Elev. 9 R 014010

Basin 215



GROUND WATER BRANCH

35UL NG 1952139


ONTARIO WATER
RESOURCES COMMISSION

The Water-well Drillers Act, 1954

Department of Mines

### Water-Well Record

			in Village, Town or C Address	ity)	••••••••••••••••••••••••
			Address		•••••••••••
(day)	(month)	(year)	_		
Pipe and Casing	Record			Pumping Test	
Casing diameter(s)			Static level2	1. 1	
Casing diameter(s)	***********************	***************************************	Pumping rate	M. Gall	
Type of screen			Pumping level 5	1	riin in the said of the
Length of screen	***************************************		Duration of test		***********************
Well Log		1		Water Record	
		<u> </u>	1 Donth (a)	1	T
Overburden and Bedrock Record	From ft.	To ft.	Depth(s) at which water(s) found	No. of feet water rises	Kind of wate (fresh, salty or sulphur)
land loan	0	4	65	45	A. s. s.
pally limesters	4	150			
a delinitied		//			
		-	-		ļ
-					
		····			
					akun
for what purpose(s) is the water to		1	Loc	ation of Well	
horae	·	•••••	In diagram below		Well from
s water clear or cloudy?	la:		road and lot line.		
s well on upland, in valley, or on h					oj allow.
Drilling firm W. V.			/		1
				66' X W	$\rho H \cdot C =$
Address	••••••		S.		<del>-</del>
	••••			t .	
lame of Driller					
Address	<u> M</u>				
1199	***************************************				
icence Number					
I certify that the fo			· · · · · · · · · · · · · · · · · · ·	× .	
		1	,		
statements of fact ar	re true.		4.		
statements of fact an		garet .			
statements of fact and Date 1995				1 Appletor	١






9 400 GROUND WATER RANGH 35 No JUL 1 4 1958 ONTARIO WATER RESOURCES COMMISSION

The Water-well Drillers Act, 1954 Department of Mines

## Water-Well Record

County or Territorial District	1. 1. 1. 1. 1. 1. 1. 1. 1. 1. 1. 1. 1. 1	Tow	nship, Village,	Town or	City	2.14
			in Village, To	own or C	ity)	••••••
			.Address		odniški dina	*******************************
(day)	(month)	(year)				
Pipe and Casing	Record				Pumping Test	
Casing diameter(s)			Static level	2	0'	1.4
Casing diameter(s)  Length(s)  Type of screen	•••••••	•••••	Pumping rat	e	0' 5C, g 253 LAA:	
			Pumping lev	el	(- <u>                                    </u>	
Length of screen	*******************		Duration of	test		••••••
Well Log					Water Record	
	From	То	Dept		No. of foot	Kind of wate
Overburden and Bedrock Record	ft.	ft.	at w wate fou		No. of feet water rises	(fresh, salty or sulphur)
Land coams	0	5.1	5 9	5 ′	351	In a st
And y And The Control	<u> </u>	60	<del>,</del>			<u> </u>
		ļ		<del></del>		
				- · · · · · · · · · · · · · · · · · · ·		
		-				
						****
For what purpose(s) is the water to				Loc	ation of Well	iller
Is water clear or cloudy?	,	<b>I</b>			show distances of	i
Is well on upland, in valley, or on h	illside?		road and	lot line.	Indicate north	by arrow.
Drilling firm						1
Drilling firm	GIA TULL.	•••••	/			/
•••••	•••••					
Name of Driller			<u> </u>	And		
Address	<u> </u>		. /			
Licence Number			Bridge	<del></del>		
I certify that the fo			$\ll$			
statements of fact a	re true.					
Date	)21 (272 cm	gaggaga garawa e se	e Tal	9		
Sign	ature of Licenses	9		$\omega$		
rm 5						
				<u> </u>		CSS.S8
				45		





The Water-well Drillers Act, 1954
Department of Mines

	מננ
GROUNS WATER BRANCH	21/3/4
MDM 3 <b>1958</b>	
ONTARIO WATER RESOURCES COMMISSION	

## Water-Well Record

County or Territorial District	Lasia K	/ Tow	nship, Village, Town	or City. Ran?	way
			in Village, Town o	r City)	
			Address	apella	***************************************
(day)	(month)	(year)			
Pipe and Casin	g Record	***************************************		Pumping Test	
Casing diameter(s)	U		Static level	30'	
Length(s)	•••••		Pumping rate	10 gall	142. A.
Type of screen	•••••••	•••••	Pumping level	400	************************
Length of screen	•••••••••••	***************************************	Duration of test	1 Ka	•••••
Well Log	•			Water Record	
Overburden and Bedrock Record	From ft.	To ft.	Depth(s) at which water(s) found	No. of feet water rises	Kind of water (fresh, salty, or sulphur)
say doggo	0	2'	581	281	fresh
stage blue	- 2	170	,		- F
Rand brown		- <del></del>			
limatine	/2'	64			
	<u> </u>				_
					_
					-
For what purpose(s) is the water	to be used?				1uh
Dust buspose (s) is the water				Location of Well	· · · · · · · · · · · · · · · · · · ·
Is water clear or cloudy?				ow show distances of	
Is well on upland, in yalley, or on	hillside?		road and lot in	ine. Indicate north	by arrow.
- Ailling Co					
Drilling firm					
Address Zanank	<u> </u>			1+1	
Name of Driller	72777		& App	,176F	
Address	or R		X APP	e743)	1
	1949 Foresed i des dua con concesso.			C (10)	
Licence Number	•		Markey,	•	1
I certify that the	foregoing			1	~) (v)
statements of fact	are true.		· · · · · · · · · · · · · · · · · · ·	60'	Sax off
Date July 16 Com	of man	, , , , , , ,		60	A 1 1 2 11
	gnature of License	e		· · · · · · · · · · · · · · · · · · ·	
			× N		
rm 5				) )	
				# /	

UTM 11812 411/161410 E 5 R 5 0 0 0 3 5 5 0 N

Elev, 5 R 2 0 4 0 16

The Onto

Form 5 15M-58-4149



The Ontario Water Resources Commission Act, 1957

WATER WELL RECORD

(	) ;	14	्र	3	1
	UNCÉS UNCÉS			•	

	rit wr		Village, Town or		
County or District		Township,	Village, Town or	Show	7.5-9
		dress	pleted 4 day	month	year)
Casing and Screen Record		T		ping Test	
Inside diameter of casing 6 4			vel 29		
Total length of casing 9		1	mping rate		G.P.M.
Type of screen			n of test pumping	. /hr.	
Depth to top of screen			elear or cloudy at	end of test	lear.
Depth to top of screen			nended pumping	rate	G.P.M.
Diameter of finished note.		with	pumping level of	45	
Well Log			Wa	ter Record	
Overburden and Bedrock Record	From ft.	To ft.	Depth(s) at which water(s) found	No. of feet water rises	Kind of water (fresh, salty, sulphur)
sel	8	2	65	36	Fresh.
shale	2	7	-		
Sandstone	7.	69.			_
· .					
For what purpose(s) is the water to be used			<b>Loca</b> In diagram below	show distances	of well from
Is well on upland, in valley, or on hillside		app	road and lot line	Indicate north	h by arrow.
Drilling Firm W.U. Ma	egent				_3/V
Address Fanar	U	miss	igni R.		
Licence Number 104  Name of Driller Stewart W	loodo			3-	الم
Address Lanach				1	
Date hav. 24					72/4
W.V. Muga	nS	. 100	•		

3/7/1 last UT 1/8 4/1/16/010 E 5 R 5 0/0/3/7/5/0 The Ontario Water Rese	ources	Commission &	: Act	35 Nº.	2140
Basin 2 5 R 014 010 WATER WEI  County or District ANARK.  Con. Lot Town	Townsh	village, To	wn or City	Detalen	1 / 966 year) NT
Casing and Screen Record			Pumpin	g Test	
Inside diameter of casing  Total length of casing  Type of screen  Length of screen  Depth to top of screen  Diameter of finished hole	Tes Pur Du Wa	commended pu	eumpingudy at end of	35 30 min test clea	G.P.M.
Well Log					Record
Overburden and Bedrock Record		From ft.	To ft.	Depth(s) at which water(s) found	Kind of water (fresh, salty, sulphur)
Swhen layer of sardstone; sardstone rock. Limestone rock.		25	85	70.	frask.
For what purpose(s) is the water to be used?  Is well on upland, in valley, or on hillside?  Drilling or Boring Firm  Mal M Laughter  Address  Licence Number  Name of Driller or Borer  Address  Date  Octobro 27  (Signature of Licensed Drilling or Boring Contractor)  Form 7 15M-60-4138		In diagram road and	n below show	of Well  v distances of we dicate north by  well  well	Arrow.
				<b>CSD.</b>	\$ 0.00 ₩ 1 € 0.00

OWRC COPY

OWRC COPY

# The Ontario Water Resources Commission Act WATER WELL RECORD

3:416

Water management in	Ontario 1. PRINT ONLY IN SPA 2. CHECK X CORREC	ACES PROVIDED T BOX WHERE APPLICABLE	350327	3501/2	1 Gan	22 23 24
Lanar	k	TOWNSHIP, BOROUGH, CITY, TOWN, VILLAGE RAMPS	3	9 N., BLOCK, TRACT, SURVE	EY, ETC.	LOT 25-27
OWNED CHONAME FO	20.47	D FO II		100	DATE COMPLETED	48-53
		HING RC.	POPIC ELEVATION	RC. BASIN CODE	DAY 23 MO. 2	YR. ZZ
		a a 3151610 4	26	30 31		47
	LOC	G OF OVERBURDEN AND BEDRO	OCK MATERIA	ALS (SEE INSTRUCTIONS)	DE	PTH - FEET
GENERAL COLOUR	COMMON MATERIAL	OTHER MATERIALS		GENERAL DESCRIPTION	FROM	~~~-
Ell	fell	<u> </u>			- O	3
Sray	LinesTone	<u> </u>			3	54
2,						
<u>'</u>						
31 900:	3 19/1 1 1 1 1 1 1 1 1 1 1 1 1 1 1 1 1 1	12/15 1 1 1 1 1 1 1 1 1 1 1 1 1 1 1 1 1 1				
32	14 15	32	43	54	65	75 80
	R RECORD	51 CASING & OPEN HOLE				38 LENGTH 39-40
WATER FOUND AT - FEET	KIND OF WATER	DIAM. MATERIAL THICKNESS FR	OEPTH - FEET	MATERIAL AND TYPE	DEPTH TO T OF SCREE	OP 41-44 80
	FRESH 3 SULPHUR F	STEEL 12 2 Galvanized	0025	8		FEET
1 [	FRESH 3 SULPHUR 19 SALTY 4 MINERAL	3 CONCRETE 4 OPEN HOLE	20-23	61 PLUGGING &	SEALING	RECORD
	FRESH 3 SULPHUR 24	17-18 1 STEEL 19 2		FROM TO MA	TERIAL AND TYPE L	EAD PACKER, ETC.
	FRESH 3 SULPHUR 29 SALTY 4 MINERAL	4 OPEN HOLE 24-25 1 STEEL 26	0084	18-21 22-25		
30-33	FRESH 3 SULPHUR 34 80	2 GALVANIZED 3 CONCRETE		26-29 30-33 80		
PUMPING TEST MET	SALTY 4 MINERAL HOD 10 PUMPING RATE	4 OPEN HOLE		105171011		
71 FUMP	<sup>2</sup> □ BAILER OO	2 GPM 00 15-16 30 17-18	in D	LOCATION O		AND AL
STATIC LEVEL	PUMPING	LEVELS DURING  1 PUMPING 2 RECOVERY	LOT	DIAGRAM BELOW SHOW DISTANCES LINE. INDICATE NORTH BY ARROW	Apple 101	1 /V.
-040	055 055 26-28	29-31 32-34 35-37			APPA	T
IF FLOWING, GIVE RATE	38-41 PUMP INTAKE SE					
RECOMMENDED PUM	GPM.  RECOMMENDED PUMP	FEET 1 CLEAR 2 CLOUDY  43-45 RECOMMENDED 46-49 PUMPING 46-49			320	<b>7</b> 20'
SHALLOW 50-53		FEET RATE OLL GPM.				¥ 30
	54 WATER SUPPLY	5 ABANDONED, INSUFFICIENT SUPPLY		(9		<del></del>
FINAL STATUS	OBSERVATION WELL  3 TEST HOLE		'	2		
OF WELL	4 RECHARGE WELL DOMESTIC	5 🗆 COMMERCIAL		$\tilde{o}$		
WATER	✓ ☐ STOCK 3 ☐ IRRIGATION	6 MUNICIPAL . 7 PUBLIC SUPPLY		12		
USE O	4 ☐ INDUSTRIAL ☐ OTHER	8 COOLING OR AIR CONDITIONING 9 NOT USED		8	e de ""	· · · · · · · · · · · · · · · · · · ·
METHOD	57 1 CABLE TOOL	6 ☐ BORING		85	ye : "	
OF DRILLING	<sup>2</sup> □ ROTARY (CONVENTION  3 □ ROTARY (REVERSE)  4 ■ ROTARY (AIR)			(F. )		
	S AIR PERCUSSION		DRILLERS REMARK			
NAME OF WELL O	CONTRACTOR  ROCK Drill:	as Co.	DATA SOURCE  DATE OF INSPEC	58 CONTRACTOR 59-62	DATE RECE <b>0</b> 103	73 63-68 80
U ADDRESS D 7	40 Jan	9.5	ш	CTION INSPECTOR	X	
NAME OF DIVILLE	R OR BORER	LICENCE NUMBER	REMARKS:		- 7 ,	P
Z Want C	ree Ksayd	DIES //39	OFFICE		26 36	· 7 ·
Whaller	elesalai	es DAY 7 MO 2 YR 13	ō		: 56,56	WI

#### MINISTRY OF THE ENVIRONMENT The Ontario Water Resources Act

31 % E

ATER WELL RECOR

3503311
2202211

MUNICIP. 3.5.0.1	<b>2</b>	CON.	 <u> </u>	22	23	
	D. / E. /	***	LOT		25	

ONTARIO	1. PRINT ONLY IN SPACES PROVIDED 2. CHECK $oxtime  ext{Z}$ correct box where applicable	$\begin{pmatrix} 11 \\ 2 \end{pmatrix}$ $\begin{pmatrix} 3503 \\ 2 \end{pmatrix}$	311 35012	[	
COUNTY OR DISTRICT	TOWNSHIP, BOROUGH, CITY,	TOWN, VILLAGE	CON., BLOCK, TRACT, SURVE	Y, ETC. LOT 25-2	7
Lanark	Ramsay		10	903	
	s 10 Dor	land Crescent, Ot	tawa 6, Ontario	DAY 27 MO 248.53	3
, 2	HING O 13 1	2,9,3 4 0,4,2,0	RC. BASIN CODE		47
	LOG OF OVERBURDEN	AND BEDROCK MATERIA	LS (SEE INSTRUCTIONS)		

		OG OF OVERBURDEN AND BEDROCK		DEPTH	- FEET
ENERAL COLOUR	MOST COMMON MATERIAL	OTHER MATERIALS	GENERAL DESCRIPTION	FROM	то
prown	sand	clay	packed	0	2
brown&red	sand	bpulders	loose	2	8
grey	limestone		soft	8	105
grey	sandstone			105	150
		V. 60.2			
		V s 3			
31 000	NG SINGS	869813   0102812   1 0			111
32	14 15	32 43		65	75
41) WAT	ER RECORD	51 CASING & OPEN HOLE REC	CORD   Z (SLOT NO.)	DIAMETER 34-38 L	ENGTH 3
NATER FOUND	KIND OF WATER	INSIDE WALL DEPT	TO MATERIAL AND TYPE	DEPTH TO TOP	41-44

41	WATER RECORD	[[51]]	CASING & (	OPEN HO	LE REC	ORD	Z (SLOT N
WATER FOUND	KIND OF WATER	INSIDE		WALL	DEPTH	- FEET	
AT - FEET		DIAM. INCHES	MATERIAL	THICKNESS	FROM	то	MATERIA
ებ <b>9</b> 2 <sup>10-15</sup>	FRESH 3 SULPHUR 14 2 SALTY 4 MINERAL	-61	1 STEEL 12 2 GALVANIZED	188	0	-25 <sup>13-16</sup>	Š
<b>149</b> 15-18	1 FRESH 3 SULPHUR 15 2 SALTY 4 MINERAL	5 7/8	3 CONCRETE 4 OPEN HOLE		-25-	2025	61
20-23	1 FRESH 3 SULPHUR 22 2 SALTY 4 MINERAL	06	1  STEEL 19 2  GALVANIZED 3  CONCRETE		2 ~	0150	FROM 10-13
25-28	1   FRESH 3   SULPHUR 2: 2   SALTY 4   MINERAL		, D PIEEE		25	27-30	18-21
30-33	1  FRESH 3  SULPHUR 34	180	2 GALVANIZED 3 CONCRETE				26-29

, i				FEET	
61	PLUGG	IN	G & SEALING	RECORD	
DEPTH SET	AT - FEET		MATERIAL AND TYPE	(CEMENT GROUT, LEAD PACKER, ETC.)	
FROM	то		MATERIAL AND THE		
10-13	14 - 17				
18-21	22-25				
26-29	30-33	80			

$\rightarrow$	PUMPING TEST METHOD	n 10	PUMPING RATE	11-14	DURATION OF PUA	IPING :
71	1		ì		15-16	
	1 PUMP 2	BAILER	0010	GPM.	O. HOUR	S OU MINS
_	STATIC W	VATER LEVEL	25		1 💥 : p	PUMPING
.	LEVEL	END OF PUMPING	WATER LEV	ELS DURING	2 📋 F	RECOVERY
S	19-21	22-24	15 MINUTES	30 MINUTES	45 MINUTES	60 MINUTES
Ĕ	A		26-28	29-31	32-3	35-37
	()10 FEET	<b>040</b> FEET	U4D FEET	<b>040</b> <sub>EET</sub>	() 40 FEE	T 0 40 FEET
PUMPING	IF FLOWING.	38-41			WATER AT END O	F TEST 42
=	GIVE RATE					
È		GPM	1	FEET	1 💢 CLEAR	2 CLOUDY
5	RECOMMENDED PUMP T	TYPE	RECOMMENDED	43-45	RECOMMENDED	46-49
ī	SHALLOW 1		PUMP SETTING A	۲n	RATE OO	
						GPM.
		A		50 FEET	0000	
	50-53	00.3	GPM./FT. SPECII	FIC CAPACITY		SICIENT SUPPLY
	50-53	1 WAY 2 0 OBS		FIC CAPACITY  5 □ ABA 6 □ ABA 7 □ UNF	DONED, INSUFF	
	FINAL STATUS	1 WA 2 G OBS 3 G TES 4 G REC	GPM /FT. SPECII TER SUPPLY SERVATION WELL T HOLE	5 PABA 6 ABA 7 UNF	NDONED, INSUFF	
	FINAL STATUS OF WELL 55-56	1 R WA' 2 G OBS 3 G TES 4 G REC	GPM /FT. SPECII TER SUPPLY SERVATION WELL T HOLE HARGE WELL	FIC CAPACITY  5 □ ABA 6 □ ABA 7 □ UNF	NDONED, INSUFF DONED, POOR ( INJSHED	
	FINAL STATUS OF WELL	1 R WA 2 0 0BS 3 TES 4 REG 6 1 M DOG 2 0 STG	GPM /FT. SPECII TER SUPPLY SERVATION WELL T HOLE HARGE WELL MESTIC OCK	5 D ABA 6 ABA 7 UNF 5: COMMER 6 MUNICIT 7 PUBLIC	NDONED, INSUFF MOONED POOR ( INJSHED CIAL AL SUPPLY	QUALITY
	FINAL STATUS OF WELL STS-50	1  WA 2  OB 3  TES 4  REC 6  STC 3  IRR	GPM /FT. SPECII TER SUPPLY SERVATION WELL T HOLE HARGE WELL MESTIC OCK	5 D ABA 6 ABA 7 UNF 5: COMMER 6 MUNICIT 7 PUBLIC	NDONED, INSUFF MOONED POOR ( INJSHED CIAL AL SUPPLY	QUALITY
	FINAL STATUS OF WELL 55-56	1 WA WA 2 0 083 3 TES 4 REC 2 STC 3 IRR 4 INC	GPM /FT. SPECII TER SUPPLY SERVATION WELL T HOLE HARGE WELL MESTIC OCK	5 D ABA 6 ABA 7 UNF 5: COMMER 6 MUNICIT 7 PUBLIC	NDONED, INSUFF NDOMED POOR ( INJSHED CIAL SUPPLY G OR AR CONDIT	QUALITY
	FINAL STATUS OF WELL STS-50	1 WA WA 2 0 083 3 TES 4 REC 2 STC 3 IRR 4 INC	GPM /FT. SPECII TER SUPPLY SERVATION WELL T HOLE HARGE WELL MESTIC OCK IGATION OUSTRIAL	5 D ABA 6 ABA 7 UNF 5: COMMER 6 MUNICIT 7 PUBLIC	NDONED, INSUFF NDOMED POOR ( INJSHED CIAL SUPPLY G OR AR CONDIT	TIONING
	FINAL STATUS OF WELL STS-50	1	GPM /FT. SPECII TER SUPPLY SERVATION WELL T HOLE HARGE WELL MESTIC CCK DICKTION SUSTRIAL OTHER	FIC CAPACITY  5	NDONED, INSUFF DONED POOR ( INJSHED  CCIAL  SUPPLY G OR AR CONDIT	TIONING
-	FINAL STATUS OF WELL  WATER USE O 1	1	GPM /FT. SPECII TER SUPPLY SERVATION WELL T HOLE CHARGE WELL MESTIC CK IGATION UUSTRIAL OTHER BLE TOOL	FIC CAPACITY  5 P ABM 6 ABM 7 UNF 5: COMMEF 6 MUNICIT 7 PUBLIC COOLING	NDONED, INSUER DONED POOR OF INJSHED  CCIAL  AL SUPPLY G OR AR CONDIT NOT	TIONING
	FINAL STATUS OF WELL  WATER USE O 1	1  WA A B WA A B B B B B B B B B B B B B	GPM /FT. SPECII TER SUPPLY SERVATION WELL T HOLE HARGE WELL MESTIC OCK IGATION SUSTRIAL OTHER SLE TOOL FARY (CONVENTIO	FIC CAPACITY  5 PABR 6 ABR 7 UNF 5 COMMENT 7 PUBLIC 7 PUBLIC 8 COOLING 6 NAL) 7	MODONED, INSUFF DONED POOR OF INJSHED  CIAL  SUPPLY GORAN CONDIT  NOT  BORING DIAMOND	TIONING
	FINAL STATUS OF WELL  WATER USE O 1	1	GPM /FT. SPECII TER SUPPLY SERVATION WELL T HOLE CHARGE WELL MESTIC CK IGATION UUSTRIAL OTHER BLE TOOL	FIC CAPACITY  5 E ABA 6 ABA 7 UNF 5: COMMER 6 MUNICIT 7 PUBLIC COOLING 10 ABA 10 ABA 10 ABA 11 ABA 12 ABA 13 ABA 14 ABA 15 ABA 16 ABA 17 ABA 18 ABA 1	NDONED, INSUER DONED POOR OF INJSHED  CCIAL  AL SUPPLY G OR AR CONDIT NOT	TIONING

IN DIAGRAM BELOW SHOW DISTANCES OF WELL FROM GOAD AND LOT LINE. INDICATE NORTH BY ARROW.  GR 1/19033  DRILLERS REMARKS:	LOCATION OF WELL
gr.	IN DIAGRAM BELOW SHOW DISTANCES OF WELL FROM LOAD AND LOT LINE. INDICATE NORTH BY ARROY.
gr.	
L DRIVLEDG DEVLANCE.	GR 119033

	NAME OF WELL CONTRACTOR	LICENCE NUMBER
OR	Capital Water Supply Ltd.	1558
ACT	Box 490, Stittsville, Onterio.	
H	NAME OF DRILLER OR BORER	LICENCE NUMBER
Z	Walter Kavanagh	
ິວ	SUBMISSION D.  DAY 28	

NLY	DATA SOURCE	58	CONTRACTOR	59-62	DATE RECEIVED	C 4 <b>7</b> 3	63-68	80
E USE O	280 ct	75	<i>4</i> .	INSPECTOR	Til "	I. W.	,	
OFFIC					8	,	WI	

WΙ

07-091

FORM 7

ER WELL RECORD 3503555 2. CHECK 🗵 CORRECT BOX WHERE APPLICABLE COUNTY OR DISTRICT Ramsay Lanazk DATE COMPLETED 12 73 ppleton, Onterio 5 0420 0.03.4.00 LOG OF OVERBURDEN AND BEDROCK MATERIALS (SEE INSTRUCTIONS) DEPTH - FEET GENERAL DESCRIPTION OTHER MATERIALS GENERAL COLOUR COMMON MATERIAL sand & stones packed= 0 6 clay grey medium 6 100 limes tone DIEY 100 134 sands tone hard CESY Ü DOCOGERA SERVICE OF THE PRINCIPAL COLOR OF THE PORT OF 32 SIZE(S) OF OPENING **CASING & OPEN HOLE RECORD** WATER RECORD 51 41 SCREEN KIND OF WATER MATERIAL AND TYPE FRESH 3 SULPHUR
2 SALTY 4 MINERAL STEEL 61 40 25 188 0 2 GALVANIZED CONCRETE FRESH 3 SULPHUR **PLUGGING & SEALING RECORD** 61 06 134 2 SALTY 4 MINERAL DEPTH SET AT - FEET 1 | STEEL MATERIAL AND TYPE 1 FRESH 3 SULPHUR
2 SALTY 4 MINERAL 2 GALVANIZED
3 CONCRETE QS 0134 4 X OPEN HOLE 1 | FRESH 3 | SULPHUR
2 | SALTY 4 | MINERAL 22-25 1 STEEL 1 FRESH 3 SULPHUR
2 SALTY 4 MINERAL 26-29 30-33 80 3 CONCRETE LOCATION OF WELL 01 15-16 00 17-11 HOURS 00 MIN 0015 2 🗌 BAILER IN DIAGRAM BELOW SHOW DISTANCES OF WELL FROM ROAD AND LOT LINE. INDICATE NORTH BY ARROW. PUMPING WATER LEVEL END OF PUMPING 22-24 WATER LEVELS DURING JURING
TES 30 MINUTES
26-28 2 RECOVERY 45 MINUTES 60 MINUTES **25** 25 32-34 26-28 30 MINUTES 29-31 FEET FEET **() 25** 0)6 25 () 25<sup>2</sup> FEET WATER AT END OF TEST W DEEP SETTING OSD FEET

OCO. GPM./FT. SPECIFIC CAPACITY RECOMMENDED **WATER SUPPLY** 5 ABANDONED, INSUFFICIENT SUPPLY **FINAL** OBSERVATION WELL 6 ABANDONED POOR QUALITY **STATUS** ☐ TEST HOLE 7 UNFINISHED OF WELL RECHARGE WELL 1 DOMEST DOMESTIC 6 | MUNICIPAL WATER 3 | IRRIGATION
4 | INDUSTRIAL ☐ IRRIGATION DUBLIC SUPPLY USE OQ COOLING OR AIR CONDITIONING 9 🗆 NOT USED OTHER 6 D BORING
7 DIAMOND CABLE TOOL GR 118 034 **METHOD** ROTARY (CONVENTIONAL) 3 | ROTARY (REVERSE) 8 | JETTING 4 ROTARY (AIR)
5 AIR PERCUSSION **DRILLING** DRILLERS REMARKS ONLY 58 JAN Capital Water Supply Ltd. 1558 28 Oct 74 Stittsville, Ont. R. W. DOYLE Box 490 REMARKS OFFICE Ρ

мо. 13 1 yr.74

MINISTRY OF THE ENVIRONMENT COPY

The Ontario Water Resources Act

31FIE

FORM NO. 0506-4-77

### ATER WELL RECORD

3505276 1 PRINT ONLY IN SPACES PROVIDED 2. CHECK X CORRECT BOX WHERE APPLICABLE OUNTY OR DISTRICT TOWNSHIP, BOROUGH, CITY. 003 10 malle 24 LOG OF OVERBURDEN AND BEDROCK MATERIALS (SEE INSTRUCTIONS) DEPTH - FEET MOST COMMON MATERIAL GENERAL DESCRIPTION OTHER MATERIALS FROM 0 Brown Clay 4)06d noun ayend Sundston 1909 1605 1 1 000 46 135 1 1 100172 1874 1 00652 18 1 1 1 1 1 1 31 41) SIZE(S) OF OPENING CASING & OPEN HOLE RECORD 51 WATER RECORD SCREEN WATER FOUND AT - FEET MATERIAL AND TYPE SULPHUR 22 0 060 SALTY 4 T MINERAL 188 FRESH 3 ] SULPHUR 3 CL CONCRETE 0022 61 **PLUGGING & SEALING RECORD** 06 Z SALTY 4 MINERAL AT - FEET 1 STEEL
2 GALVANIZED 1 FRESH 3 SULPHUR
2 SALTY 4 MINERAL 0065 CONCRETE POPEN HOLE 65, I FRESH 3 SULPHUR
2 SALTY 4 MINERAL 22 STEEL 2 GALVANIZED 1 FRESH 3 SULPHUR
2 SALTY 4 MINERAL OPEN HOLE LOCATION OF WELL 15-16 0 7 17-18 0025 PUMPING RECOVERY IN DIAGRAM BELOW SHOW DISTANCES OF WELL FROM ROAD AND WATER LEVEL END OF PUMPING 22-24 WATER LEVELS DURING INDICATE NORTH BY ARROW 60 MINUTE 930 FEET 830 FEET 830 **930** FEET FFFT IF FLOWING GIVE RATE RECOMMENDED PUMP TYPE RECOMMENDED 43-45 RECOMMENDED Unlage of Applifion FEET RATE POOL PUMP SETTING 35 SHALLOW DEEP 1 WATER SUPPLY S ABANDONED, INSUFFICIENT SUPPLY FINAL 2 OBSERVATION WELL
3 TEST HOLE 6 ABANDONED, POOR QUALITY **STATUS** 7 UNFINISHED **OF WELL** 4 | RECHARGE WELL 1 DOMESTIC 5 COMMERCIAL 2 ☐ STOCK 6 | MUNICIPAL WATERO 3 | IRRIGATION 7 | PUBLIC SUPPLY 8 COOLING OR AIR CONDITIONING
9 NOT USED 4 🔲 INDUSTRIAL USE □ OTHER 6 BORING ¹ ☐ CABLE TOOL TOTALY (CONVENTIONAL)

TOTALY (REVERSE)

TOTALY (AIR)

MAIR PERCUSSION **METHOD** 7 DIAMOND
B DETTING DRILLING 5 9 | DRIVING T 81278 OFFICE USE ONLY 1538 CAPITAL WATER SUPPLY LIO STITTSUILLE CSS.58

## 31FI

Ontario or tr	ironment 1. PRINT ONLY IN	SPACES PROVIDED RECT BOX WHERE APPLICABLE	WA	350 <b>5</b>		<b>ELL</b> 350/2	KE V Ç		RD
COUNTY OR DISTRICT	/ CHECK A CORP	TOWNSHIP, BOROUGH, CI		<u> </u>	CON	BLOCK TRACT, SURV	' X	100	22 23 2 LOT 25.27
	71	\$ <b>/</b> \ 0	msay	/-+	<u></u>	10	DATE COMP		3 10 10 10 10 10 10 10 10 10 10 10 10 10 1
		THING	GARIE	E SEVITION	9a(/ .	BASIN CODE	DAY	по <u>ОЯ</u>	YR.
	M 10 72	17 18	<u> </u>	1 5'40	<u>ත</u>	4011			4
GENERAL COLOUR	L(	DG OF OVERBURDE		OCK MATER				DEPTH	- FEET
GENERAL COLOUR	COMMON MATERIAL	OTHER MA	ATERIALS		GENE	RAL DESCRIPTION		FROM	TO
<i>Q</i> : Δ .	Oroten Fo	er .						0	2,,
9/2	Lines / one							<u> </u>	64
			<del></del>					r. *\	
							17 <sup>2</sup> -	18)	
			·				1.94	- 50/	
					<del></del>				<u> </u>
31) مما	5 1271   0061	4914			. ] . ] . [	111	1 1 1	11 1	
32		<b>/^/ &gt;</b>		]		<u> </u>		<u> </u>	
41) WAT	TER RECORD	51 CASING &	OPEN HOLE	RECORD	Z SIZE	54 IS) OF OPENING IT NO I	65 31-33 DIAMET	ER 34-38	75 80 LENGTH 39-40
WATER FOUND AT - FEET	KIND OF WATER	INSIDE DIAM MATERIAL INCHES	WALL THICKNESS INCHES	DEPTH - FEET	N +SLC	ERIAL AND TYPE		DEPTH TO TOP	FEET 41-44 30
	FRESH 3 SULPHUR 14	06 10-11 1 STSTEEL 2 GALVANIZED	12	13	SC			OF SCREEN	FEET
	FRESH 3 D SULPHUR 19 SALTY 4 D MINERAL	CONCRETE  CONCRETE  CONCRETE  CONCRETE	188	0 0020	61	PLUGGIN	G & SEAL		
20-23	FRESH 3 SULPHUR 24 SALTY 4 MINERAL	17-18   STEEL  GALVANIZED  CONCRETE	19	20	FROM	TO	MATERIAL AND	TYPE LEAD PA	NT GROUT
	FRESH 3 SULPHUR 29 SALTY 4 MINERAL	4 OPEN HOLE  24-25 1 STEEL	26	27-		0-13 14-17 8-21 22-25	<del></del>		
30-33	FRESH 3 SULPHUR 34 80	2 ☐ GALVANIZED 3 ☐ CONCRETE				5-29 30-33 80			
UMPING TEST METI	SALTY 4 MINERAL HOD 10 PUMPING RATE	4 □ OPEN HOLE  11-14 DURATION OF F	PUMPING	1		OCATION	- N/C11		
		70/3 <sub>GPM</sub> но	-16 30 17-18 URS			OCATION O			
STATIC LEVEL	MAIER LEVEL	EVELS DURING 2	PUMPING RECOVERY 5   60 MINUTES			DICATE NORTH BY A		ROM ROAD A	
19-21 19-25 FEET	040 FEET 040 FEE	29-31 3	2-34 35-37 FEET FEET					and	Jon
IF FLOWING. GIVE RATE  RECOMMENDED PUM	38-41 PUMP INTAKE S	1 Pecucar		]		80.7		day	
RECOMMENDED PUN		43-45 RECOMMENDED				17	,	4	11.
SHALLOW	DEEP SETTING C	50 FEET RATE	0/3 срм	]			1		9
FINAL	1 WATER SUPPLY	S [] ABANDONED, INSU		]		/mile)		//	/
STATUS OF WELL	2 OBSERVATION WEL 3 DIEST HOLE 4 DRECHARGE WELL	L 6 ABANDONED, POOI 7 UNFINISHED	R QUALITY			1		//	
55	DOMESTIC 2 STOCK	5 COMMERCIAL 6 MUNICIPAL		11		1	7	7	
WATER USE 💍	3   IRRIGATION 4   INDUSTRIAL	7 Public Supply Cooling or air cond					/	$\parallel$	
	OTHER	° П оо	T USED ,			$\parallel \parallel $			
METHOD	CABLE TOOL CONVENT CONVENT CONVENT					$\parallel$		11	
OF DRILLING	71	9 DRIVING		DRILLERS REM	IADYC	<i>  </i>			
NAME OF WELL C	CONTRACTOR	1.	CENCE NUMBER	l loara		CONTRACTOR 59-62	DATE RECEIVED	\	P 6 7 1 80
ADDRESS	Rock Drilli	ng CalTO	1119	SOURCE DATE OF IN	/SPECTION	1119	0.9	110	19
NAME OF CALLE	OR BORER JOS	ser Ont-	CENCE NUMBER	ISE					
ADDRESS  NAME OF TALE  SIGNATURE OF C.	OCI Deleu ONTECTOR  OF THE ENVIR	Lniers	1119	]   Ji   C7			(, e'e'e!	:	!
9/1	lace than	DAY 28 MO.	9 vr 2	<b>9 5</b>					
MINISTRY	OF THE ENVIR	DUMENT COPY						FORM N	O. 0506-4-77



	BOX WHERE APPLICABLE	3506135	350/2 CON. 1 1/2 22 21
COUNTY OR DISTRICT  ANAKE  OWNER (SURNAME FIRST)  28-47	ADDRESS	AMSAY TWASP	OCK. TRACT. SURVEY ETC  DATE COMPLETED  16.53
	03289 5		DAY_76MO_7UYR_8
LOG	OF OVERBURDEN AND BEDRO	OCK MATERIALS (SEE INS	RUCTIONS
GENERAL COLOUR COMMON MATERIAL	OTHER MATERIALS	GENERAL	DESCRIPTION DEPTH - FEET FROM TO
Brow Shule			07
Brown Limestone			7 63
	·		
	* *		
,			
31 9997617 99636	<i> </i>		
10 14 15 21	CASING & OPEN HOLE	RECORD SIZE(S) C	55 25 F OPENING 31-33 DIAMETER 34-38 LENGTH 39-4
WATER FOUND KIND OF WATER	NSIDE WALL	DEPTH - FEET W MATERIA	INCHES FEI  AND TYPE DEFIN TO TOP 41-44 OF SCREEN
2 C SALTY 4 MINERAL 19 15-18 1 FRESH 3 SULPHUR 19	2 () GALVANIZED 3 () CONCRETE	2 23-16 O	PLUGGING & SEALING RECORD
20-25 1 FRESH 7 SULPHUR 24 2 SALTY 4 MINERAL 2 SALTY 4 MINERAL	26 4 □ OPEN HOLE  17:16 1 □ STEEL  2 □ GALVANIZED  3 □ CONCRETE	20-23 DEPTH SET FROM 10-13	AT FEET CEMENT GROUT  10 MATERIAL AND TYPE (CEMENT GROUT  14-17
25-2:     FRESH 3   SULPHUR (1)	4 [] OPEN HOLE  24-25 1 [] STEEL 26 2 [] GALVANIZED	27-30 18-21	22-25
2   SALTY 4   MINERAL	3 CONCRETE 4 OPEN HOLE	26-29	30-33 80
71 PUMPING TEST METHOD 10 PUMPING RATE	11-14 DURATION OF PUMPING    0		CATION OF WELL
STATIC LEVEL END OF PUMPING  19-21 22-24 IS MINUTES 3  OF 26-28 PUMPING  19-21 05 70 26-28 PUMPING  19-21 05 70 26-28 PUMPING	Z LJ RECOVERY  O MINUTES   45 MINUTES   60 MINUTES		SHOW DISTANCES OF WELL FROM ROAD AND THE NORTH BY ARROW.
	T WATER AT END OF TEST 42		,
TEET FEET FEET FEET FEET FEET FEET FEET	FEET 1 GET 2 GLOUDY  43-45 RECOMMENDED 46-49 PUMPING PUMPING GPM		Asia
50-53			30'
FINAL STATUS OF WELL  FINAL    Water supply	5 ABANDONED, INSUFFICIENT SUPPLY 6 ABANDONED POOR QUALITY 7 UNFINISHED	,	K-M
WATER 2 STOCK 6 3 IRRIGATION 7	COMMERCIAL  MUNICIPAL  PUBLIC SUPPLY COOLING OR AIR CONDITIONING  9 NOT USED	Co	UNTY Rd. 13
METHOD OF DRILLING  57  1	6 BORING  7 DIAMOND  DISTING DRIVING	DRILLERS REMARKS	MISSISSIPPI RIVER
Saunder Well	Duilley 4767	DATA S8 CONT SOURCE DATE OF INSPECTION	4767 11181
ADDRESS  RR # 2 Ampr  NAME OF DELLIER OR BORER  SIGNATURA OF CONTRACTOR	LICENCE NUMBER	S REMAPKS	INSPECTOR OP/LM
SIGNATURE OF CONTRACTOR	SUBMISSION DATE  SUBMISSION DATE  ON 6 MO ON 1 VE 81	OFFICE	CSS.ES

FORM NO. 0506-4-77 FORM



The Ontario Water Resources Act

### WATER WELL RECORD

3506488

			1	1.11			DATE COMP	i e te d	
	toly it	J 200 ( ) 2	<u> 10'                                    </u>	M. note	1 101	30 W	BAY. ZC		VH (2)
	. l. i . i .	1 1	1				. 1	1 a 1 a 1	1 1 11
	7 11 14 10000000000000000000000000000000	OG OF OVERBURDEN AN	ID BEDRO	OCK MATERIA	ALS ISEE INSTA	RUCTIONS			
VERAL COLOUR	MOST COMMON MATERIAL	OTHER MATERIA			GENERAL D	ESCRIPTION	· · · · · · · · · · · · · · · · · · ·	DEPTH FROM	FELT
· · · · · · · · · · · · · · · · · ·						<u> </u>			
F.D.Y	and the same	finet'						$\mathcal{O}$	J
$\frac{1}{2}$	1 1 1 1 1						- · · · · ·		17.5
1	1212904A	***************************************							2:1
13.4	11012811			· · · · · ·				35	104
1					** ***********************************				
			***************************************						
			. :				!!		: .
	0.00		! !	. !			1 1		
LR FOUND	TER RECORD	CASING & OPE		RECORD	Z Stot No	OPENINS	) DIAM,		INGTH 39 40
1 FEET   1 F	THESE TIMESHALL	DIAM MATERIAL FE	100	(4)	S MATERIAL	AND EYPE		TREATS FOR 1907 SERVICE STATES	4: 44
	тисне т <b>і] з</b> агрио <b>н</b>	CONSTREE /	FF 6	20		PLUGGING	8. CEAL	NG PECO	PD PD
6.74	SALTY S () MINERAL SERVICE STATE OF THE SERVICE SERVIC	7 - CHEN HOLE  COLORS  COLORS			DEPTH SELA		CERTAL AND	TYPE CLEMEN	NT GROUT
1 4	FRESH S [] SULPHUR	(> 1.1 tobovett		0 109	0	7	mest	yloul	t /
(1)	SACIY 4 [] MINERAL  TRISH 2 [] SUIPHOR	79 20 CONSTRUCTOR			18 2s	4.2 4.6		#- ····································	
	SALLY	43 Care to House							
- E PUMP	/ [ PAHEN	DOMATION OF POMPS	6			ATION OF			
STATIC	WATER ( END D) WATER ( PUMPING - 124 IS MINUTES	VELS DURING 1 TE PUMPI K 1 RECOV	. FRY	IN DI. LOT I	AGRAM BELOW SI INE INDICATI	HOW DISTANCES E NORTH BY ARR	OF WELL F	ROM ROAD AN	10
30	FO THE PER	* ナン ! ナン …	FO"						N.
SIVE HATE	TZ AL PUMP INTAKE	ET AT WATER AT END OF TEST	, .					آ سمر	-7,101
RECOMMENDED PUM	PUM"	RECOMMENDED							\; '
51 SHATLOW	PLOSED SETTING	CONTRACTOR OF CONTRACTOR	РM				10 1 1 1 1 1 1 1 1 1 1 1 1 1 1 1 1 1 1	riji Na	
FINAL	WATER SUPPLY 2 OBSERVATION WEL	. [] ABANDONED INSUFFICIEN L G ABANDONED POUR QUALT	NT SUPPLY		28 H	) (1) (1)	1	×11.	
STATUS OF WELL	TEST HOLE  RECHARGE WELL	, [] UNFINISHED			k ≛` v t	د. جمع			
WATER	- (4" nomestic - 11 stock	() COMMERCIAL  [] MINICIPAL							
USE	[] INRIGATION [] INDUSTRIAL [] OTHER	<ul> <li>7 El public nopply</li> <li>8 El contano de aires notedana</li> <li>11 not une</li> </ul>	1			1 - 3	/		
METLION	() CABLE TOOR	. Laterature					1 1		
METHOD OF DRILLING	☐ ROTARY (CONVENT ☐ ROTARY (REVERSE ☐ ROTARY (A)R)		1				,	\	
DIMELING.	Q'AIR PER A SON	LI DRILLS		DROTTERS, REMARK				\	
LECTURY	onepayor 11 B	Delly it	SHEER STATE	ON K			066	05.8	5""
ADDRESS)	326 All	month of the	V Contraction	i iii	1			<u>ነሳ ዲጀ . (`)</u>	اوجا
NAME OF DRIVE	, ,	~ · · · · · · · · · · · · · · · · · · ·	esquer :	SE US		İ			
HUNATURE OF C	อดูเซลี้ เอล	COMPANIES DATE		0.1			(	CSS.	ES
· .		en de la companya de La companya de la co		13					

### Ministry of the 19

## The Ontario Water Resources Act WATER WELL RECORD

	IN SPACES PROVIDED PRECT BOX WHERE APPLICABLE	3507356 NUNICIP CON.	
COUNTY OR DISTRICT	TOWNSHIP, BOROUGH, CITY, TOWN-VILLAGE	CON. BLOCK, TRACT, SURVEY ETC.	LOT 25-27
	Q.		OMPLETED X YEX
	NG RC	ELEVATION RC BASIN CODE II	"
T 2 M 10 12	LOG OF OVERBURDEN AND BEDRO	OCK MATERIALS (SEE INSTRUCTIONS)	
GENERAL COLOUR MOST	OTHER MATERIALS	GENERAL DESCRIPTION	DEPTH - FEET FROM TO
COMMON MATERIAL			B 10
Sand			10 18
clay			1824
grey Lines To	e		24 78
V /			:
31			
32 10 41 WATER RECORD	51 CASING & OPEN HOLE	43 54 65  RECORD 2 515:51 OF OPENING 31-33 DI	75 ED  AMETER 34-38 LENGTH 39-40
WATER FOUND KIND OF WATER	INSIDE WALL THICKNESS	DEPTH - FEET COMMATERIAL AND TYPE	INCHES FEET
10-13 1 2 FRESH 3   SULPHUR 14	10-11   GESTEEL 12	13-16	OF SCREEN
15-18 1 BL FRESH 3 SULPHUR 19 40 2 SALTY 4 MINERAL	64 - CONCRETE	O 29 61 PLUGGING & SE	
20-23 1   FRESH 3   SULPHUR 24 2   SALTY 4   MINERAL	17 6 I STEEL 19 2 GALVANIZED 3 CONCRETE	FROM TO MATERIAL	LEAD PACKER, ETC.)
25-26 1   FRESH 3   SULPHUR 29 2   SALTY 4   MINERAL		27:30 5 2 9 09	near grant.
30-33 1   FRESH 3   SULPHUR 34	2 ☐ GALVANIZED 3 ☐ CONCRETE 4 ☐ OPEN HOLE	26-29 30-33 80	
PUMPING TEST METHOD 10 PUMPING R	ATE 11-14 DURATION OF PUMPING	866/ LOCATION OF WE	LL
71   PUMP 2   BAILER   STATIC   WATER LEVEL   25	12 GPM 15-16 50-18 1 52 PUMPING	IN DIAGRAM BELOW SHOW DISTANCES OF WE	
LEVEL PUMPING WATER  19-21 22-24 15 MINUT		LOT LINE INDICATE NORTH BY ARROW.	$\mathcal{A}_{\ell}$
	1-28		1
GIVE RATE	FEET 1 DCLEAR 2 CLOUDY		/'
RECOMMENDED PUMP TYPE RECOMMEN PUMP SETTING	DED 43-45 RECOMMENDED 46-49 PUMPING ARTE 12 GPM		,
50-53		60	
FINAL STATUS    WATER SUPPLY   DISSERVATION W			
OF WELL 4   RECHARGE WELL	_	250	
WATER 2 STOCK 3 IRRIGATION	6 MUNICIPAL 7 PUBLIC SUPPLY	\ \ \ \ \ \ \ \ \ \ \ \ \ \ \ \ \ \ \	
USE 4   INDUSTRIAL   OTHER	DOCUMENT OF AIR CONDITIONING  OUT OF THE CONDITIONING		
METHOD 2 GABLE TOOL 2 ROTARY (CONV	6   BORING ENTIONAL) 7   DIAMOND		
OF 3 GROTARY (REVER	RSE) 8   JETTING 9   DRIVING		
S AIR PERCUSSIO	N UCENCE NUMBER	DATA SB CONTRACTOR 59-62 DATE RECEI	VED 63-68 80
	Dilling 6Hd 1119	SOURCE PART OF INSPECTION INSPECTOR	00286
RR R 2 Ja2	DOL ONT	W O REMARKS	
& halace	Desauloies 1119	[   m   ]	CSS.ES
Wallace on	DAY 10 NO. 2 VISE	OFFICE	
MINISTRY OF THE ENVIRONM	MENT COPY		FORM NO. 0506—4—77 FORM 7



MINISTRY OF THE ENVIRONMENT COPY

#### The Ontario Water Resources Act

#### WATER WELL RECORD

Ontario Environment			
1. PRINT ONLY IN S	PACES PROVIDED	507885 Municip	22 23 24
COUNTY OR DISTRICT	TOWNSHIP, BOROUGH, CITY, TOWN, VILLAGE	CON. BLOCK, TRACT, SURVEY ETC	LOT 75-27
I Ania A u	KHMSHY	DATE COM	,
	? 3 ALMONI	ELEVATION RC MASIN CODE II	13 MO 5 YR. 82
1 S N 5 12	17 19 24 25	25 30 31	11111111
	G OF OVERBURDEN AND BEDROCK	MATERIALS (SEE INSTRUCTIONS)	
GENERAL COLOUR COMMON MATERIAL	OTHER MATERIALS	GENERAL DESCRIPTION	DEPTH - FEET FROM TO
BROWN CLAY	STONE'S		0' 8'
GREY LIMISTONS			8' 78'
GREY BLACK GRE	Y LIMESTONE		78 116'
	A STATE OF THE STA		~
31.			
32 (415)			METER 36-28 LENGTH 39-40
WATER RECORD WATER FOUND KIND OF WATER	DIAM MATERIAL THICKNESS	H - FEET W	INCHES FEET DEPTH TO TOP 41.44 30
AT - FEET SULPHUR 14	I INCHES   FROM	TO MATERIAL AND TYPE	DEPTH TO TOP 41.44 30 OF SCREEN
	6/11 GALVANIZED 1.88	20 SEA	
20-23	6" - 10 OPEN HOLE 22"	20-23 DEPTH SET AT - FEET MATERIAL A	
2 SALTY 1 MINERAL	GALVANIZED  CONCRETE  OPEN HOLE	10-17 (9-17)	
25-23   FRESH 5 SULPHUR TS	24-77   STEEL 26	27-30 18-21 22-25	-
30-37   FRESH   SULPHUR 34 C	CONCRETE  OPEN HOLE	26.29 30-33 80	
PUMPING TEST METHOD 19 PUMPING RATE		LOCATION OF WE	LL
71 : PUMP 2 XO BAILER	3 GPM	IN DIAGRAM BELOW SHOW DISTANCES OF WEL	L FROM ROAD AND
LEVEL PUMPING WATER L	EVELS DURING 2 ☐ RECOVERY    30 MINUTES   45 MINUTES   60 MINUTES	LOT LINE. INDICATE NORTH BY ARROW.	$   \begin{bmatrix}     1 \\     \end{bmatrix} $
19-21 22-24 IS MINUTES 26-2 26-2 26-2 26-2 26-2 26-2 26-2 26-	29 31 35 32-34 35-37 FEET 35 FEET /	LOT LINE INDICATE NORTH BY ARROW.	
IF FLOWING.  GIVE RATE  RECOMMENDED PUMP TYPE  RECOMMENDED PUMP PUMP  PUMP	SET AT WATER AT END OF TEST 42	15 R. 10	
RECOMMENDED PUMP TYPE RECOMMENDED PUMP	D 43 25 RECOMMENDED 46-45		
SHALLOW DEEP SETTING	(D) FEET RATE GPM	, of ( 10 to	
FINAL 54 WATER SUPPLY	3 ABANDONED, INSUFFICIENT SUPPLY	Appleton	
STATUS	LL 3 ABANDONED, POOR QUALITY 7 UNFINISHED	40	
OF WELL 4 RECHARGE WELL  55.38 V DOMESTIC	3 ☐ COMMERCIAL	*	
WATER ₹ ☐ STOCK	5 MUNICIPAL 6 PUBLIC SUPPLY		
USE   INDUSTRIAL   OTHER	3 ☐ COOLING OR AIR CONDITIONING 3 ☐ NOT USED	1	
CABLE TOOL	BORING		•
METHOD  OF  ROTARY (CONVEN			07/125
DRILLING    ROTARY (AIR)	DRIVING 3142	RILLERS REMARKS:	07435
NAME OF WELL CONTRACTOR	LICENCE NUMBER	DATA 50 CONTRACTOR 59-62 DATE RECENT	VEO 030687 ·· 82
ADDRESS 2.0 0 0.00	WILL DAYLLING 3412		· · · · · · · · · · · · · · · · · · ·
NAME OF DRILLER OR BORER	LICENCE NUMBER	D REMARKS	
SIGNATURE OF CONTRACTOR / 1.	91V A6 10 3/1/2 2		CSS.ES
MuchaelKova	may DAY 14 MO 5 YR 1   8		



The Ontario Water Resources Act

FORM NO. 0506 (11/86) FORM 9

#### ATER WELL RECOR

3508641 2. CHECK 🗵 CORRECT BOX WHERE APPLICABLE OUNTY OR DISTRICT TOWNSHIP, BOROUGH CITY, TOWN TRACT, SURVEY 3 10 Ramsay DATE COMPLETED yr. <u>88</u> DAY 28 MO 11 K2L 3Bl Fenerty Court, Kanata, Ontario 1 1 1 LOG OF OVERBURDEN AND BEDROCK MATERIALS (SEE INSTRUCTIONS) DEPTH MOST COMMON MATERIAL OTHER MATERIALS GENERAL DESCRIPTION GENERAL COLOUR FROM TO 0 3 Soft Shale Black 3 18 Soft Limestone Gray 18 99 Medium Hard Limestone Gray 31 32 **CASING & OPEN HOLE RECORD** WATER RECORD 51 SCREEN 41 DEPTH WATER FOUND AT - FEET KIND OF WATER WALL THICKNESS INCHES 10 FRESH 3 □ SULPHUR 4 □ MINERALS 6 □ GAS 13 1 Steel
2 Galvanized
3 Concrete
4 Open Hole
5 Plastic 0 21 6 1/4 .188 89 3 SULPHUR
4 MINERALS
6 GAS 1 \_ FRESH **PLUGGING & SEALING RECORD** 61 2 SALTY 1 STEEL
2 GALVANIZED
3 CONCRETE
4 GOPEN HOLE
5 PLASTIC 1 | FRESH 3 SULPHUR
4 MINERALS
6 GAS FROM 99 21 6 1 | FRESH 1 STEEL
2 GALVANIZED
3 CONCRETE
4 OPEN HOLE
5 PLASTIC Z SALTY 1 🗍 FRESH 2 D SALTY LOCATION OF WELL 71 15-16 2 🔲 BAILER HOURS AN DIAGRAM BELOW SHOW DISTANCES OF WELL FROM ROAD AND LOT LINE INDICATE NORTH BY ARROW. WATER LEVEL END OF PUMPING PUMPING STATIC LEVEL WATER LEVELS DURING HOT LINE 60 MINU River mississippi 65 FEET 65 FEET 65 FEE PUMPI 1 KCLEAR 43-45 RECOMMENDED PUMPING RATE 65 FEET RECOMMENDED PUMP TYPE RECOMMENDED PUMP SETTING ☐ SHALLOW DEEP 1 water supply
2 observation well 🛊 🗌 ABANDONED, INSUFFICIENT SUPPLY FINAL ▲ □ ABANDONED POOR QUALITY **STATUS** 7 UNFINISHED OF WELL A [] RECHARGE WELL 9 DEWATERING DOMESTIC 5 COMMERCIAL 6 MUNICIPAL NO HOUSE WATER 3 | IRRIGATION 7 D PUBLIC SUPPLY • COOLING OR AIR CONDITIONING

• NOT USED USE 4 📋 INDUSTRIAL C OTHER ■ BORING I CABLE TOOL +Pitless METHOD 2 ROTARY (CONVENTIONAL)
3 ROTARY (REVERSE) 7 DIAMOND ■ ☐ JETTING Adaptor 38391 CONSTRUCTION 4 🔲 ROTARY (AIR) ■ □ DRIVING Dead End OTHER DRILLERS REMARKS DATE RECEIVED DATA SOURCE 58 **DEC 21** Capital Water Supply Ltd. 1558 CONTRACTOR NO USE Stittsville, Ontario KOA 3GO ALMARIA OFFICE T0097



Ontario	1. PRINT ONLY IN S	SPACES PROVIDED ECT BOX WHERE APPLIC	CABLE 11	35	0966	1	350,12		<u> </u>	
COUNTY OR DISTRICT			mfay	GE .		CON E	BLOCK, TRACT, SURVE	Y ETC		3 25-27
			6	Titt	e ville	· Br	K	DAY 25	MO	14-53 2 YR 20
<u> </u>			6	RC. ELI	EVATION		BASIN CODE			
1 2 N	LC	OG OF OVERBU	RDEN AND BE	OROCK N		S (SEE IN	STRUCTIONS)			
GENERAL COLOUR	MOST COMMON MATERIAL		HER MATERIALS				L DESCRIPTION		DEPTH FROM	FEET TO
950/	linestone								0	138
0 /			-							
										<del> </del>
			- <del></del>							
31		111111	1,,,11,1,			البا	11111	بينا ليل		
32			32	ليا ليا	Щ	البل		65		75 10
	R RECORD	51 CASI	NG & OPEN HO	LE RECO		Z (SLOT	OF OPENING	31-33 DIAMETE	R 34-38	FEET
WATER FOUND AT - FEET	RESH 3 SULPHUR	DIAM MAT	ERIAL THICKNESS INCHES	FROM	10	SCR	RIAL AND TYPE	C	DEPTH TO TOP OF SCREEN	41-44 30 FEET
115	ALTY 4   MINERALS 6   GAS	2 GALV 3 CONG 4 OPEN	ANIZED		22	61	PLUGGIN	G & SEALI	NG REC	ORD
132 20 5	RESH 3 DSULPHUR 24	17'18 1 STEE	19 L	0	20-23	DEPTH S	SET AT - FEET	MATERIAL AND 1	TYPE (CEN	MENT GROUT PACKER, ETC )
2 _ S	ALTY 6 GAS	3 □ cond 4 □ oper 5 □ plas	CRETE N HOLE STIC		27-30	2	00	Cones	Ve	rout
2	ALTY 6 GAS	24-25 1 D STEE 2 D GALV 3 D CON	VANIZED Crete		27-30	26-				
2 🗆 S	ALTY 6 GAS	4 □ OPEI 5 □ PLAS	ATION OF PUMPING			<u> </u>	00171001	05 WELL		
71 PUMPING TEST METHOD		/O GPM _	15-16 	17-18 MINS	UN DIA		OCATION (			AND
LEVEL	VATER LEVEL 25 END OF WATER PUMPING 22-24 15 MINUTES	LEVELS DURING	PUMPING RECOVERY  45 MINUTES   60 MINU	TES	LOT LI		ICATE NORTH BY	ARROW.		
	20 20			35-37 FEET						
IF FLOWING. GIVE RATE  RECOMMENDED PUMP	38-41 PUMP INTAKI	7.	TER AT END OF TEST	A2					Sn	edales
RECOMMENDED PUMP	TYPE RECOMMEND	ED 43-45 REC	HPING .	46-49 GPM					1	pr. 11
50-53									3	
FINAL STATUS	1 WATER SUPPLY 2 DESERVATION W	ELL . B 🔲 ABANDO	NED, INSUFFICIENT SUI ONED POOR QUALITY	PPLY			\$ .	o Ki	<i>-</i> •	<i>//</i>
OF WELL	3 TEST HOLE		RING		•	19	of '	2711 —	//	
WATER	1 DOMESTIC 2 STOCK 3 IRRIGATION	5 COMMERCIA 6 MUNICIPAL 7 PUBLIC SUP	PLY		•					
USE	4   INDUSTRIAL OTHER	COOLING OF	A AIR CONDITIONING							N. S. Parker
METHOD 57	1 CABLE TOOL 2 ROTARY (CONVE		BORING DIAMOND							
OF CONSTRUCTION	3   ROTARY (REVER	SE) • 🗆	JETTING DRIVING						48	8216
NAME OF WELL CO	S AIR PERCUSSION	· · · · · ·	WELL CONTRAC	TOR'S	DATA		CONTRACTOR 53.6	2 DATE RECEIVED	404	63-64 40
	- Rock D	silling a	LICENCE NUMB	No No	DATE OF INSPE	CTION	III9	JAN	181	1991
AN CA	#2 Las	per C	WELL TECHNIC		REMARKS					
NAME OF WELV	y Kerr	. Л спамие	LICENCE NUME	900				9	-	FFS
o signature of	acido Su	DAYO		<u>,2</u> ) [5			···		US:	5 (11 /96) E09M 0
MINISTRY C	F THE ENVIRO	La company						FO	HM NO. 050	6 (11/86) FORM 9



Ontario	1. PRINT ONLY IN	SPACES PROVIDED	11	35	1025	2 350	اع دُد	N <sub>L</sub>	
COUNTY OR DISTRIC		TOWNSHIP, BOROUGH C				CON . BLOCK. TRACT.	Part of		3
		12	9 9		1 11/1	10.70	DATE COMP	7 NO 3	"",9 <u>_</u>
		<u> </u>	<u>. ب</u>	RC. ELE	VATION	RC BASIN CODE	11		
1 2	M 10 12	17 18	1 1 1 24	25 26	<u> </u>	30 31			,
	MOST	OG OF OVERBURDE		ROCK M		GENERAL DESCRIPTI			- FEET
GENERAL COLOU	COMMON MATERIAL	OTHER N	MATERIALS			- CENTRAL DESCRIPTION		FROM	10
Brown.	Jand					ine /		0	8
Brown	himestone.				F 0	14-1		8	65-
Brown	Limestric.					rand			63
,			<i>)</i> ن		.5				
				,					
	4								
31	سإلبلبلب إس	ىا لىلىلىل		سإل	1111				
32	14 15	1 2 2 2 2 2 2 2 2 2 2 2 2 2 2 2 2 2 2 2	. OFFN 1131	<u>니 ᆬ니</u>		SIZE(S) OF OPENING	31-33 DIAM	ETER 34-38	1 75 40 LENGTH 39-40
WATER FOUND	ATER RECORD	INSIDE MATERIAL	& OPEN HOL	DEPTH	FEET	Z (SLOT NO )	_	OEPTH TO TOP	FEET 41-44 10
AT - FEET 10-13	FRESH 3 SULPHUR 14	INCHES	INCHES	FROM	- '° }}¢	n Harteniae and the		OF SCREEN	FEET
30-60	6 □ GAS  1 □ FRESH 3 □ SULPHUR 19	2 GALVANIZE 3 CONCRETE			21	61 PLU	GGING & SEA	LING REC	ORD
	2	5 PLASTIC  17-18   DSTEEL 2 DGALVANIZE	19	0	20.23	DEPTH SET AT - FEET FROM TO	MATERIAL AN		MENT GROUT PACKER, ETC I
	2 SALTY 4 MINERALS 6 GAS	3 □ CONCRETE 4 □ OPEN HOLE				0 10-13 3 14	" Rock	C47	Hings ement
	2 SALTY 6 GAS	24-25 1 STEEL 2 GALVANIZE	26 ED		27-30	3 21	25 77PE	10 C	ement
	I FRESHE 3 SULPHUR 34 2 SALTY 6 GAS	4 □ OPEN HOL 5 □ PLASTIC	E			20.23			
71 PUMPING TEST	T METHOD 10 PUMPING RA	25-GPN	15-16 17	-18			ON OF WE		
STATIC	WATER LEVEL 25 END OF WATER	LEVELS DURING	HOURS MI PUMPING RECOVERY		IN DIAGR	IAM BELOW SHOW DI	STANCES OF WELL	L FRON ROAD	AND TOTAL
	PUMPING 19-21 22-24 15 MINUTE 24			1 1		e de la companya de La companya de la co		11	
U IF FLOWING.	FEET 2.4 FEET 7	FEET FEET WATER AT		EET 4Z					High
IF FLOWING. GIVE RATE  RECOMMENDE	GPM	FEET 1 C		-49			( 4/		18/2
SHAI	D PUMP TYPE RECONMENT PUMP SETTING	DED 43-45 RECOMMEI PUMPING RATE	<b>.</b>	PM		/	130		va y
50-53	54			=			Y		
FINAL	ORSERVATION W		INSUFFICIENT SUPPL POOR QUALITY	·			1. E.	MOOH	
OF WEI	LL 4   RECHARGE WEL	L DEWATERING				To de la constante de la const	1 1		A
WATE	ss-se i d domestic 2 stock 3 lirrigation	5 COMMERCIAL 6 MUNICIPAL 7 PUBLIC SUPPLY	71				11	116	1.10
USE	4   INDUSTRIAL   OTHER	■ COOLING OR AIR				1//	13/		27
	57 1 CABLE TOOL	€ □ BOR		-		1 5/ //	W.		
METHO OF	3   ROTARY (REVE		TING			13/1	Sui!	0.0	0064
CONSTRUC	CTION 4   ROTARY (AIR) 5   AIR PERCUSSIO		SING OTHER	DR	LLERS REMARKS	/ \ ( 1/			8961
1 1 10	VELL CONTRACTOR		WELL CONTRACTO		DATA SOURCE	se contractor	3 7 DATE RECEI	R 221	992 ****
CONTRACTOR OF STREET	01016	ž.	1) J O /	SE ON	DATE OF INSPECT	ION INS	PECTOR		
NAME OF	WELL TECHNICIAN	170 N B	WELL TECHNICIA	N'S	REMARKS				_
NO SIGNATUR	E OF TECHNICIAN CONTRACTO			Serice Series			6	SSF	S
Bay	yd bane	DAY 20	No YR/	2					06 (11/86) FORM 9
MINÍ	STRY OF THE ENVII	RONMENT COPY							

Print only in spaces provided.

Mark correct box with a checkmark, where applicable.

3512629

Municipality	Con.			•			
35012	CON	1_1_	11	_	Ŀ	<u> </u>	ļ
10 14	15			>>	21	34	

			l 2 ·				10	14 15		22 25 24
								block tract survey, etc. Lot 2		
Lanark		Mississippi Address	Mississippi Mills - Ramsay Address			10 3 Date 48-53				
			135 Willian	St. R.	R. #3 A	lmonte.	ntari	completed	8 day 6 m	onth <b>QQ</b> ear
1 2	T M	10 12	Northing			OA LAO	asin Code		111	iv
			OVERBURDEN AND B	EDROCK MA	TERIALS (se	e instruction	ns)			47
General colour	Most common mat	terial	Other materia	s		General de	scription		Dep	oth – feet To
Brown Sand			Boulders							
			DOUTGELS							6_
Gray	Limeston	e							6-	75
						***				
			•							
									-	-
31				للسال		السا ا		سا لس	بلبلن	ا لىل
	4 15		32	43	<u> </u>	54		65		75 80
Water found	TER RECORD  Kind of water	51 Inside	CASING & OPEN HO	LE RECORD Depth -	feet Z	Sizes of open (Slot No.)	ing 31-	33 Diameter	34-38 Length	
at - feet	Fresh <sup>3</sup> Sulphur <sup>14</sup>	diam inches	Material thickness inches	From	To W	Material and t	/De		inches  Depth at top o	feet
59 2	Salty 6 Gas	6 1/4	Steel 12 Galvanized Concrete	0	22"     5					feet
15–18 1	Tresh Sulfsuphur 19   Minerals   Gas		☐ Open hole ☐ Plastic			PI	UGGING	& SEALIN	IG RECORE	
20-23 1 ☐ Fresh 3 ☐ Sulphur 24			Steel 19	20-23	Anr	ular space		☐ Abandonme		
25-28 1	Salty 6 Gas	6 1/84	☐ Concrete ☐ Open hole ☐ Plastic	22	I H	Pepth set at - fee   From	Materia	al and type (Ce	ement grout, ben	itonite, etc.)
2 [	Salty 6 Gas	24-25 1	☐ Steel <sup>26</sup> ☐ Galvanized		27-30	21 02		ated -	Hole Pl	ug (4)
30-33	] Fresh <sup>3</sup> ☐ Sulphur <sup>34</sup> <sup>60</sup> 3 ☐ Sulphur <sup>34</sup> ☐ Minerals 3 ☐ Gas	3 4	☐ Concrete ☐ Open hole				-33 80			
			Plastic							·
71 Pumping test me		25 GPM	Duration of pumping 17-18¶ Hours Mins			LOCAT	ION OF V	VELL		2
Static level er	Static level Water level end of pumping 25 Water levels during 1 Pumping			]	n diagram belo ndicate north l	ow show dist by arrow.	ances of v	vell from ro	ad and lot lin	ie. 🖈
19-21	22-24 15 minutes 26-28	30 minutes 29-31	45 minutes 60 minutes 32-34 50 minutes 35-3	, ] ]					,	/
23 1 10 mm	50 feet 32 geet ate 38-41 Pump intake se	24 * 5 Net	24 feet 2313 (Meet Water at end of test	41					/	
MP .	GPM GPM	feet	🗌 Clear 🙀 Cloudy		Willian	m St	reet			چ
1	pump type Recommended pump setting		Recommended 46-49 pump rate		1	16' 15			7 .	1.11 26kg
50-53	X	55 feet	5 GPM	<b>∃</b>	,	16/1	15'4 <b>'</b> \		16	<b>10</b> %
FINAL STATUS	ply 5 Abandone		oply <sup>9</sup> ☐ Unfinished	]			1		\ \	7.
<sup>2</sup>	on well <sup>8</sup> Abandoned 7 Abandoned	d (Other)	10 ☐ Replacement well		4		<b>,</b> ,		1	
4 ☐ Recharge		· ·			1	., -	- 1		/	
WATER USE		al	9 ☐ Not used		Hous	e#135	•		1	
2 ♣ Stock 3 ☐ Irrigation 4 ☐ Industrial	6 ☐ Municipal 7 ☐ Public sup 8 ☐ Cooling &:		10 🗌 Other							
	_			_[]					į	
METHOD OF Co	ONSTRUCTION 57  S Air percuss onventional) 6 Boring	sion	9 Driving						1	
I ³ ∐ Rotarv (re	verse) 7 🗆 Diamond		<sup>10</sup> ☐ Digging <sup>11</sup> ☐ Other					•	1948	62
4 Rotary (air	r) ß 🗍 Jetting					<del></del>				~ <b>_</b>
Name of Well Contra	actor		Well Contractor's Licence No	Data source		ontracctor		62 Date recei		63-68 80
Addressital V	Water Supply Lt	:d.	1558	NO Date of	inspection	1 5 5	8 stor	JIII	0 9 19	99
P.O. Box	490 Stittsvil	le, Ont	ario K2S 1A6 Well Technician's Licence No	NSE		,, ispec				
	_			. Remark	S				17000	700
S. Miller Signature of Technic	ian/Contractor	- 11 - 1 <sub>11</sub>	T0097 Submission date	NINISTRACTOR REPORTS					CSS.E	230
Selly	war of		day <b>9</b> mo 6 yr <b>9</b> 9					r	0506 (07/94) Fro	nt Form 9
2 - MINI	ISTER OF ENVIRO	NMENT 8	& ENERGY COPY						,550 (01/84) FTQ	an runny

County or District		Township/Borough/City/T		Con block	tract survey	y, etc. Lo	3
		Address			Date completed	laz G	**************************************
21	u	Northing [ ]	RC Elevation	RC Basin Code		toay n	iv
2	LOG O	F OVERBURDEN AND BEDR	OCK MATERIALS (see inst	ructions)			4.
General colour	Most common material	Other materials		eneral description		Dept From	h - feet To
0104	linestone					D	42
3 <sub>4</sub> 7	San Isla					412	87
				<del>\</del>			
				A-7-7-1			
					***		
					A 100 10 10 10 10 10 10 10 10 10 10 10 10		<del> </del>
31						<u> </u>	
32		1 22		1 1 1 1 1 1 1 1 1 1 1 1 1 1 1 1 1 1 1 1	L 65		1111
	RECORD 51 Inside	CASING & OPEN HOLE F	RECORD S Depth - feet S	izes of opening 31 Blot No.)	-33 Diameter	34-38 Leng	yth <sup>39,40</sup>
at - feet	Kind of water diam inches	Material thickness inches	Depth - feet From To 13-16  M	laterial and type		Depth at top	
60 2 5	64   Minerals	2 ☐ Galvanized 3 ☐ Concrete					feet
76	Minerals Gas	5 Plastic P	0 22 61	PLUGGING  Annular space		RECORD	
<sup>20-23</sup>	Fresh 3 Sulphur 24 Salty 6 Gas Sulphur 29	2 Galvanized 3 Concrete 4 Zr Open hole	O Zo From	th set at - feet Mater	rial and type (Ce		
25-28 1 D F	2 🖂 Culphur 20 (1 -)[:	1 ☐ Steel 26	27-30	-13 <b>2</b> <sup>4-17</sup> (5)	neaty	out	
30-33 1 🗆 F	Fresh <sup>3</sup> Sulphur <sup>34</sup> <sup>60</sup>	2 ☐ Galvanized 3 ☐ Concrete 4 ☑ Open hole	7 - 02	-29 30-33 80			
	Gas Gas	5 Plastic					
Pumping test metr	Bailer GP	1E 16 17.19	In diagram below	LOCATION OF No show distances of		nad and lo	nt line
	er level of pumping Water levels during  22.24 15 minutes 30 minutes 30 minutes 26.28	Pumping 2 Defectorery 31 45 minutes 32-34 60 minutes 35-37	Indicate north by		n won nom	oud und ic	· · · · · · · · · · · · · · · · · · ·
	$7a \mid a \mid b$						小
If flowing give rate	Pump intake set at	Water at end of test  □ Clear  □ Cloudy					/ <del> </del> /
Recommended pum	np type Recommended 43-			/			
Shallow 50-53	PDeep 40 fr	eet S GPM					
FINAL STATUS (		t supply 9 🔲 Unfinished	100				
1	7  Abandoned (Other)	ty <sup>10</sup> □ Replacement well	EX	\			
WATER USE	55-56		- Jan	\			
Domestic Stock	5 Commercial 6 Municipal	9 Dot use			ď	-11	
3 ☐ Irrigation 4 ☐ Industrial	<ul> <li>7 ☐ Public supply</li> <li>8 ☐ Cooling &amp; air condition</li> </ul>	ing				n	
	DNSTRUCTION 57 5 Mair percussion	<sup>9</sup> ☐ <b>D</b> riving		\\.		-	
1  Cable tool 2  Rotary (conv	rentional) <sup>6</sup> ☐ Boring rse) <sup>7</sup> ☐ Diamond	Digging  Other		A.		217	<b>014</b>
<sup>4</sup> ☐ Rotary (air)	<sup>8</sup> Jetting					211	OII
Name of Well Contract	lor 2 k Dains / 1-	Well Contractor's Licence No.	Data 58 Contribution	actor	Date rece		2000
Address	> T WILL	[ <u>6.1</u> ]	Date of inspection	Inspector	1001	~ ± L	
Name of Well Technicia	an Juspen Unt	Well Technician's Licence No.	Remarks			~~~	
\ \ \ \ \ \ \ \ \ \ \ \ \ \ \ \ \ \ \		T2121				227	ESO

2 - MINISTRY OF THE ENVIRONMENT COPY

0506 (11/98) Front Form 9

Ministry of the Environment

2 - MINISTRY OF THE ENVIRONMENT COPY

Print only in spaces provided.

Mark correct box with a checkmark, where applicable.

3513234

11

Municipality	Con.	
35012	CON	110
1.1 1.1	46	22 12 21

		×								
County or District	t	Township/Borough/City/T	own/Village	Con block tract survey,	etc. Lot					
12000	) <del> </del>	Address A	7		48-53					
		PR 3	ALDIONI	completed '	イター / の スで式 day month year					
21	U I	Northing	RC Elevation RC	C Basin Code ii	iii iv					
1 2	M - 0 1		OCK MATERIALS (see instruc	31	4/					
0		Other materials		Depth - feet						
General colour	Most common material	Other materials		/ /	From To					
Drown	Dand	Clay	191	ke d	G 6					
Black	bines tine	/.	Layene	1 Loose	6 19					
Black	Limestine		/	Fland	19 86					
***										
	1,1,1,1,1,1,1									
				]						
31										
32	4 15	32	43	65	1 1 1 1 1 1					
1	ER RECORD 51	CASING & OPEN HOLE F	Depth - feet Sizes (Slot I		34-38 <b>Length</b> 39-40					
Water found at - feet	Kind of water diam inches	Material thickness	From To		Ches feet Depth at top of screen 30					
	Tresh       3 ☐ Sulphur       14 ☐ 10-11         3 ☐ Sulphur       14 ☐ 10-11         4 ☐ Minerals       10-11         Gas       10-11	1 Steel 12 2 Galvanized	13-16 OS	iai and type	feet					
15-18 1 [	Fresh 3 Sulphur 19	3 ☐ Concrete 4 ☐ Open hole								
20.23	J Salty 6 ☐ Gas	1 Steel 19	20-23 61	PLUGGING & SEALING F  Annular space	RECORD Abandonment					
ן ין	☐ Fresh 4 ☐ Minerals ☐ Salty 6 ☐ Gas	2 Galvanized 3 Concrete 4 B Open hole	Depth se	et at - feet Material and type (Cem	ent grout, bentonite, etc.)					
25-28 1 [	Fresh <sup>3</sup> Sulphur <sup>29</sup>	5 Plastic	27-30	14-17 TV02	10					
20.22	Gas Gas Go Sulphur 34 60	2 Galvanized 3 Concrete	18-21	22.25 Ge me.	a †					
2 [	☐ Fresh 4 ☐ Minerals ☐ Salty 6 ☐ Gas	<sup>6</sup> 4 ☐ Open hole 5 ☐ Plastic	26-29	30-33 80						
Pumping test n	nethod 10 Pumping rate 11			00471011 0511/51 1						
71 1 Pump 2	☐ Bailer // GF	PM 15-16 17-18 Hours Mins	1	OCATION OF WELL now distances of well from roa	ad and lot line.					
	end of pumping Water levels during	1 Pumping 2 Recovery	Indicate north by arr	OW.	\\\\\\\\\\\\\\\\\\\\\\\\\\\\\\\\\\\\\\					
	13 mildles 26-28	45 minutes 32-34 60 minutes 35-37			Nerxit					
If flowing give r	29.61	feet feet feet Water at end of test	1 2		` //					
PC S	GPM 1	feet Clear Cloudy  Recommended 46-49	2.7 m		<i>\$</i> /					
Recommended p	pump setting	pump rate  / GPM			<b>Y</b> /					
₹ -53										
FINAL STATUS		nt supply 9 🖂 Unfinished		. 1/						
₩ater sup Observati Test hole	7  Abandoned (Other)	ity <sup>10</sup> ☐ Replacement well		ILCREATE &						
☐ Recharge	e well <sup>8</sup> Dewatering			l le						
WATER USE	55-56 5 Commercial	9 ☐ Not use								
<ul><li></li></ul>	7 Public supply	10 Cther		/ 1/2	75 7					
☐ Industrial	8 🗌 Cooling & air condition	ing		\ \	(F.					
	CONSTRUCTION 57	9 C Driving	3		a statement					
Cable too	onventional) <sup>6</sup> Boring	9		\						
□ Rotary (a					217775					
Name_of Well Cont	ractor	Well Contractor's Licence No.	Data 58 Contractor	r 59-62 Date receive	ed 63-68 80					
1304	O CAME KO	0 1567	source  Date of inspection	567 MAR	1 6 2001					
Address	0/1472.	0.17	Date of inspection	Inspector						
Name of Well Tech	nician / 100	Well Technician's Licence No.		_1						
Po/C	ician/Contractor	Submission date	Remarks		000 504					
BALLON	1 damener.	Submission date 3,000	Ž		CSS.ES1					
					0506 (11/98) Front Form 9					

Environment

2 - MINISTRY OF THE ENVIRONMENT COPY

Print only in spaces provided.

Mark correct box with a checkmark, where applicable.

3513908

Municipality	Con.	1			٥	ľ
10 14	15		 22	2 23	24	

0506 (07/00) Front Form 9

			T	Darate LOV	Γουνώ Λ /:H			Con bloc	k tract survey,	etc I	ot <sup>25-27</sup>
County or District  Lanark				Borough/City/ issippi			av	10	ik tract survey,	Cic.	4
Lenera		<b></b>	Address						Date		48-53
			Box 57		nte, O		KOA 1AO		completed 1	Oday 9	month Obar
21	Zone	Easting	]	Northing I		RC Eleva	ition RC	Basin Code	; ; ; ; ; ; ; ; ; ; ; ; ; ; ; ; ; ; ;	111	
2	M 10	12	ERBURDEN	AND DEDD	OCK BAAT	25 26	30	31			47
	1	J OF OVE		<del></del>	OCK WA	EUINES 186		description	· · · · · · · · · · · · · · · · · · ·	Dep	th - feet
General colour	Most common material		Otne	r materials			General			From	То
brown	Clay		St	ones	·					0	16
Green	Shale									16	70
	··· <del>-</del>			· · · · · · · · · · · · · · · · · · ·				• ··· • · · · · · · · · · · · · · · · ·	. <u></u>	70	
Gray	Limestone		_ <del></del> .	······································	· · · · · · · · · · · · · · · · · ·		-		· · · · · · · · · · · · · · · · · · ·	70	75
·				<u></u>					<u> </u>		
										- ·- ·- ·- ···	
<u> </u>											
····				<u></u>		<u>.                                    </u>	· · · · · · · · · · · · · · · · · · ·	- ··· · ·			
<u> </u>	<u></u>	<del></del>		· · · · · · · · · · · · · · · · · · ·			· · ·	<u>-</u> <u>-</u>			
							·				
	Nic	te: C	sing wa	s left	1.5 fo	et ahou	e aram	d leve	1		
<del>-</del>	146						A A PANTI	Y C.			
		<u> </u>	t time o	or orill	.IIQ.	1 1 1	<u> </u>	1 1 1	[	<u>                                     </u>	1 1 1
31			] [					<u> </u>			
32	14 15		32		43		54		65		75 8
	ER RECORD 51	C/	ASING & OF	PEN HOLE I Wall	RECORD Depth	- feet	Sizes of (Slot No.)	-	31-33 Diameter		n <b>gth</b> 39-40
Water found at - feet	Kind of water d	am ches	Material	thickness inches	From	То	Material :	and type	<u> </u>	Depth at to	n of screen 3
i .	☐ Fresh 3 ☐ Sulphur 14 ☐ Minerals ☐ Salty ☐ Gas		Steel 12 Galvanized	-188	0	22135		and type		Departació	41-44
09 N	Fresh 3 Sulphur 19	3 🗆	Concrete Open hole					·- ·		<u>-</u>	feet
	☐ Salty 6 ☐ Gas	5 🗆	Plastic			20-23	·		G & SEALING		
	☐ Fresh <sup>3</sup> ☐ Sulphur <sup>24</sup> ☐ Minerals	2 🗆	Steel Galvanized Coperate				Depth set a	t - foot		Abandon	
25.76	Salty 6 Gas 5	7/8 4 🗅	Concrete Copen hole Plastic		22.5	75	From	10	iterial and type (Cer		
i i	☐ Fresh <sup>3</sup> ☐ Sulphur <sup>29</sup> ☐ Minerals ☐ Gas	24-25 1	Steel 26			27-30	210-13 18-21	0 <sup>4-17</sup> G	routed -	Cemen	<u>t (3)</u>
30-33 1 [	Sulphur 34 60	3 🗆	Galvanized Concrete				26-29	30-33 80		· <del></del>	•••
2 [	☐ Salty 6 ☐ Gas		Open hole Plastic				2025	30 30 30	*·		
Pumping test r	method <sup>10</sup> Pumping rate	11-14 D	uration of pumpir	ng		······································					<del></del>
71 1 X Pump 2	□ Bailer 15		Hours	17-18 Mins	1	In diagram		CATION O	of well from ro	nad and k	ot line
Static level	Water level end of pumping  25  Water levels during	1 🙀 Pi	umping 2	☐ Recovery	1	Indicate n	orth by arrov	V.	01 41011 110111 10	a a a a	ot mio.
Static level	22-24 15 minutes 30 mi	nutes 45	5 minutes 32-34	60 minutes 35-37							
31 5 feet If flowing give	40 feet 73 feet 60	) feet	50 feet	<b>40</b> feet							
If flowing give		feet	ater at end of tes						T		
Recommended		43-45	☐ Clear Recommended	Cloudy 46-49							
☐ Shallow	pump setting 50	) feet	pump rate	5 GPM			<del></del>				
50-53							اع		3	>	KO'
FINAL STATU		ficient supply	y <sup>9</sup> □ Unfinish	ed					Ĺ	20	1
<sup>2</sup> ☐ Observat	tion well 6 🗆 Abandoned, poor	quality	10 🗆 Replace					63	IAO	64	
4 ☐ Recharge	•	,						الإ	15×		
WATER USE	5 <b>5-56</b>						-		9		
Domestic 2 Domestic	5 🔲 Commercial 6 🗍 Municipal		9 🔲 Not use	********************************		401000000000000000000000000000000000000		<u> </u>	- l Ú		
3 ☐ Irrigation 4 ☐ Industrial	· · · · · · · · · · · · · · · · · · ·	ditioning									
	<u> </u>	<del>-</del> .	AHLA TO THE								
METHOD OF	CONSTRUCTION 57 ol 5 Air percussion		<sup>9</sup> □ Driving			<del></del>					
<sup>2</sup> ☐ Rotary (c	conventional) 6 🗖 Boring		10 Digging			F	RIVEN R	ld.		~ · ·	
<sup>4</sup> <b>∰</b> Rotary (a	•					•	- <b>*</b>			251	)407
L		<del>. •</del>			1 1 18	-	sa   Contractor		59-62 Date rece	ved	63-68 8
Name of Well Cont			Well Contracto		Data sour		58 Contractor	5 2	nct	_	2002
Capital Address	Water Supply Ltd	•	1558	3	Date	e of inspection		Inspector	<u> </u>	<u> </u>	-VUE
P.O. Bo	x 490 Stattsville	e, Ont	ario K29	3 1A6	८ _						
Name of Well Tech	hnician		Well Technicia	ın's Licence No.		narks					
S. Mill Signature of Techr			TOO97 Submission da	<del></del>	SIS					· <b>**</b> ** (45)	to me come and
Signature of Techn			day 10 mo		Z					. e 4	er i Sari i i i i i i i i i i i i i i i i i i



Measurements recorded in:

Ministry of the Environment

Well Tat Tag#: A175285

Well Record

Regulation 903 Ontario Water Resources Act
Page / of /

1100	ocation (Street Number/Name)	Township	Lot	Concess	ion				
County/District/Mu	ANK Zone Easting Northing	City/Town/Village  Apple to Apple to Municipal Plan and Subsection	olot Number	Province Ontario Other	Postal Code				
Overburden and	Bedrock Materials/Abandonment				Dan	th (m/ft)			
General Colour	Most Common Material	Other Materials	General Description	n	From  Oep	To			
(,, , , , , , , , , , , , , , , , , ,			100 S-C			うつ			
Depth Set at ( <i>m/i</i>	Annular Space  Type of Sealant Use	d Volume Placed	Results of W  After test of well yield, water was:	ell Yield Testin					
From To	[14] 사람들은 14 14 14 15 15 15 15 15 15 15 15 15 15 15 15 15	volume Flaced (m³/ft³)	Clear and sand free  Other, specify	Time Water Lev		ecovery Water Level (m/ft)			
	Cenent gro	<u>ut</u> / 1/13	If pumping discontinued, give reason:						
				1 70.1		14.4			
			Pump intake set at (m/ft)	2 11.4	2	12.5			
Method of	Construction	Well Use	Pumping rate (l/min_LGPM)	3 12.45	3	10.95			
☐ Cable Tool ☑ Rotary (Convention	☐ Diamond ☐ Public onal) ☐ Jetting ☑ Domestic	☐ Commercial ☐ Not used ☐ Municipal ☐ Dewatering	Duration of pumping	4 13,35	\$ 4	9,71			
☑ Rotary (Reverse) ☐ Boring	☐ Driving ☐ Livestock	☐ Test Hole ☐ Monitoring	hrs + min	5 15.5	*******************************	9.01			
Air percussion	☐ Irrigation ☐ Industrial	Cooling & Air Conditioning	Final water level end of pumping (m/ft) $16664$	1 15.76		8,23			
Other, specify	Other, <i>specii</i> Construction Record - Casing	Status of Well	If flowing give rate (I/min / GPM)	15 16.16	83000 <b> </b> 100000 6000 6000 <b> </b> 30	8.2			
Inside Open		pth ( <i>m/ft</i> )	Recommended pump depth (m/ft)	20 16.19	20	8.17			
	ete, Plastic, Šteel) <i>(cm/in)</i> From	To Replacement Well  Test Hole	Recompaended pump rate	25 /6.2	3 25	8.14			
6   31	eel 14' O	Recharge Well  Dewatering Well	(Vmin(GPN)) 10	30 /6.2	1 30	8.13			
		☐ Observation and/or Monitoring Hole	Well production (I/min (GPM))	40 /6.41		8.11			
		Alteration (Construction)	Disinfected?	50 1605		8.09			
		Abandoned, Insufficient Supply	Yes No	60 1660	60	8.07			
Outside	Construction Record - Screen  Material De	Dandoned, Poor pth ( <i>m/ft</i> ) Water Quality	Please provide a map below following	ell Location instructions on the	back.				
Diameter (Plastic,	Galvanized, Steel) Slot No. From	To Abandoned, other, specify	OM TON		1				
///		Other, specify		Section 1	N				
			1 2		•				
Vater found at Der	Water Details Oth Kind of Water: Fresh Unteste	Hole Diameter ed Depth (m/ft) Diameter			in and the second s	MOME			
	as Other, specify	From To (cm/in)  — (cm/in)		15th	1	\ K.			
7	oth Kind of Water: Fresh Untesterated Intesterated Interview Inter	3d 0 40 /0							
	oth Kind of Water: Fresh Unteste	ad 40 /4 6		480 River	MT				
	as Other, <i>specify</i> Well Contractor and Well Technic	ian Information			Commence and the second contract of the secon	Parkindonan Makapekan Kerkanan			
usiness Name of V <b>Nardvark Ori</b>		Well Contractor's Licence No.							
	Street Number/Name)	Municipality  Gueson	Comments:	······································		\\\\\\\\\\\\\\\\\\\\\\\\\\\\\\\\\\\\\			
ovince <b>)</b> N	Postal Code Business E-mail A	ddress	Well owner's Date Package Delivered						
ıs.Telephone No. <i>(ir</i>	nc. area code) Name of Well Technician		Well owner's Date Package Delivered information package	Audit No.Z	stry Use	en en elle lenn av alle 🗰 la litta elle litte attende elle elle			
ell Technician's Licen	oce No. Signature of Technician and/or (	Syle Submitted	delivered Date Work Completed Yes						
337		20151105	DNo 20/5/0/	2-4 Dec	24	4015			
06E (2007/12)      © Qເ	ueen's Printer for Ontario, 2007	Ministry's Copy							



# **Appendix 3**

- Certificates of Analysis for Water Samples (TW1 to TW3)
- Certificates of Analysis for Water Samples (Offsite Wells)

## **Certificate of Analysis**



Client: Paterson Group

154 Colonnade Rd South

Nepean, ON K2E 7T7

Attention: Mr. Jamie Blakely

PO#: 15962

Invoice to: Paterson Group Page 1 of 5

 Report Number:
 1513000

 Date Submitted:
 2015-07-09

 Date Reported:
 2015-07-17

 Project:
 PH2723

 COC #:
 52218

#### Dear Jamie Blakely:

Р	Please find	d attac	hed th	e anal	ytica	l results	for v	our sam	ples. If	you	have an	v q	uestions re	garding	a this r	eport,	please	do no	ot hesit	ate to	o call	(61:	3-72	7-56	92

Report Comments:	
APPROVAL:	<u></u>
	Shyla Monette
	Team Leader, Inorganics

All analysis is completed in Ottawa, Ontario (unless otherwise indicated).

Exova Ottawa is accredited by CALA, Canadian Association for Laboratory Accreditation to ISO/IEC 17025 for tests which appear on our CALA scope of accreditation. It can be found at http://www.cala.ca/scopes/2602.pdf.

Exova (Ottawa) is certified and accredited for specific parameters by OMAFRA, Ontario Ministry of Agriculture, Food and Rural Affairs (for farm soils). Licensed by Ontario MOE for specific tests in drinking water.

Exova (Mississauga) is accredited for specific parameters by SCC, Standards Council of Canada (to ISO 17025)

# **Certificate of Analysis**



Client: Paterson Group

154 Colonnade Rd South

Nepean, ON

K2E 7T7

Attention: Mr. Jamie Blakely

PO#: 15962

Invoice to: Paterson Group

Report Number: 1513000
Date Submitted: 2015-07-09
Date Reported: 2015-07-17
Project: PH2723
COC #: 52218

Group	Analyte	MRL	Units	Lab I.D. Sample Matrix Sample Type Sampling Date Sample I.D.  Guideline	1187383 Water 2015-07-09 TW1 WS1	1187384 Water 2015-07-09 TW1 WS2
<u> </u>	Hardness as CaCO3	1 1	mg/L	OG-100	383*	392*
Calculations	Ion Balance	0.01	mg/L	00-100	1.02	1.02
	TDS (COND - CALC)	1	mg/L	AO-500	520*	530*
General Chemistry	Alkalinity as CaCO3	5	mg/L	OG-500	329	343
20	Cl	1	mg/L	AO-250	53	56
	Colour	2	TCU	AO-5	<2	<2
	Conductivity	5	uS/cm		800	815
	F	0.10	mg/L	MAC-1.5	0.39	0.32
Group Calculations General Chemistry  Metals  Nutrients Phenols Subcontract	N-NO2	0.10	mg/L	MAC-1.0	<0.10	<0.10
	N-NO3	0.10	mg/L	MAC-10.0	0.72	0.73
	рН	1.00		6.5-8.5	7.94	7.98
	SO4	1	mg/L	AO-500	40	36
	Turbidity	0.1	NTU	AO-5.0	2.7	0.2
Metals	Ca	1	mg/L		94	96
	Fe	0.03	mg/L	AO-0.3	<0.03	<0.03
	K	1	mg/L		7	7
	Mg	1	mg/L		36	37
	Mn	0.01	mg/L	AO-0.05	<0.01	<0.01
	Na	2	mg/L	AO-200	31	32
Nutrients	Total Kjeldahl Nitrogen	0.1	mg/L		<0.1	<0.1
Phenols	Phenols	0.001	mg/L		<0.001	<0.001
Subcontract	DOC	0.5	mg/L	AO-5	75.4*	71.2*
	N-NH3	0.01	mg/L		0.02	0.02
	S2-	0.02	mg/L	AO-0.05	<0.02	<0.02
	Tannin & Lignin	0.1	mg/L		<0.1	<0.1

#### Guideline = ODWSOG

#### \* = Guideline Exceedence

All analysis completed in Ottawa, Ontario (unless otherwise indicated by \*\* which indicates analysis was completed in Mississauga, Ontario).

Results relate only to the parameters tested on the samples submitted.

Methods references and/or additional QA/QC information available on request.

# **Certificate of Analysis**



Client: Paterson Group

154 Colonnade Rd South

Nepean, ON

K2E 7T7

Attention: Mr. Jamie Blakely

PO#: 15962

Invoice to: Paterson Group

Report Number: 1513000
Date Submitted: 2015-07-09
Date Reported: 2015-07-17
Project: PH2723
COC #: 52218

### **QC Summary**

Analyte	Blank	QC % Rec	QC Limits											
Run No 290173 Analysis/Extraction Date 20	)15-07-10 <b>Analyst</b> K	_A												
Method EPA 200.8														
Iron	<0.03 mg/L	95	92-107											
Manganese	<0.01 mg/L	100	94-106											
Run No 290241 Analysis/Extraction Date 2015-07-11 Analyst C_F														
Method C SM2130B														
Turbidity <0.1 NTU 99 73-127														
Run No 290251 Analysis/Extraction Date 2015-07-11 Analyst SKH														
Method M SM3120B-3500C														
Calcium	<1 mg/L	102	90-110											
Potassium	<1 mg/L	100	87-113											
Magnesium	<1 mg/L	98	76-124											
Sodium	<2 mg/L	109	82-118											
Run No 290304 Analysis/Extraction Date 2015-07-13 Analyst NP														
Method C SM4500-NO3-F														
N-NO2	<0.10 mg/L	107	80-120											
N-NO3	<0.10 mg/L	92	80-120											
Run No 290342 Analysis/Extraction Date 20	015-07-13 <b>Analyst</b> A	ET												

#### Guideline = ODWSOG

\* = Guideline Exceedence

All analysis completed in Ottawa, Ontario (unless otherwise indicated by \*\* which indicates analysis was completed in Mississauga, Ontario).

Results relate only to the parameters tested on the samples submitted.

Methods references and/or additional QA/QC information available on request.

# **Certificate of Analysis**



Client: Paterson Group

154 Colonnade Rd South

Nepean, ON

K2E 7T7

Attention: Mr. Jamie Blakely

PO#: 15962

Invoice to: Paterson Group

 Report Number:
 1513000

 Date Submitted:
 2015-07-09

 Date Reported:
 2015-07-17

 Project:
 PH2723

 COC #:
 52218

### **QC Summary**

Analyte	Blank	QC % Rec	QC Limits												
Method C SM4500-H+B															
Alkalinity (CaCO3)	<5 mg/L	104	90-110												
Conductivity	<5 uS/cm	100	90-110												
F	<0.10 mg/L	101	90-110												
рН	6.03	100	90-110												
Run No 290540 Analysis/Extraction Date 2015-07-16 Analyst AET															
Method C SM2120C															
Colour	<2 TCU	95	90-110												
Run No 290567 Analysis/Extraction Date 2015-07-15 Analyst NP															
Method SM 4110															
Chloride	<1 mg/L	100	90-110												
SO4	<1 mg/L	103	90-110												
Run No 290603 Analysis/Extraction Date 20	Run No 290603 Analysis/Extraction Date 2015-07-14 Analysi AET														
Method SUBCONTRACT P-INORG															
DOC	<0.5 mg/L	99													
N-NH3	<0.01 mg/L	100													
Phenols	<0.001 mg/L	92	69-132												
S2-	<0.02 mg/L	104													
Tannin & Lignin	<0.1 mg/L	90													

#### Guideline = ODWSOG

\* = Guideline Exceedence

All analysis completed in Ottawa, Ontario (unless otherwise indicated by \*\* which indicates analysis was completed in Mississauga, Ontario).

Results relate only to the parameters tested on the samples submitted.

Methods references and/or additional QA/QC information available on request.

# **Certificate of Analysis**



Client: Paterson Group

154 Colonnade Rd South

Nepean, ON

K2E 7T7

Attention: Mr. Jamie Blakely

PO#: 15962

Invoice to: Paterson Group

Report Number: 1513000
Date Submitted: 2015-07-09
Date Reported: 2015-07-17
Project: PH2723
COC #: 52218

## **QC Summary**

Analyte	Blank	QC % Rec	QC Limits
Total Kjeldahl Nitrogen	<0.1 mg/L	101	81-126

## **Certificate of Analysis**



Client: Paterson Group

154 Colonnade Rd South

Nepean, ON K2E 7T7

Attention: Mr. Jamie Blakely

PO#:

Invoice to: Paterson Group Page 1 of 2

Report Number: 1513010
Date Submitted: 2015-07-09
Date Reported: 2015-07-11
Project: PH2723
COC #: 52218

#### **Dear Jamie Blakely:**

P	lease f	ind	attac	hed	the	analy	∕tica	l resi	ılts	for yo	ur sam	ples. If	you	have an	y q	uestions re	gardin	g this	repor	t, ı	please d	lo n	ot he	sitate	e to (	call	(613	3-72	7-56	<del>3</del> 2)

Report Comments:

APPROVAL:

Krista Quantrill

Laboratory Supervisor, Microbiology

All analysis is completed in Ottawa, Ontario (unless otherwise indicated).

Exova Ottawa is accredited by CALA, Canadian Association for Laboratory Accreditation to ISO/IEC 17025 for tests which appear on our CALA scope of accreditation. It can be found at http://www.cala.ca/scopes/2602.pdf.

Exova (Ottawa) is certified and accredited for specific parameters by OMAFRA, Ontario Ministry of Agriculture, Food and Rural Affairs (for farm soils). Licensed by Ontario MOE for specific tests in drinking water.

Exova (Mississauga) is accredited for specific parameters by SCC, Standards Council of Canada (to ISO 17025)

## **Certificate of Analysis**



Client: Paterson Group

154 Colonnade Rd South

Nepean, ON

K2E 7T7

Attention: Mr. Jamie Blakely

PO#:

Invoice to: Paterson Group

Report Number: 1513010
Date Submitted: 2015-07-09
Date Reported: 2015-07-11
Project: PH2723
COC #: 52218

Group	Analyte	MRL	Units	Lab I.D. Sample Matrix Sample Type Sampling Date Sample I.D.  Guideline	1187401 Water 2015-07-09 TW1 WS1	1187402 Water 2015-07-09 TW1 WS2
Microbiology	Escherichia Coli	0	ct/100mL	MAC-0	0	0
	Total Coliforms	0	ct/100mL	MAC-0	0	0

## **Certificate of Analysis**



Client: Paterson Group

154 Colonnade Rd South

Nepean, ON K2E 7T7

Attention: Mr. Jamie Blakely

PO#: 15963

Invoice to: Paterson Group Page 1 of 5

Report Number: 1513209

Date Submitted: 2015-07-13

Date Reported: 2015-07-21

Project: PH2723

COC #: 52220

#### Dear Jamie Blakely:

Р	Please find	d attac	hed th	e anal	ytica	l results	for v	our sam	ples. If	you	have an	v q	uestions re	garding	a this r	eport,	please	do no	ot hesit	ate to	o call	(61:	3-72	7-56	92

Report Comments:	
APPROVAL:	<u></u>
	Shyla Monette
	Team Leader, Inorganics

All analysis is completed in Ottawa, Ontario (unless otherwise indicated).

Exova Ottawa is accredited by CALA, Canadian Association for Laboratory Accreditation to ISO/IEC 17025 for tests which appear on our CALA scope of accreditation. It can be found at <a href="http://www.cala.ca/scopes/2602.pdf">http://www.cala.ca/scopes/2602.pdf</a>.

Exova (Ottawa) is certified and accredited for specific parameters by OMAFRA, Ontario Ministry of Agriculture, Food and Rural Affairs (for farm soils). Licensed by Ontario MOE for specific tests in drinking water.

Exova (Mississauga) is accredited for specific parameters by SCC, Standards Council of Canada (to ISO 17025)

# **Certificate of Analysis**



Client: Paterson Group

154 Colonnade Rd South

Nepean, ON

K2E 7T7

Attention: Mr. Jamie Blakely

PO#: 15963

Invoice to: Paterson Group

 Report Number:
 1513209

 Date Submitted:
 2015-07-13

 Date Reported:
 2015-07-21

 Project:
 PH2723

 COC #:
 52220

Group	Analyte	MRL	Units	Lab I.D. Sample Matrix Sample Type Sampling Date Sample I.D.  Guideline	1187964 Water 2015-07-13 TW2 WS1	1187965 Water 2015-07-13 TW2 WS2
Calculations	Hardness as CaCO3	1	mg/L	OG-100	346*	348*
	Ion Balance	0.01	-		0.96	0.97
	TDS (COND - CALC)	1	mg/L	AO-500	449	460
General Chemistry	Alkalinity as CaCO3	5	mg/L	OG-500	322	316
	Cl	1	mg/L	AO-250	30	34
	Colour	2	TCU	AO-5	11*	11*
	Conductivity	5	uS/cm		691	707
	F	0.10	mg/L	MAC-1.5	0.33	0.31
	N-NO2	0.10	mg/L	MAC-1.0	<0.10	<0.10
	N-NO3	0.10	mg/L	MAC-10.0	0.16	0.23
	рН	1.00		6.5-8.5	7.98	7.91
	SO4	1	mg/L	AO-500	37	37
	Turbidity	0.1	NTU	AO-5.0	1.0	1.6
Metals	Ca	1	mg/L		89	90
	Fe	0.03	mg/L	AO-0.3	0.18	0.16
	K	1	mg/L		3	3
	Mg	1	mg/L		30	30
	Mn	0.01	mg/L	AO-0.05	<0.01	<0.01
	Na	2	mg/L	AO-200	18	19
Nutrients	Total Kjeldahl Nitrogen	0.1	mg/L		0.2	0.1
Phenols	Phenols	0.001	mg/L		<0.001	<0.001
Subcontract	DOC	0.5	mg/L	AO-5	70.3*	73.0*
	N-NH3	0.01	mg/L		0.02	0.03
	S2-	0.02	mg/L	AO-0.05	<0.02	<0.02
	Tannin & Lignin	0.1	mg/L		<0.1	<0.1

#### Guideline = ODWSOG

#### \* = Guideline Exceedence

All analysis completed in Ottawa, Ontario (unless otherwise indicated by \*\* which indicates analysis was completed in Mississauga, Ontario).

Results relate only to the parameters tested on the samples submitted.

Methods references and/or additional QA/QC information available on request.

# **Certificate of Analysis**



Client: Paterson Group

154 Colonnade Rd South

Nepean, ON

K2E 7T7

Attention: Mr. Jamie Blakely

PO#: 15963

Invoice to: Paterson Group

Report Number: 1513209

Date Submitted: 2015-07-13

Date Reported: 2015-07-21

Project: PH2723

COC #: 52220

### **QC Summary**

Analyte	Blank	QC % Rec	QC Limits									
Run No 290480 Analysis/Extraction Date 20	15-07-15 <b>Analyst</b> K	_A										
Method EPA 200.8												
Iron	<0.03 mg/L	99	92-107									
Manganese	<0.01 mg/L	99	94-106									
Run No 290496 Analysis/Extraction Date 20	Run No 290496 Analysis/Extraction Date 2015-07-15 Analyst AET											
Method C SM2130B												
Turbidity	<0.1 NTU	93	73-127									
Run No 290517 Analysis/Extraction Date 2015-07-15 Analyst AET												
Method C SM4500-H+B												
Alkalinity (CaCO3)	<5 mg/L	102	90-110									
Conductivity	<5 uS/cm	101	90-110									
F	<0.10 mg/L	101	90-110									
рН	6.11	100	90-110									
Run No 290540 Analysis/Extraction Date 20	15-07-16 <b>Analyst</b> A	ET										
Method C SM2120C												
Colour	<2 TCU	95	90-110									
Run No 290561 Analysis/Extraction Date 20	Run No 290561 Analysis/Extraction Date 2015-07-16 Analyst SKH											
Method M SM3120B-3500C												

#### Guideline = ODWSOG

\* = Guideline Exceedence

All analysis completed in Ottawa, Ontario (unless otherwise indicated by \*\* which indicates analysis was completed in Mississauga, Ontario).

Results relate only to the parameters tested on the samples submitted.

Methods references and/or additional QA/QC information available on request.

# **Certificate of Analysis**



Client: Paterson Group

154 Colonnade Rd South

Nepean, ON

K2E 7T7

Attention: Mr. Jamie Blakely

PO#: 15963

Invoice to: Paterson Group

 Report Number:
 1513209

 Date Submitted:
 2015-07-13

 Date Reported:
 2015-07-21

 Project:
 PH2723

 COC #:
 52220

## **QC Summary**

Analyte	Blank	QC % Rec	QC Limits
Calcium	<1 mg/L	102	90-110
Potassium	<1 mg/L	104	87-113
Magnesium	<1 mg/L	99	76-124
Sodium	<2 mg/L	103	82-118
Run No 290572 Analysis/Extraction Date 20	015-07-16 <b>Analyst</b> H	C_A	
Method EPA 200.8			
Iron	<0.03 mg/L	94	92-107
Manganese	<0.01 mg/L	97	94-106
Run No 290653 Analysis/Extraction Date 20	15-07-17 <b>Analyst i</b>	NP	
Method C SM4500-NO3-F			
N-NO2	<0.10 mg/L	93	80-120
N-NO3	<0.10 mg/L	93	80-120
Run No 290719 Analysis/Extraction Date 20	015-07-16 <b>Analyst</b>	SCM	
Method SUBCONTRACT P-INORG			
N-NH3	<0.01 mg/L	100	
Run No 290720 Analysis/Extraction Date 20	015-07-16 <b>Analyst</b>	SCM	
Method SUBCONTRACT P-INORG			
DOC	<0.5 mg/L	105	
Run No 290721 Analysis/Extraction Date 20	015-07-16 <b>Analyst</b> S	SCM	

#### Guideline = ODWSOG

\* = Guideline Exceedence

All analysis completed in Ottawa, Ontario (unless otherwise indicated by \*\* which indicates analysis was completed in Mississauga, Ontario).

Results relate only to the parameters tested on the samples submitted.

Methods references and/or additional QA/QC information available on request.

# **Certificate of Analysis**



Client: Paterson Group

154 Colonnade Rd South

Nepean, ON

K2E 7T7

Attention: Mr. Jamie Blakely

PO#: 15963

Invoice to: Paterson Group

 Report Number:
 1513209

 Date Submitted:
 2015-07-13

 Date Reported:
 2015-07-21

 Project:
 PH2723

 COC #:
 52220

## **QC Summary**

An	alyte	Blank	QC % Rec	QC Limits							
Method SUBCONTRA	ACT P-INORG										
Phenols		<0.001 mg/L	100	69-132							
Run No 290723	Analysis/Extraction Date 20	15-07-20 <b>Analyst</b> S	СМ								
Method SUBCONTRACT P-INORG											
Tannin & Lignin		<0.1 mg/L	100								
Run No 290724	Analysis/Extraction Date 20	15-07-17 <b>Analyst</b> S	СМ								
Method SUBCONTRACT P-INORG											
Total Kjeldahl Nitro	ogen	<0.1 mg/L	105	81-126							
Run No 290758	Analysis/Extraction Date 20	15-07-15 <b>Analyst</b> A	ET								
Method SUBCONTRA	ACT P-INORG										
S2-		<0.02 mg/L	104								
Run No 290781	Analysis/Extraction Date 20	15-07-20 <b>Analyst</b> N	P								
Method SM 4110											
Chloride		<1 mg/L	103	90-110							
SO4		<1 mg/L	106	90-110							

Guideline = ODWSOG

\* = Guideline Exceedence

All analysis completed in Ottawa, Ontario (unless otherwise indicated by \*\* which indicates analysis was completed in Mississauga, Ontario).

Results relate only to the parameters tested on the samples submitted.

Methods references and/or additional QA/QC information available on request.

## **Certificate of Analysis**



Client: Paterson Group

154 Colonnade Rd South

Nepean, ON K2E 7T7

Attention: Mr. Jamie Blakely

PO#: 15963

Invoice to: Paterson Group Page 1 of 2

Report Number: 1513208
Date Submitted: 2015-07-13
Date Reported: 2015-07-14
Project: PH2723
COC #: 52220

#### Dear Jamie Blakely:

Please find attached the anal	vtical results for your sa	mples. If you have a	ny questions regard	ding this report,	please do not hesitate to call (	(613-727-5692)

Report Comments:

APPROVAL:

Krista Quantrill
Laboratory Supervisor, Microbiology

All analysis is completed in Ottawa, Ontario (unless otherwise indicated).

Exova Ottawa is accredited by CALA, Canadian Association for Laboratory Accreditation to ISO/IEC 17025 for tests which appear on our CALA scope of accreditation. It can be found at http://www.cala.ca/scopes/2602.pdf.

Exova (Ottawa) is certified and accredited for specific parameters by OMAFRA, Ontario Ministry of Agriculture, Food and Rural Affairs (for farm soils). Licensed by Ontario MOE for specific tests in drinking water.

Exova (Mississauga) is accredited for specific parameters by SCC, Standards Council of Canada (to ISO 17025)

# **Certificate of Analysis**



Client: Paterson Group

154 Colonnade Rd South

Nepean, ON

K2E 7T7

Attention: Mr. Jamie Blakely

PO#: 15963

Invoice to: Paterson Group

 Report Number:
 1513208

 Date Submitted:
 2015-07-13

 Date Reported:
 2015-07-14

 Project:
 PH2723

 COC #:
 52220

Group	Analyte	MRL	Units	Lab I.D. Sample Matrix Sample Type Sampling Date Sample I.D.  Guideline	1187962 Water 2015-07-13 TW2 WS1	1187963 Water 2015-07-13 TW2 WS2
Microbiology	Escherichia Coli	0	ct/100mL	MAC-0	0	0
	Total Coliforms	0	ct/100mL	MAC-0	0	0

## **Certificate of Analysis**



Client: Paterson Group

154 Colonnade Rd South

Nepean, ON K2E 7T7

Attention: Mr. Jamie Blakely

PO#: 15964

Invoice to: Paterson Group Page 1 of 9

Report Number: 1513146
Date Submitted: 2015-07-10
Date Reported: 2015-07-20
Project: PH2723
COC #: 52219

# Dear Jamie Blakely:

Report Comments:

Please find attached the analytical results for your samples. If you have any questions regarding this report, please do not hesitate to call (613-727-5692).

APPROVAL:			APPROVAL:	
AFFROVAL.		-	AFFROVAL.	
	Shyla Monette			Tanya Baillargeon
	Team Leader, Inorganics			Team Lead, Organics

All analysis is completed in Ottawa, Ontario (unless otherwise indicated).

Exova Ottawa is accredited by CALA, Canadian Association for Laboratory Accreditation to ISO/IEC 17025 for tests which appear on our CALA scope of accreditation. It can be found at <a href="http://www.cala.ca/scopes/2602.pdf">http://www.cala.ca/scopes/2602.pdf</a>.

Exova (Ottawa) is certified and accredited for specific parameters by OMAFRA, Ontario Ministry of Agriculture, Food and Rural Affairs (for farm soils). Licensed by Ontario MOE for specific tests in drinking water.

Exova (Mississauga) is accredited for specific parameters by SCC, Standards Council of Canada (to ISO 17025)

# **Certificate of Analysis**



Client: Paterson Group

154 Colonnade Rd South

Nepean, ON

K2E 7T7

Attention: Mr. Jamie Blakely

PO#: 15964

Invoice to: Paterson Group

 Report Number:
 1513146

 Date Submitted:
 2015-07-10

 Date Reported:
 2015-07-20

 Project:
 PH2723

 COC #:
 52219

Group	Analyte	MRL	Units	Lab I.D. Sample Matrix Sample Type Sampling Date Sample I.D.  Guideline	1187819 Water 2015-07-10 TW3 WS1	1187820 Water 2015-07-10 TW3 WS2	1187821 Water 2015-07-10 TW3 WS2 - Paterson Package
Calculations	Hardness as CaCO3	1 1	mg/L	OG-100	414*	419*	
Calculations	Ion Balance	0.01	1119/12	00 100	1.04	1.02	
	TDS (COND - CALC)	1	mg/L	AO-500	565*	578*	
Cyanide	Cyanide (free)	0.005	mg/L	MAC-0.2			<0.005
General Chemistry	Alkalinity as CaCO3	5	mg/L	OG-500	358	369	
	Cl	1	mg/L	AO-250	62	68	
	Colour	2	TCU	AO-5	<2	<2	
	Conductivity	5	uS/cm		869	889	
	DOC	0.5	mg/L	AO-5	2.3	2.1	
	F	0.10	mg/L	MAC-1.5	0.43	0.43	
	N-NO2	0.10	mg/L	MAC-1.0	<0.10	<0.10	
	N-NO3	0.10	mg/L	MAC-10.0	0.93	1.16	
	рН	1.00		6.5-8.5	7.70	7.76	
	SO4	1	mg/L	AO-500	36	35	
	Tannin & Lignin	0.1	mg/L		<0.1	<0.1	
	Turbidity	0.1	NTU	AO-5.0	0.2	0.2	
Mercury	Hg	0.0001	mg/L	MAC-0.001			<0.0001
Metals	Ag	0.0001	mg/L				<0.0001
	As	0.001	mg/L	IMAC-0.025			<0.001
	В	0.01	mg/L	IMAC-5.0			0.14
	Ва	0.01	mg/L	MAC-1.0			0.21
	Be	0.0005	mg/L				<0.0005
	Са	1	mg/L		100	102	
	Cd	0.0001	mg/L	MAC-0.005			<0.0001
	Co	0.0002	mg/L				<0.0002
	Cr	0.001	mg/L	MAC-0.05			<0.001

#### Guideline = ODWSOG

#### \* = Guideline Exceedence

All analysis completed in Ottawa, Ontario (unless otherwise indicated by \*\* which indicates analysis was completed in Mississauga, Ontario).

Results relate only to the parameters tested on the samples submitted.

Methods references and/or additional QA/QC information available on request.

## **Certificate of Analysis**



Client: Paterson Group

154 Colonnade Rd South

Nepean, ON

K2E 7T7

Attention: Mr. Jamie Blakely

PO#: 15964

Invoice to: Paterson Group

 Report Number:
 1513146

 Date Submitted:
 2015-07-10

 Date Reported:
 2015-07-20

 Project:
 PH2723

 COC #:
 52219

Group	Analyte	MRL	Units	Lab I.D. Sample Matrix Sample Type Sampling Date Sample I.D.  Guideline	1187819 Water 2015-07-10 TW3 WS1	1187820 Water 2015-07-10 TW3 WS2	1187821 Water 2015-07-10 TW3 WS2 - Paterson Package
Metals	Cu	0.001	mg/L	AO-1.0			<0.001
	Fe	0.03	mg/L	AO-0.3	<0.03	<0.03	
	K	1	mg/L		7	7	
	Mg	1	mg/L		40	40	
	Mn	0.01	mg/L	AO-0.05	0.01	0.01	
	Mo	0.005	mg/L				<0.005
	Na	2	mg/L	AO-200	39	42	
	Ni	0.005	mg/L				<0.005
	Pb	0.001	mg/L	MAC-0.010			<0.001
	Sb	0.0005	mg/L	IMAC-0.006			<0.0005
	Se	0.001	mg/L	MAC-0.01			<0.001
	Sr	0.001	mg/L				2.40
	TI	0.0001	mg/L				<0.0001
	U	0.001	mg/L	MAC-0.02			0.002
	V	0.001	mg/L				<0.001
	Zn	0.01	mg/L	AO-5.0			<0.01
Nutrients	N-NH3	0.05	mg/L		<0.05	<0.05	
	Total Kjeldahl Nitrogen	0.07	mg/L		0.14	0.33	
Phenols-4AAP	Phenols	0.002	mg/L		<0.002	<0.002	
Sulphide	S2-	0.002	mg/L	AO-0.05	<0.002	<0.002	
VOCs	1,4-dichlorobenzene	0.4	ug/L	MAC-5			<0.4
	Benzene	0.5	ug/L	MAC-5			<0.5
	Dichloromethane	4.0	ug/L	MAC-50			<4.0
	Toluene	0.5	ug/L	AO-24			1.3
	Vinyl Chloride	0.2	ug/L	MAC-2			<0.2
VOCs Surrogates (%	1,2-dichloroethane-d4	0	%				103

#### Guideline = ODWSOG

#### \* = Guideline Exceedence

All analysis completed in Ottawa, Ontario (unless otherwise indicated by \*\* which indicates analysis was completed in Mississauga, Ontario).

Results relate only to the parameters tested on the samples submitted.

Methods references and/or additional QA/QC information available on request.

# **Certificate of Analysis**



Client: Paterson Group

154 Colonnade Rd South

Nepean, ON

K2E 7T7

Attention: Mr. Jamie Blakely

PO#: 15964

Invoice to: Paterson Group

 Report Number:
 1513146

 Date Submitted:
 2015-07-10

 Date Reported:
 2015-07-20

 Project:
 PH2723

 COC #:
 52219

Group	Analyte	MRL	Units	Lab I.D. Sample Matrix Sample Type Sampling Date Sample I.D.  Guideline	1187819 Water 2015-07-10 TW3 WS1	1187820 Water 2015-07-10 TW3 WS2	1187821 Water 2015-07-10 TW3 WS2 - Paterson Package
VOCs Surrogates	4-bromofluorobenzene	0	%				106
(%REC)	Toluene-d8	0	%				100

# **Certificate of Analysis**



Client: Paterson Group

154 Colonnade Rd South

Nepean, ON

K2E 7T7

Attention: Mr. Jamie Blakely

PO#: 15964

Invoice to: Paterson Group

 Report Number:
 1513146

 Date Submitted:
 2015-07-10

 Date Reported:
 2015-07-20

 Project:
 PH2723

 COC #:
 52219

### **QC Summary**

Analyte	Blank	QC % Rec	QC Limits
Run No 290245 Analysis/Extraction Date 20	015-07-11 <b>Analyst</b> C	_F	
Method C SM2130B			
Turbidity	<0.1 NTU	99	73-127
Run No 290251 Analysis/Extraction Date 20	015-07-11 <b>Analyst</b> S	KH	
Method M SM3120B-3500C			
Calcium	<1 mg/L	102	90-110
Potassium	<1 mg/L	100	87-113
Magnesium	<1 mg/L	98	76-124
Sodium	<2 mg/L	109	82-118
Run No 290315 Analysis/Extraction Date 20	015-07-13 <b>Analyst</b> S	СМ	
Method M SM3112B-3500B			
Mercury	<0.0001 mg/L	100	76-123
Run No 290318 Analysis/Extraction Date 20	)15-07-13 <b>Analysi</b> K		
Method EPA 200.8			
Iron	<0.03 mg/L	94	92-107
Manganese	<0.01 mg/L	96	94-106
Run No 290480 Analysis/Extraction Date 20	)15-07-15 <b>Analysi</b> K	A	
Method EPA 200.8			

#### Guideline = ODWSOG

\* = Guideline Exceedence

All analysis completed in Ottawa, Ontario (unless otherwise indicated by \*\* which indicates analysis was completed in Mississauga, Ontario).

Results relate only to the parameters tested on the samples submitted.

Methods references and/or additional QA/QC information available on request.

## **Certificate of Analysis**



Client: Paterson Group

154 Colonnade Rd South

Nepean, ON

K2E 7T7

Attention: Mr. Jamie Blakely

PO#: 15964

Invoice to: Paterson Group

Report Number: 1513146

Date Submitted: 2015-07-10

Date Reported: 2015-07-20

Project: PH2723

COC #: 52219

### **QC Summary**

Analyte	Blank	QC % Rec	QC Limits
Silver	<0.0001 mg/L	95	94-106
Arsenic	<0.001 mg/L	96	93-106
Barium	<0.01 mg/L	100	91-109
Beryllium	<0.0005 mg/L	99	93-107
Cadmium	<0.0001 mg/L	101	93-107
Cobalt	<0.0002 mg/L	97	94-106
Chromium Total	<0.001 mg/L	97	94-106
Copper	<0.001 mg/L	96	93-106
Molybdenum	<0.005 mg/L	98	94-106
Nickel	<0.005 mg/L	97	94-106
Lead	<0.001 mg/L	101	70-130
Antimony	<0.0005 mg/L	96	80-120
Selenium	<0.001 mg/L	101	91-108
Strontium	<0.001 mg/L	101	89-110
Thallium	<0.0001 mg/L	98	95-105
Uranium	<0.001 mg/L	98	94-106
Vanadium	<0.001 mg/L	96	93-107
Run No 290503 Analysis/Extraction Date 20	015-07-15 <b>Analyst</b> S	СМ	

Guideline = ODWSOG

\* = Guideline Exceedence

All analysis completed in Ottawa, Ontario (unless otherwise indicated by \*\* which indicates analysis was completed in Mississauga, Ontario).

Results relate only to the parameters tested on the samples submitted.

Methods references and/or additional QA/QC information available on request.

## **Certificate of Analysis**



Client: Paterson Group

154 Colonnade Rd South

Nepean, ON

K2E 7T7

Attention: Mr. Jamie Blakely

PO#: 15964

Invoice to: Paterson Group

 Report Number:
 1513146

 Date Submitted:
 2015-07-10

 Date Reported:
 2015-07-20

 Project:
 PH2723

 COC #:
 52219

### **QC Summary**

Analyte	Blank	QC % Rec	QC Limits
Method C SM4500-CNC			
Cyanide (CN-)	<0.005 mg/L	103	75-125
Run No 290517 Analysis/Extraction Date 20	015-07-15 <b>Analyst</b> A	ET	
Method C SM4500-H+B			
Alkalinity (CaCO3)	<5 mg/L	102	90-110
Conductivity	<5 uS/cm	101	90-110
F	<0.10 mg/L	101	90-110
рН	6.11	100	90-110
Run No 290540 Analysis/Extraction Date 20	015-07-16 <b>Analyst</b> A	ET	
Method C SM2120C			
Colour	<2 TCU	95	90-110
Run No 290563 Analysis/Extraction Date 20	015-07-13 <b>Analyst</b> T	JB	
Method V 8260B			
Dichlorobenzene, 1,4-	<0.4 ug/L	113	60-130
Benzene	<0.5 ug/L	102	60-130
Methylene Chloride	<4.0 ug/L	89	60-130
Toluene	<0.5 ug/L	110	60-130
Vinyl Chloride	<0.2 ug/L	83	60-130
Run No 290567 Analysis/Extraction Date 20	015-07-16 <b>Analyst</b> N	Р	

#### Guideline = ODWSOG

\* = Guideline Exceedence

All analysis completed in Ottawa, Ontario (unless otherwise indicated by \*\* which indicates analysis was completed in Mississauga, Ontario).

Results relate only to the parameters tested on the samples submitted.

Methods references and/or additional QA/QC information available on request.

# **Certificate of Analysis**



Client: Paterson Group

154 Colonnade Rd South

Nepean, ON

K2E 7T7

Attention: Mr. Jamie Blakely

PO#: 15964

Invoice to: Paterson Group

Report Number: 1513146

Date Submitted: 2015-07-10

Date Reported: 2015-07-20

Project: PH2723

COC #: 52219

### **QC Summary**

Analyte	Blank	QC % Rec	QC Limits
Method SM 4110			
Chloride	<1 mg/L	100	90-110
SO4	<1 mg/L	103	90-110
Run No 290572 Analysis/Extraction Date 20	15-07-16 <b>Analyst</b> K	A	
Method EPA 200.8			
Boron (total)	<0.01 mg/L	101	88-112
Zinc	<0.01 mg/L	98	94-106
Run No 290579 Analysis/Extraction Date 20	15-07-15 <b>Analyst</b> A	ET	
Method Exova Edmonton-SM4500-NH3-G			
N-NH3	<0.05 mg/L	102	
Run No 290582 Analysis/Extraction Date 20	15-07-15 <b>Analyst</b> A	ET	
Method Exova Edmonton-ISO/TR 11905-2			
Total Kjeldahl Nitrogen	<0.07 mg/L	102	
Run No 290583 Analysis/Extraction Date 20	15-07-15 <b>Analyst</b> A	ET	
Method Exova Edmonton-SM5310B			
DOC	<0.5 mg/L	100	
Run No 290588 Analysis/Extraction Date 20	15-07-15 <b>Analyst</b> A	ET	
Method Exova Edmonton-SM4500-S2 E			
S2-	<0.002 mg/L	99	

#### Guideline = ODWSOG

\* = Guideline Exceedence

All analysis completed in Ottawa, Ontario (unless otherwise indicated by \*\* which indicates analysis was completed in Mississauga, Ontario).

Results relate only to the parameters tested on the samples submitted.

Methods references and/or additional QA/QC information available on request.

# **Certificate of Analysis**



Client: Paterson Group

154 Colonnade Rd South

Nepean, ON

K2E 7T7

Attention: Mr. Jamie Blakely

PO#: 15964

Invoice to: Paterson Group

Report Number: 1513146
Date Submitted: 2015-07-10
Date Reported: 2015-07-20
Project: PH2723
COC #: 52219

### **QC Summary**

Analyte	Blank	QC % Rec	QC Limits					
Run No 290589 Analysis/Extraction Date 20	015-07-15 <b>Analyst</b> A	ET						
Method Exova Surrey-SM5550B								
Tannin & Lignin <0.1 mg/L 106								
Run No 290591 Analysis/Extraction Date 20	015-07-15 <b>Analyst</b> A	ET						
Method Exova Edmonton-SM5530D								
Phenols	<0.002 mg/L	100						
Run No 290653 Analysis/Extraction Date 20	015-07-17 <b>Analyst</b> N	Р						
Method C SM4500-NO3-F								
N-NO2	<0.10 mg/L	93	80-120					
N-NO3	<0.10 mg/L	97	80-120					

## **Certificate of Analysis**



Client: Paterson Group

154 Colonnade Rd South

Nepean, ON K2E 7T7

Attention: Mr. Jamie Blakely

PO#: 15964

Invoice to: Paterson Group Page 1 of 2

Report Number: 1513145
Date Submitted: 2015-07-10
Date Reported: 2015-07-13
Project: PH2723
COC #: 52219

#### Dear Jamie Blakely:

Р	Please find	d attac	hed th	e anal	ytica	l results	for v	our sam	ples. If	you	have an	v q	uestions re	garding	a this r	eport,	please	do no	ot hesit	ate to	o call	(61:	3-72	7-56	92

Report Comments:

APPROVAL:

Krista Quantrill
Laboratory Supervisor, Microbiology

All analysis is completed in Ottawa, Ontario (unless otherwise indicated).

Exova Ottawa is accredited by CALA, Canadian Association for Laboratory Accreditation to ISO/IEC 17025 for tests which appear on our CALA scope of accreditation. It can be found at http://www.cala.ca/scopes/2602.pdf.

Exova (Ottawa) is certified and accredited for specific parameters by OMAFRA, Ontario Ministry of Agriculture, Food and Rural Affairs (for farm soils). Licensed by Ontario MOE for specific tests in drinking water.

Exova (Mississauga) is accredited for specific parameters by SCC, Standards Council of Canada (to ISO 17025)

# **Certificate of Analysis**



Client: Paterson Group

154 Colonnade Rd South

Nepean, ON

K2E 7T7

Attention: Mr. Jamie Blakely

PO#: 15964

Invoice to: Paterson Group

 Report Number:
 1513145

 Date Submitted:
 2015-07-10

 Date Reported:
 2015-07-13

 Project:
 PH2723

 COC #:
 52219

Group	Analyte	MRL	Units	Lab I.D. Sample Matrix Sample Type Sampling Date Sample I.D.  Guideline	1187817 Water - 2015-07-10 TW3 WS1	1187818 Water - 2015-07-10 TW3 WS2
Microbiology	Escherichia Coli	0	ct/100mL	MAC-0	0	0
	Total Coliforms	0	ct/100mL	MAC-0	0	1*

## **Certificate of Analysis**



Client: Paterson Group

154 Colonnade Rd South

Nepean, ON K2E 7T7

Attention: Mr. Jamie Blakely

PO#: 18622

Invoice to: Paterson Group Page 1 of 6

Report Number: 1517097

Date Submitted: 2015-08-28

Date Reported: 2015-09-08

Project: PH2723

COC #: 58211

#### Dear Jamie Blakely:

Report Comments	
APPROVAL:	
	Shyla Monette
	Team Leader, Inorganics

All analysis is completed in Ottawa, Ontario (unless otherwise indicated).

Exova Ottawa is accredited by CALA, Canadian Association for Laboratory Accreditation to ISO/IEC 17025 for tests which appear on our CALA scope of accreditation. It can be found at <a href="http://www.cala.ca/scopes/2602.pdf">http://www.cala.ca/scopes/2602.pdf</a>.

Exova (Ottawa) is certified and accredited for specific parameters by OMAFRA, Ontario Ministry of Agriculture, Food and Rural Affairs (for farm soils). Licensed by Ontario MOE for specific tests in drinking water.

Exova (Mississauga) is accredited for specific parameters by SCC, Standards Council of Canada (to ISO 17025)

# **Certificate of Analysis**



Client: Paterson Group

154 Colonnade Rd South

Nepean, ON

K2E 7T7

Attention: Mr. Jamie Blakely

PO#: 18622

Invoice to: Paterson Group

 Report Number:
 1517097

 Date Submitted:
 2015-08-28

 Date Reported:
 2015-09-08

 Project:
 PH2723

 COC #:
 58211

Group	Analyte	MRL	Units	Lab I.D. Sample Matrix Sample Type Sampling Date Sample I.D.  Guideline	1198478 Water 2015-08-28 RW WS1 119 Old Mill Lane	1198479 Water 2015-08-28 RW WS2 110 Apple Street
Calculations	Hardness as CaCO3	1 1	mg/L	OG-100	370*	430*
	Ion Balance	0.01	9, =	33.100	1.04	0.98
	TDS (COND - CALC)	1	mg/L	AO-500	506*	611*
General Chemistry	Alkalinity as CaCO3	5	mg/L	OG-500	319	352
	CI	1	mg/L	AO-250	50	84
	Colour	2	TCU	AO-5	18*	16*
	Conductivity	5	uS/cm		779	940
	F	0.10	mg/L	MAC-1.5	0.32	0.43
	N-NO2	0.10	mg/L	MAC-1.0	<0.10	<0.10
	N-NO3	0.10	mg/L	MAC-10.0	<0.10	1.23
	рН	1.00		6.5-8.5	8.16	8.27
	SO4	1	mg/L	AO-500	38	39
	Turbidity	0.1	NTU	AO-5.0	0.6	0.1
Metals	Ca	1	mg/L		92	98
	Fe	0.03	mg/L	AO-0.3	<0.03	<0.03
	K	1	mg/L		4	9
	Mg	1	mg/L		34	45
	Mn	0.01	mg/L	AO-0.05	<0.01	<0.01
	Na	2	mg/L	AO-200	33	30
Nutrients	Total Kjeldahl Nitrogen	0.1	mg/L		<0.1	<0.1
Phenols	Phenols	0.001	mg/L		<0.001	<0.001
Subcontract	DOC	0.5	mg/L	AO-5	63.9*	65.1*
	N-NH3	0.01	mg/L		0.02	0.02
	S2-	0.02	mg/L	AO-0.05	<0.02	<0.02
	Tannin & Lignin	0.1	mg/L		0.2	<0.1

#### Guideline = ODWSOG

#### \* = Guideline Exceedence

All analysis completed in Ottawa, Ontario (unless otherwise indicated by \*\* which indicates analysis was completed in Mississauga, Ontario).

Results relate only to the parameters tested on the samples submitted.

Methods references and/or additional QA/QC information available on request.

## **Certificate of Analysis**



Client: Paterson Group

154 Colonnade Rd South

Nepean, ON

K2E 7T7

Attention: Mr. Jamie Blakely

PO#: 18622

Invoice to: Paterson Group

Report Number: 1517097

Date Submitted: 2015-08-28

Date Reported: 2015-09-08

Project: PH2723

COC #: 58211

### **QC Summary**

Ar	nalyte	Blank	QC % Rec	QC Limits
Run No 293561	Analysis/Extraction Date 20	15-08-31 <b>Analyst</b> A	ET .	
Method C SM2130B				
Turbidity		<0.1 NTU	93	73-127
Run No 293760	Analysis/Extraction Date 20	15-09-01 <b>Analyst</b> K	<u>.</u> A	
Method EPA 200.8				
Iron		<0.03 mg/L	97	92-107
Manganese		<0.01 mg/L	98	94-106
Run No 293762	Analysis/Extraction Date 20	15-09-01 <b>Analyst</b> K	_ <b>A</b>	
Method M SM3120B-	3500C			
Calcium		<1 mg/L	105	90-110
Potassium		<1 mg/L	100	87-113
Magnesium		<1 mg/L	100	76-124
Sodium		<2 mg/L	85	82-118
Run No 293798	Analysis/Extraction Date 20	15-09-01 <b>Analyst</b> A	ET	
Method C SM4500-H-	+B			
Conductivity		<5 uS/cm	101	90-110
Run No 293840	Analysis/Extraction Date 20	15-09-02 <b>Analyst</b> A	ET	
Method C SM2120C				_

#### Guideline = ODWSOG

\* = Guideline Exceedence

All analysis completed in Ottawa, Ontario (unless otherwise indicated by \*\* which indicates analysis was completed in Mississauga, Ontario).

Results relate only to the parameters tested on the samples submitted.

Methods references and/or additional QA/QC information available on request.

# **Certificate of Analysis**



Client: Paterson Group

154 Colonnade Rd South

Nepean, ON

K2E 7T7

Attention: Mr. Jamie Blakely

PO#: 18622

Invoice to: Paterson Group

Report Number: 1517097

Date Submitted: 2015-08-28

Date Reported: 2015-09-08

Project: PH2723

COC #: 58211

## **QC Summary**

Analyte	Blank	QC % Rec	QC Limits			
Colour	<2 TCU	95	90-110			
Run No 293894 Analysis/Extraction Date 2015-09-02 Analysi NP						
Method C SM4500-NO3-F						
N-NO2	<0.10 mg/L	110	80-120			
N-NO3	<0.10 mg/L	83	80-120			
Run No 293919 Analysis/Extraction Date 2015-09-02 Analysi AET						
Method C SM4500-H+B						
Alkalinity (CaCO3)	<5 mg/L	100	90-110			
F	<0.10 mg/L	98	90-110			
рН	5.89	100	90-110			
Run No 294103 Analysis/Extraction Date 2015-09-01 Analyst SCM						
Method SUBCONTRACT P-INORG						
N-NH3	<0.01 mg/L	102				
Run No 294105 Analysis/Extraction Date 20	015-09-02 <b>Analyst</b> S	СМ				
Method SUBCONTRACT P-INORG						
DOC	<0.5 mg/L	107				
Run No 294108 Analysis/Extraction Date 2015-09-02 Analyst SCM						
Method SUBCONTRACT P-INORG						
Total Kjeldahl Nitrogen	<0.1 mg/L	102	81-126			

Guideline = ODWSOG

\* = Guideline Exceedence

All analysis completed in Ottawa, Ontario (unless otherwise indicated by \*\* which indicates analysis was completed in Mississauga, Ontario).

Results relate only to the parameters tested on the samples submitted.

Methods references and/or additional QA/QC information available on request.

## **Certificate of Analysis**



Client: Paterson Group

154 Colonnade Rd South

Nepean, ON

K2E 7T7 Mr. Jamie Blakely

PO#: 18622

Attention:

Invoice to: Paterson Group

Report Number: 1517097

Date Submitted: 2015-08-28

Date Reported: 2015-09-08

Project: PH2723

COC #: 58211

## **QC Summary**

Analyte	Blank	QC % Rec	QC Limits		
Run No 294110 Analysis/Extraction Date 20	015-09-01 <b>Analyst</b>	SCM			
Method SUBCONTRACT P-INORG					
Phenols	<0.001 mg/L	89	69-132		
Run No 294111 Analysis/Extraction Date 20	015-09-02 <b>Analyst</b> SCM				
Method SUBCONTRACT P-INORG					
Tannin & Lignin	<0.1 mg/L	94			
Run No 294112 Analysis/Extraction Date 20	015-09-01 <b>Analyst</b>	SCM			
Method SUBCONTRACT P-INORG					
S2-	<0.02 mg/L	105			
Run No 294146 Analysis/Extraction Date 20	015-09-03 <b>Analyst</b> I	NP			
Method SM 4110					
Chloride	<1 mg/L	101	90-110		
SO4	<1 mg/L	106	90-110		
Run No 294166 Analysis/Extraction Date 20	)15-09-08 <b>Analyst</b>	SCM			
Method C SM2340B					
Hardness as CaCO3					
Run No 294167 Analysis/Extraction Date 2015-09-08 Analyst SCM					
Method C Ion Balance					
Ion Balance					

#### Guideline = ODWSOG

\* = Guideline Exceedence

All analysis completed in Ottawa, Ontario (unless otherwise indicated by \*\* which indicates analysis was completed in Mississauga, Ontario).

Results relate only to the parameters tested on the samples submitted.

Methods references and/or additional QA/QC information available on request.

# **Certificate of Analysis**



Client: Paterson Group

154 Colonnade Rd South

Nepean, ON

K2E 7T7

Attention: Mr. Jamie Blakely

PO#: 18622

Invoice to: Paterson Group

Report Number: 1517097

Date Submitted: 2015-08-28

Date Reported: 2015-09-08

Project: PH2723

COC #: 58211

## **QC Summary**

Analyte		Blank	QC % Rec	QC Limits
Method C SM2540				
TDS (COND - CALC)				
Run No 294168 Analysis/Extraction	<b>Date</b> 2015-09-08	Analyst S	СМ	
Method C SM2340B				
Hardness as CaCO3				
Run No 294169 Analysis/Extraction Date 2015-09-08 Analyst SCM				
Method C Ion Balance				
Ion Balance				
Method C SM2540	·			
TDS (COND - CALC)				

## **Certificate of Analysis**



Client: Paterson Group

154 Colonnade Rd South

Nepean, ON K2E 7T7

Attention: Mr. Jamie Blakely

PO#:

Invoice to: Paterson Group Page 1 of 2

Report Number: 1517089

Date Submitted: 2015-08-28

Date Reported: 2015-08-31

Project: PH2723

COC #: 58211

#### **Dear Jamie Blakely:**

Please find attached the anal	vtical results for your sa	mples. If you have a	ny questions regard	ding this report,	please do not hesitate to call (	(613-727-5692)

Report Comments:

APPROVAL:

Krista Quantrill
Laboratory Supervisor, Microbiology

All analysis is completed in Ottawa, Ontario (unless otherwise indicated).

Exova Ottawa is accredited by CALA, Canadian Association for Laboratory Accreditation to ISO/IEC 17025 for tests which appear on our CALA scope of accreditation. It can be found at http://www.cala.ca/scopes/2602.pdf.

Exova (Ottawa) is certified and accredited for specific parameters by OMAFRA, Ontario Ministry of Agriculture, Food and Rural Affairs (for farm soils). Licensed by Ontario MOE for specific tests in drinking water.

Exova (Mississauga) is accredited for specific parameters by SCC, Standards Council of Canada (to ISO 17025)

# **Certificate of Analysis**



Client: Paterson Group

154 Colonnade Rd South

Nepean, ON

K2E 7T7

Attention: Mr. Jamie Blakely

PO#:

Invoice to: Paterson Group

Report Number: 1517089

Date Submitted: 2015-08-28

Date Reported: 2015-08-31

Project: PH2723

COC #: 58211

				Lab I.D. Sample Matrix Sample Type Sampling Date Sample I.D.	1198465 Water 2015-08-28 RW WS1	1198466 Water 2015-08-28 RW WS2
Group	Analyte	MRL	Units	Guideline	119 Old Mill Lane	110 Apple Street
Microbiology	Escherichia Coli	0	ct/100mL	MAC-0	0	0
	Total Coliforms	0	ct/100mL	MAC-0	0	0

#### REPORT OF ANALYSIS



Client: Paterson Group

28 Concourse Gate, Unit 1

Nepean, ON

INVOICE: Paterson Group Inc.

K2E 7T7

Attention: Ms. Stephanie Marriott

Report Number:

Date:

2930580 2009-12-17

Date Submitted:

2009-12-15

Project:

PE1114

P.O. Number:

Chain of Custody Number: 108559						Matrix:		Water	İ
		LAB ID:	767030					GUIDELINE	
	Samp	ole Date:	2009-12-15			·			
	Sa	mple ID:	104 Old Mill					ODWSOG	:
		-	Lane WS1					ODWIGOG	
									!
PARAMETER	UNITS	MRL					TYPE	LIMIT	UNITS
Total Coliforms	CFU/100mL		0				MAC	0	CFU/100mL
Escherichia Coli	CFU/100mL		0				MAC	0	CFU/100mL
Heterotrophic Plate Count	CFU/1mL		0						i.
Faecal Coliforms	CFU/100mL		0		-				1
Faecal Streptococcus	CFU/100mL		0						
							!		Įį.
									<b>l</b> i
									1
									1
									H
								*	
				:					į.
						'			;
									į
									į
									l

MRL = Method Reporting Limit INC = Incomplete AO = Aesthetic Objective OG = Operational Guideline MAC = Maximum Allowable Concentration IMAC = Interim Maximum Allowable Concentration Comment:

APPROVAL:

Dragana Dzeletovic Microbiology Analyst

## **REPORT OF ANALYSIS**



Client: Paterson Group

28 Concourse Gate, Unit 1

Nepean, ON K2E 7T7

Attention: Ms. Stephanie Marriott

INVOICE: Paterson Group Inc.

Report Number:

2930624

Date: Date Submitted: 2009-12-23 2009-12-15

Project:

PE1114

P.O. Number: Matrix:

8478 Water

Chain of Custody Number: 108559						Matrix:		Water	
Online of Oddoody Hambers 100000		LAB ID:	767111	ı				GUIDELINE	<u> </u>
	Samı	ole Date:	2009-12-15						i
	-	mple ID:	104 Old Mill						i 
			Lane-WS1					ODWSOG	
PARAMETER	UNITS	MRL					TYPE	LIMIT	UNITS
Alkalinity as CaCO3	mg/L	5	279				OG	500	mg/L
Chloride	mg/L	1	19		[		AO	250	mg/L
Colour	TCU	2	4				AO	5	TCU
Conductivity	uS/cm	5	641						
Dissolved Organic Carbon	mg/L	0.5	2.2				AO	5	mg/L
Fluoride	mg/L	0.1	0.26				MAC	1.5	mg/L
Hydrogen Sulphide	mg/L	0.01	<0.01				AO	0.05	mg/L
N-NH3 (Ammonia)	mg/L	0.02	<0.02		į.				
N-NO2 (Nitrite)	mg/L	0.1	<0.10				MAC	1.0	mg/L
N-NO3 (Nitrate)	mg/L	0.1	0.60				MAC	10.0	mg/L
pH			7.86					6.5-8.5	
Phenois	mg/L	0.001	<0.001						
Sulphate	mg/L	1	39				AO	500	mg/L
Tannin & Lignin	mg/L	0.1	<0.1						
Total Dissolved Solids (COND - CALC)	mg/L	5	417	•			AO	500	mg/L
Total Kjeldahl Nitrogen	mg/L	0.1	<0.10						
Turbidity	NTU	0.1	0.2				MAC	1.0	NTU
Hardness as CaCO3	mg/L	1	322				OG	100	mg/L
Ion Balance		0.01	1.04						
Calcium	mg/L	1	86		1				
Magnesium	mg/L	1	26						
Potassium	mg/L	1	3						
Sodium	mg/L	2	17				AO	200	mg/L
iron	mg/L	0.03	<0.03				AO	0.3	mg/L
Manganese	mg/L	0.01	<0.01				AO	0.05	mg/L
-									

MRL = Method Reporting Limit INC = Incomplete AO = Aesthetic Objective OG = Operational Guideline MAC = Maximum Allowable Concentration IMAC = Interim Maximum Allowable Concentration Comment:

APPROVAL:

Ewan McRobbie Inorganic Lab Supervisor

# **REPORT OF ANALYSIS**



Client: Paterson Group

28 Concourse Gate, Unit 1

Nepean, ON

K2E 7T7

Attention: Ms. Stephanie Marriott

INVOICE: Paterson Group Inc.

Report Number:

1001900

Date: Date Submitted: 2010-02-03 2010-02-01

Project:

PE1114

P.O. Number:

8489

Chain of Custody Number: 108560					Matrix:		Water	
	LAB ID:	774157					GUIDELINE	.
	Sample Date:	2010-01-30						
	Sample ID:	116 Old Mill					ODWSOG	
	•	Lane WS 1					ODWSOG	
			l					İ
PARAMETER	UNITS MRL					TYPE	LIMIT	UNITS
Total Coliforms	CFU/100mL	0		.,		MAC	0	CFU/100ml
Escherichia Coli	CFU/100mL	0				MAC	0	CFU/100ml
Heterotrophic Plate Count	GFU/1mL	0						
Faecal Coliforms	CFU/100mL	0						
Faecal Streptococcus	CFU/100mL	0	ì					
			ŀ					
							•	
	İ							
	1 1							
	1					ļ		
	]							
						j		
	1		ļ			<u> </u>		
			<u> </u>					
			!				•	
							•	
	l	1	l			ŭ	<u> </u>	1

MRL = Method Reporting Limit INC = Incomplete AO = Aesthetic Objective OG = Operational Guideline MAC = Maximum Allowable Concentration IMAC = Interim Maximum Allowable Concentration Comment:

APPROVAL:	
	Krista Quantrill
	Drinking Water Coordinator

### **REPORT OF ANALYSIS**



Client: Paterson Group

28 Concourse Gate, Unit 1

Nepean, ON K2E 7T7

INVOICE: Paterson Group Inc.

Attention: Ms. Stephanie Marriott

Report Number:

Date: Date Submitted: 1001909 2010-02-09 2010-02-01

Project:

PE1114

P.O. Number:

INVOICE. Faterson Group Inc.						F.O. Number.			
Chain of Custody Number: 108560					<del> </del>	Matrix:		Water	
		LAB ID:	774170					GUIDELINE	
	Sam	ple Date:	2010-01-30					į	
	S	ample ID:	116 Old Mill					ODWSOG	
			Lane WS 1					ODWSOG	
PARAMETER	UNITS	MRL					TYPE	LIMIT	UNITS
Alkalinity as CaCO3	mg/L	5	339				OG	500	mg/L
Chloride	mg/L	1	32	,			AO	250	mg/L
Colour	TCU	2	<2				AO	5	TCU
Conductivity	uS/cm	5	749						
Dissolved Organic Carbon	mg/L	0.5	1.8				AO	5	mg/L
Fluoride	mg/L	0.1	0.31				MAC	1.5	mg/L
Hydrogen Sulphide	mg/L	0.01	<0.01				AO	0.05	mg/L
N-NH3 (Ammonia)	mg/L	0.02	<0.02						-
N-NO2 (Nitrite)	mg/L	0.1	<0.10				MAC	1.0	mg/L
N-NO3 (Nitrate)	mg/L	0.1	0.41				MAC	10.0	mg/L
рН			7.70					6.5-8.5	
Phenols	mg/L	0.001	<0.001						
Sulphate	mg/L	1	33				AO	500	mg/L
Tannin & Lignin	mg/L	0.1	<0.1						_
Total Dissolved Solids (COND - CALC)	mg/L	5	487				AQ	500	mg/L
Total Kieldahl Nitrogen	mg/L	0.1	<0.10						_
Turbidity	NTU	0.1	0.3				MAC	1.0	NTU
Hardness as CaCO3	mg/L	1	376				OG	100	mg/L
Ion Balance		0.01	1.01						•
Calcium	mg/L	1	98						
Magnesium	mg/L	1	32						
Potassium	mg/L	1	5						
Sodium	mg/L	2	20				AO	200	mg/L
Iron	mg/L	0.03	<0.03		-		AO	0.3	mg/L
Manganese	mg/L	0.01	<0.01				AO	0.05	mg/L
							Į		•
				[					
						1			
								[	
			L					•	

MRL = Method Reporting Limit INC = Incomplete AO = Aesthetic Objective OG = Operational Guideline MAC = Maximum Allowable Concentration IMAC = Interim Maximum Allowable Concentration Comment:

APPROVAL:

Ewan McRobbie Inorganic Lab Supervisor

### **REPORT OF ANALYSIS**



Client: Paterson Group

28 Concourse Gate, Unit 1

Nepean, ON K2E 7T7

Attention: Ms. Stephanie Marriott

INVOICE: Paterson Group Inc.

Report Number:

Date:

2931218 2009-12-30 2009-12-23

Date Submitted:

PE1114

P.O. Number:

Project:

Chain of Custody Number: 108988					P.O. Number:			
Chain of Custody Number: 108988		LADID	700040	 1	 Matrix:		Water	
	_	LAB ID:	768646	 ļ	 	<b> </b>	GUIDELINE	
		iple Date:	2009-12-23	 		1		
	S	ample ID:	124 Wilson St		•	1	ODWSQG	
			W				227724	
PARAMETER	UNITS	MRL				TYPE	LIMIT	UNITS
Alkalinity as CaCO3	mg/L	5	339		 	OG	500	mg/L
Chloride	mg/L	1	177			AO	250	mg/L
Colour	ΤĊƯ	2	3			AO	5	TCU
Conductivity	uS/cm	5	1280					
Fluoride	mg/L	0.1	0.32	İ		MAC	1.5	mg/L
N-NO2 (Nitrite)	mg/L	0.1	<0.10			MAC	1.0	mg/L
N-NO3 (Nitrate)	mg/L	0.1	5.30			MAC	10.0	mg/L
Hq			7.67			"""	6.5-8.5	9, =
Sulphate	mg/L	1	40			AO	500	mg/L
Tannin & Lignin	mg/L	0.1	<0.1				000	9.2
Total Dissolved Solids (COND - CALC)	mg/L	5	832			AO	500	mg/L
Turbidity	NTU	0.1	0.1			MAC	1.0	NTU
						:		
							]	
							, ,	

MRL = Method Reporting Limit INC = Incomplete AO = Aesthetic Objective OG = Operational Guideline MAC = Maximum Allowable Concentration IMAC = Interim Maximum Allowable Concentration Comment:

APPROVAL:

Ewan McRobbie Inorganic Lab Supervisor

## **Certificate of Analysis**



Client:

Paterson Group

154 Colonnade Rd South

Nepean, ON K2E 7T7

Attention:

Mr. Jamie Blakely

PO#:

Invoice to:

Paterson Group

Report Number:

er: 1517089

Date Submitted: Date Reported: 2015-08-28

Project: COC #: 2015-08-31 PH2723

58211

Group	Analyte	MRL	Units	Lab I.D. Sample Matrix Sample Type Sampling Date Sample I.D. Guideline	1198465 Water 2015-08-28 RW WS1 119 OLD MILLIANE	1198466 Water 2015-08-28 RW WS2
· · · · · · · · · · · · · · · · · · ·			1 1100		1	
Microbiology	Escherichia Coli	0	ct/100mL	MAC-0	0	"
	Total Coliforms	0	ct/100mL	MAC-0	0	Ö

## **Certificate of Analysis**



Client:

Paterson Group

154 Colonnade Rd South

Nepean, ON K2E 7T7

Attention:

Mr. Jamie Blakely

PO#:

18622

Invoice to:

Paterson Group

Report Number:

151**7**097 2015-08-28

Date Submitted: Date Reported: Project:

2015-09-08 PH2723

COC #:

58211

MRL = Method Reporting Limit, AO = Aesthetic Objective, OG = Operational Guideline, MAC =

Objective, TDR = Typical Desired Range

Maximum Acceptable Concentration, IMAC = Interim Maximum Acceptable Concentration, STD =

Standard, PWQO = Provincial Water Quality Guideline, IPWQO = Interim Provincial Water Quality

				Lab I.D. Sample Matrix Sample Type Sampling Date	1198478 Water 2015-08-28	1198479 Water 2015-08-28
				Sample I.D.	RW W\$1	RW WS2
Group	Analyte	MRL	Units	Guideline	119 OLD MILL LANE	110 APPLE ST.
Calculations	Hardness as CaCO3	1	mg/L	OG-100	370*	430*
	Ion Balance	0.01			1.04	0.98
	TDS (COND - CALC)	1	mg/L	AO-500	506*	611*
General Chemistry	Alkalinity as CaCO3	5	mg/L	OG-500	319	352
-	CI	1	mg/L	AO-250	50	84
<del></del>	Colour	2	TCU	AO-5	18*	16*
	Conductivity	5	uS/cm		779	940
	F	0.10	mg/L	MAC-1.5	0.32	0.43
<del></del>	N-NO2	0.10	mg/L	MAC-1.0	<0.10	<0.10
	N-NO3	0.10	mg/L	MAC-10.0	<0.10	1.23
	pН	1.00		6.5-8.5	8.16	8.27
	SO4	1	mg/L	AO-500	38	39
	Turbidity	0.1	NTU	AO-5.0	0.6	0.1
Metals	Ca	1	mg/L		92	98
	Fe	0.03	mg/L	AO-0.3	<0.03	<0.03
	K	1	mg/L		4	9
	Mg	1	mg/L		34	45
	Mn	0.01	mg/L	AO-0.05	<0.01	<0.01
	Na	2	mg/L	AO-200	33	30
Nutrients	Total Kjeldahl Nitrogen	0.1	mg/L		<0.1	<0.1
Phenois	Phenois	0.001	mg/L		<0.001	<0.001
Subcontract	DOC	0.5	mg/L	AO-5	63.9*	65.1*
	N-NH3	0.01	mg/L		0.02	0.02
	S2-	0.02	mg/L	AO-0.05	<0.02	<0.02
	Tannin & Lignin	0.1	mg/L		0.2	<0.1

Guideline = ODWSOG

\* = Guideline Exceedence

All analysis completed in Ottawa, Ontario (unless otherwise indicated by \*\* which indicates analysis was completed in Mississauga, Ontario).

Results relate only to the parameters tested on the samples submitted. Methods references and/or additional QA/QC information available on request.

## **Certificate of Analysis**



Laboratory Supervisor, Organics

Client: Paterson Group

154 Colonnade Rd South

Nepean, ON K2E 7T7

Attention: Mr. Russell Chown

PO#:

Invoice to: Paterson Group Page 1 of 14

Report Number: 1610507

Date Submitted: 2016-06-24

Date Reported: 2016-07-04

Project: PH2723

COC #: 56555

Dear Russell Chown:		
Please find attached the analytical results for your samples. If you have any questions regarding	this report, please do not h	nesitate to call (613-727-5692).
Report Comments:		
APPROVAL:	APPROVAL:	
Nadine Pinsonneault		Charlie (Long) Qu

All analysis is completed in Ottawa, Ontario (unless otherwise indicated).

Team Leader, Inorganics

Exova Ottawa is accredited by CALA, Canadian Association for Laboratory Accreditation to ISO/IEC 17025 for tests which appear on our CALA scope of accreditation. It can be found at <a href="http://www.cala.ca/scopes/2602.pdf">http://www.cala.ca/scopes/2602.pdf</a>.

Exova (Ottawa) is certified and accredited for specific parameters by OMAFRA, Ontario Ministry of Agriculture, Food and Rural Affairs (for farm soils). Licensed by Ontario MOE for specific tests in drinking water.

Exova (Mississauga) is accredited for specific parameters by SCC, Standards Council of Canada (to ISO 17025)

Please note: Field data, where presented on the report, has been provided by the client and is presented for informational purposes only. Guideline values listed on this report are provided for ease of use (informational purposes) only. Exova recommends consulting the official provincial or federal guideline as required.

# **Certificate of Analysis**



Client: Paterson Group

154 Colonnade Rd South

Nepean, ON

K2E 7T7

Attention: Mr. Russell Chown

PO#:

Invoice to: Paterson Group

Report Number: 1610507

Date Submitted: 2016-06-24

Date Reported: 2016-07-04

Project: PH2723

COC #: 56555

Group	Analyte	MRL	Units	Lab I.D. Sample Matrix Sample Type Sampling Date Sample I.D.  Guideline	1247167 Water 2016-06-23 TW1	1247168 Water 2016-06-23 TW3
Calculations	Hardness as CaCO3	1	mg/L	OG-100	394*	409*
	Ion Balance	0.01			0.98	1.01
	TDS (COND - CALC)	1	mg/L	AO-500	544*	621*
General Chemistry	Alkalinity as CaCO3	5	mg/L	OG-500	358	439
	Cl	1	mg/L	AO-250	60	57
	Colour	2	TCU	AO-5	<2	2
	Conductivity	5	uS/cm		837	955
	DOC	0.5	mg/L	AO-5	1.6	3.5
	F	0.10	mg/L	MAC-1.5	0.41	0.40
	N-NO2	0.10	mg/L	MAC-1.0	<0.10	<0.10
	N-NO3	0.10	mg/L	MAC-10.0	1.36	0.48
	рН	1.00	-	6.5-8.5	8.19	8.04
	SO4	1	mg/L	AO-500	40	34
	Turbidity	0.1	NTU	AO-5.0	0.1	0.3
Mercury	Hg	0.0001	mg/L	MAC-0.001	<0.0001	<0.0001
Metals	Ag	0.0001	mg/L		<0.0001	<0.0001
	Al	0.01	mg/L	OG-0.1	<0.01	<0.01
	As	0.001	mg/L	IMAC-0.025	<0.001	<0.001
	В	0.01	mg/L	IMAC-5.0	0.15	0.15
	Ва	0.01	mg/L	MAC-1.0	0.22	0.24
	Be	0.0005	mg/L		<0.0005	<0.0005
	Ca	1	mg/L		95	98
	Cd	0.0001	mg/L	MAC-0.005	<0.0001	<0.0001
	Cr	0.001	mg/L	MAC-0.05	<0.001	<0.001
	Cr(VI)	0.010	mg/L		<0.010	<0.010
	Cu	0.001	mg/L	AO-1.0	<0.001	<0.001

#### Guideline = ODWSOG

#### \* = Guideline Exceedence

All analysis completed in Ottawa, Ontario (unless otherwise indicated by \*\* which indicates analysis was completed in Mississauga, Ontario).

Results relate only to the parameters tested on the samples submitted.

Methods references and/or additional QA/QC information available on request.

# **Certificate of Analysis**



Client: Paterson Group

154 Colonnade Rd South

Nepean, ON

K2E 7T7

Attention: Mr. Russell Chown

PO#:

Invoice to: Paterson Group

 Report Number:
 1610507

 Date Submitted:
 2016-06-24

 Date Reported:
 2016-07-04

 Project:
 PH2723

 COC #:
 56555

				Lab I.D. Sample Matrix Sample Type Sampling Date Sample I.D.	1247167 Water 2016-06-23 TW1	1247168 Water 2016-06-23 TW3
Group	Analyte	MRL	Units	Guideline		
Metals	Fe	0.03	mg/L	AO-0.3	<0.03	<0.03
	K	1	mg/L		7	7
	Mg	1	mg/L		38	40
	Mn	0.01	mg/L	AO-0.05	<0.01	0.02
	Мо	0.005	mg/L		<0.005	<0.005
	Na	2	mg/L	AO-200	36	66
	Ni	0.005	mg/L		<0.005	<0.005
	Pb	0.001	mg/L	MAC-0.010	<0.001	<0.001
	Sb	0.0005	mg/L	IMAC-0.006	<0.0005	<0.0005
	Se	0.001	mg/L	MAC-0.01	<0.001	<0.001
	Sr	0.001	mg/L		2.33	2.36
	TI	0.0001	mg/L		<0.0001	<0.0001
	U	0.001	mg/L	MAC-0.02	0.003	0.003
	Zn	0.01	mg/L	AO-5.0	<0.01	<0.01
Nutrients	Total Kjeldahl Nitrogen	0.1	mg/L		0.2	0.3
Others	Alpha-androstrane	0	%		108	120
	F1 (C6-C10)	20	ug/L		<20	<20
	F2 (C10-C16)	20	ug/L		<20	<20
	F3 (C16-C34)	50	ug/L		<50	<50
	F4 (C34-C50)	50	ug/L		<50	<50
Phenols	Phenols	0.001	mg/L		<0.001	<0.001
Semi-Volatiles	1-methylnaphthalene	0.1	ug/L		<0.1	<0.1
	2-methylnaphthalene	0.1	ug/L		<0.1	<0.1
	Acenaphthene	0.1	ug/L		<0.1	<0.1
	Acenaphthylene	0.1	ug/L		<0.1	<0.1
	Anthracene	0.1	ug/L		<0.1	<0.1

#### Guideline = ODWSOG

#### \* = Guideline Exceedence

All analysis completed in Ottawa, Ontario (unless otherwise indicated by \*\* which indicates analysis was completed in Mississauga, Ontario).

Results relate only to the parameters tested on the samples submitted.

Methods references and/or additional QA/QC information available on request.

# **Certificate of Analysis**



Client: Paterson Group

154 Colonnade Rd South

Nepean, ON

K2E 7T7

Attention: Mr. Russell Chown

PO#:

Invoice to: Paterson Group

 Report Number:
 1610507

 Date Submitted:
 2016-06-24

 Date Reported:
 2016-07-04

 Project:
 PH2723

 COC #:
 56555

Group	Analyte	MRL	Units	Lab I.D. Sample Matrix Sample Type Sampling Date Sample I.D.  Guideline	1247167 Water 2016-06-23 TW1	1247168 Water 2016-06-23 TW3
Semi-Volatiles	Benzo(a)anthracene	0.1	ug/L	Guidollilo	<0.1	<0.1
Citii-volatiics	Benzo(a)pyrene	0.01	ug/L	MAC-0.01	<0.01	<0.01
	Benzo(b)fluoranthene	0.05	ug/L	1411 10 0.01	<0.05	<0.05
	Benzo(g,h,i)perylene	0.1	ug/L		<0.1	<0.1
	Benzo(k)fluoranthene	0.05	ug/L		<0.05	<0.05
	Chrysene	0.05	ug/L		<0.05	<0.05
	Dibenzo(a,h)anthracene	0.1	ug/L		<0.1	<0.1
	Fluoranthene	0.1	ug/L		<0.1	<0.1
	Fluorene	0.1	ug/L		<0.1	<0.1
	Indeno(1,2,3-c,d)pyrene	0.1	ug/L		<0.1	<0.1
	Naphthalene	0.1	ug/L		<0.1	<0.1
	Phenanthrene	0.1	ug/L		<0.1	<0.1
	Pyrene	0.1	ug/L		<0.1	<0.1
Subcontract	N-NH3	0.01	mg/L		0.01	0.10
	S2-	0.02	mg/L	AO-0.05	<0.02	<0.02
	Tannin & Lignin	0.1	mg/L		<0.1	0.2
VOCs	1,1,1,2-tetrachloroethane	0.5	ug/L		<0.5	<0.5
	1,1,1-trichloroethane	0.4	ug/L		<0.4	<0.4
	1,1,2,2-tetrachloroethane	0.5	ug/L		<0.5	<0.5
	1,1,2-trichloroethane	0.4	ug/L		<0.4	<0.4
	1,1-dichloroethane	0.4	ug/L		<0.4	<0.4
	1,1-dichloroethylene	0.5	ug/L	MAC-14	<0.5	<0.5
	1,2-dichlorobenzene	0.4	ug/L	MAC-200	<0.4	<0.4
	1,2-dichloroethane	0.2	ug/L	IMAC-5	<0.2	<0.2
	1,2-dichloropropane	0.5	ug/L		<0.5	<0.5
	1,3-dichlorobenzene	0.4	ug/L		<0.4	<0.4

#### Guideline = ODWSOG

#### \* = Guideline Exceedence

All analysis completed in Ottawa, Ontario (unless otherwise indicated by \*\* which indicates analysis was completed in Mississauga, Ontario).

Results relate only to the parameters tested on the samples submitted.

Methods references and/or additional QA/QC information available on request.

# **Certificate of Analysis**



Client: Paterson Group

154 Colonnade Rd South

Nepean, ON

K2E 7T7

Attention: Mr. Russell Chown

PO#:

Invoice to: Paterson Group

Report Number: 1610507

Date Submitted: 2016-06-24

Date Reported: 2016-07-04

Project: PH2723

COC #: 56555

				Lab I.D. Sample Matrix Sample Type Sampling Date Sample I.D.	1247167 Water 2016-06-23 TW1	1247168 Water 2016-06-23 TW3
Group	Analyte	MRL	Units	Guideline		
VOCs	1,3-Dichloropropylene (cis+trans)	0.2	ug/L		<0.2	<0.2
	1,4-dichlorobenzene	0.4	ug/L	MAC-5	<0.4	<0.4
	Acetone	30	ug/L		<30	<30
	Benzene	0.5	ug/L	MAC-5	<0.5	<0.5
	Bromodichloromethane	0.3	ug/L		<0.3	<0.3
	Bromoform	0.4	ug/L		<0.4	<0.4
	Bromomethane	0.5	ug/L		<0.5	<0.5
	c-1,2-Dichloroethylene	0.4	ug/L		<0.4	<0.4
	c-1,3-Dichloropropylene	0.2	ug/L		<0.2	<0.2
	Carbon Tetrachloride	0.2	ug/L	MAC-5	<0.2	<0.2
	Chloroform	0.5	ug/L		<0.5	<0.5
	Dibromochloromethane	0.3	ug/L		<0.3	<0.3
	Dichlorodifluoromethane	0.5	ug/L		<0.5	<0.5
	Dichloromethane	4.0	ug/L	MAC-50	<4.0	<4.0
-	Ethylbenzene	0.5	ug/L	AO-2.4	<0.5	<0.5
	Ethylene Dibromide	0.2	ug/L		<0.2	<0.2
	Hexane	5	ug/L		<5	<5
	m/p-xylene	0.4	ug/L		<0.4	<0.4
	Methyl Ethyl Ketone (MEK)	10	ug/L		<10	<10
	Methyl Isobutyl Ketone (MIBK)	10	ug/L		<10	<10
	Methyl Tert Butyl Ether (MTBE)	2	ug/L		<2	<2
	Monochlorobenzene	0.2	ug/L	MAC-80	<0.2	<0.2
	o-xylene	0.4	ug/L		<0.4	<0.4
	Styrene	0.5	ug/L		<0.5	<0.5
	t-1,2-Dichloroethylene	0.4	ug/L		<0.4	<0.4
	t-1,3-Dichloropropylene	0.2	ug/L		<0.2	<0.2

Guideline = ODWSOG

\* = Guideline Exceedence

All analysis completed in Ottawa, Ontario (unless otherwise indicated by \*\* which indicates analysis was completed in Mississauga, Ontario).

Results relate only to the parameters tested on the samples submitted.

Methods references and/or additional QA/QC information available on request.

## **Certificate of Analysis**



Client: Paterson Group

154 Colonnade Rd South

Nepean, ON

K2E 7T7

Attention: Mr. Russell Chown

PO#:

Invoice to: Paterson Group

 Report Number:
 1610507

 Date Submitted:
 2016-06-24

 Date Reported:
 2016-07-04

 Project:
 PH2723

 COC #:
 56555

Group	Analyte	MRL	Units	Lab I.D. Sample Matrix Sample Type Sampling Date Sample I.D.  Guideline	1247167 Water 2016-06-23 TW1	1247168 Water 2016-06-23 TW3
VOCs	Tetrachloroethylene	0.3	ug/L	MAC-30	<0.3	<0.3
	Toluene	0.5	ug/L	AO-24	<0.5	<0.5
	Trichloroethylene	0.3	ug/L	MAC-5	<0.3	<0.3
	Trichlorofluoromethane	0.5	ug/L		<0.5	<0.5
	Vinyl Chloride	0.2	ug/L	MAC-2	<0.2	<0.2
	Xylene; total	0.5	ug/L	AO-300	<0.5	<0.5
VOCs Surrogates	1,2-dichloroethane-d4	0	%		102	102
(%REC)	4-bromofluorobenzene	0	%		120	125
	Toluene-d8	0	%		95	95

# **Certificate of Analysis**



Client: Paterson Group

154 Colonnade Rd South

Nepean, ON

K2E 7T7

Attention: Mr. Russell Chown

PO#:

Invoice to: Paterson Group

Report Number: 1610507

Date Submitted: 2016-06-24

Date Reported: 2016-07-04

Project: PH2723

COC #: 56555

## **QC Summary**

Analyte	Blank	QC % Rec	QC Limits		
Run No 290004 Analysis/Extraction Date 20	016-06-30 <b>Analyst</b> T	JB			
Method CCME O.Reg 153/04					
Petroleum Hydrocarbons F1	<20 ug/L	98	60-140		
Method V 8260B					
Dichloropropene,1,3-					
Acetone	<30 ug/L	94	60-130		
Methyl Ethyl Ketone	<10 ug/L	87	60-130		
Methyl Isobutyl Ketone	<10 ug/L	83	60-130		
Methyl tert-Butyl Ether (MTBE)	<2 ug/L	80	60-130		
Run No 310325 Analysis/Extraction Date 20	016-06-24 <b>Analyst</b> K	. A			
Method C SM2130B					
Turbidity	<0.1 NTU	101	70-130		
Run No 310384 Analysis/Extraction Date 20	016-06-27 <b>Analyst</b> C	_N			
Method M SM3112B-3500B					
Mercury	<0.0001 mg/L	76-123			
Run No 310385 Analysis/Extraction Date 20	016-06-27 <b>Analyst</b> A	ET			
Method C SM4500-H+B					
Alkalinity (CaCO3)	<5 mg/L	99	90-110		
Conductivity	<5 uS/cm	99	90-110		

#### Guideline = ODWSOG

\* = Guideline Exceedence

All analysis completed in Ottawa, Ontario (unless otherwise indicated by \*\* which indicates analysis was completed in Mississauga, Ontario).

Results relate only to the parameters tested on the samples submitted.

Methods references and/or additional QA/QC information available on request.

# **Certificate of Analysis**



Client: Paterson Group

154 Colonnade Rd South

Nepean, ON

K2E 7T7

Attention: Mr. Russell Chown

PO#:

Invoice to: Paterson Group

Report Number: 1610507

Date Submitted: 2016-06-24

Date Reported: 2016-07-04

Project: PH2723

COC #: 56555

## **QC Summary**

Analyte	Blank	QC % Rec	QC Limits									
F	<0.10 mg/L	101	90-110									
рН	5.86	99	90-110									
Run No 310387 Analysis/Extraction Date 20	)16-06-28 <b>Analyst</b> J	LD										
Method CCME O.Reg 153/04												
Petroleum Hydrocarbons F2	<20 ug/L	110	60-140									
Petroleum Hydrocarbons F3	<50 ug/L	110	60-140									
Petroleum Hydrocarbons F4	<50 ug/L	110	60-140									
Run No 310389 Analysis/Extraction Date 20	016-06-27 <b>Analyst</b> N	P										
Method C SM4500-NO3-F												
N-NO2	<0.10 mg/L	103	80-120									
N-NO3	<0.10 mg/L	95	80-120									
Run No 310391 Analysis/Extraction Date 20	16-06-28 <b>Analyst</b> A	ET										
Method C SM2120C												
Colour	<2 TCU	100	90-110									
Run No 310396 Analysis/Extraction Date 20	016-06-27 <b>Analyst</b> N	P										
Method SM 4110												
Chloride	<1 mg/L	102	90-110									
SO4	<1 mg/L	104	90-110									
Run No 310410 Analysis/Extraction Date 20	016-06-28 <b>Analyst</b> S	KH										

#### Guideline = ODWSOG

\* = Guideline Exceedence

All analysis completed in Ottawa, Ontario (unless otherwise indicated by \*\* which indicates analysis was completed in Mississauga, Ontario).

Results relate only to the parameters tested on the samples submitted.

Methods references and/or additional QA/QC information available on request.

# **Certificate of Analysis**



Client: Paterson Group

154 Colonnade Rd South

Nepean, ON

K2E 7T7

Attention: Mr. Russell Chown

PO#:

Invoice to: Paterson Group

Report Number: 1610507
Date Submitted: 2016-06-24
Date Reported: 2016-07-04
Project: PH2723
COC #: 56555

### **QC Summary**

Analyte	Blank	QC % Rec	QC Limits		
Method M SM3120B-3500C					
Calcium	<1 mg/L	98	90-110		
Potassium	<1 mg/L	102	87-113		
Magnesium	<1 mg/L	98	76-124		
Sodium	<2 mg/L	101	82-118		
Run No 310438 Analysis/Extraction Date 20	)16-06-28 <b>Analyst</b> J	LD			
Method P 8270					
Methlynaphthalene, 1-	<0.1 ug/L	60	50-140		
Methlynaphthalene, 2-	<0.1 ug/L	54	50-140		
Acenaphthene	<0.1 ug/L	68	50-140		
Acenaphthylene	<0.1 ug/L	68	50-140		
Anthracene	<0.1 ug/L	80	50-140		
Benz[a]anthracene	<0.1 ug/L	80	50-140		
Benzo[a]pyrene	<0.01 ug/L	90	50-140		
Benzo[b]fluoranthene	<0.05 ug/L	80	50-140		
Benzo[ghi]perylene	<0.1 ug/L	88	50-140		
Benzo[k]fluoranthene	<0.05 ug/L	119	50-140		
Chrysene	<0.05 ug/L	84	50-140		

Guideline = ODWSOG

\* = Guideline Exceedence

All analysis completed in Ottawa, Ontario (unless otherwise indicated by \*\* which indicates analysis was completed in Mississauga, Ontario).

Results relate only to the parameters tested on the samples submitted.

Methods references and/or additional QA/QC information available on request.

# **Certificate of Analysis**



Client: Paterson Group

154 Colonnade Rd South

Nepean, ON

K2E 7T7

Attention: Mr. Russell Chown

PO#:

Invoice to: Paterson Group

Report Number: 1610507
Date Submitted: 2016-06-24
Date Reported: 2016-07-04
Project: PH2723
COC #: 56555

### **QC Summary**

Analyte	Blank	QC % Rec	QC Limits		
Dibenz[a h]anthracene	<0.1 ug/L	88	50-140		
Fluoranthene	<0.1 ug/L	84	50-140		
Fluorene	<0.1 ug/L	76	50-140		
Indeno[1 2 3-cd]pyrene	<0.1 ug/L	82	50-140		
Naphthalene	<0.1 ug/L	58	50-140		
Phenanthrene	<0.1 ug/L	78	50-140		
Pyrene	<0.1 ug/L	86	50-140		
Run No 310442 Analysis/Extraction Date 20	016-06-28 <b>Analyst</b> K	_A			
Method EPA 200.8					
Silver	<0.0001 mg/L	105	94-106		
Aluminum	<0.01 mg/L	104	89-111		
Arsenic	<0.001 mg/L	103	93-106		
Boron (total)	<0.01 mg/L	102	88-112		
Barium	<0.01 mg/L	106	91-109		
Beryllium	<0.0005 mg/L	100	93-107		
Cadmium	<0.0001 mg/L	104	93-107		
Chromium Total	<0.001 mg/L	100	94-106		
Copper	<0.001 mg/L	99	93-106		

Guideline = ODWSOG

\* = Guideline Exceedence

All analysis completed in Ottawa, Ontario (unless otherwise indicated by \*\* which indicates analysis was completed in Mississauga, Ontario).

Results relate only to the parameters tested on the samples submitted.

Methods references and/or additional QA/QC information available on request.

# **Certificate of Analysis**



Client: Paterson Group

154 Colonnade Rd South

Nepean, ON

K2E 7T7

Attention: Mr. Russell Chown

PO#:

Invoice to: Paterson Group

Report Number: 1610507
Date Submitted: 2016-06-24
Date Reported: 2016-07-04
Project: PH2723
COC #: 56555

## **QC Summary**

Analyte	Blank	QC % Rec	QC Limits
Iron	<0.03 mg/L	104	92-107
Manganese	<0.01 mg/L	100	94-106
Molybdenum	<0.005 mg/L	104	94-106
Nickel	<0.005 mg/L	99	94-106
Lead	<0.001 mg/L	103	70-130
Antimony	<0.0005 mg/L	100	80-120
Selenium	<0.001 mg/L	101	91-108
Strontium	<0.001 mg/L	101	89-110
Thallium	<0.0001 mg/L	101	95-105
Uranium	<0.001 mg/L	101	94-106
Zinc	<0.01 mg/L	105	94-106
Run No 310601 Analysis/Extraction Date 20	016-06-27 <b>Analyst</b> R	<u>_</u> K	
Method SUBCONTRACT P	_		
Chromium VI	<0.01 mg/L	104	
N-NH3	<0.01 mg/L	106	
Phenols	<0.001 mg/L	92	
S2-	<0.02 mg/L	104	
Tannin & Lignin	<0.1 mg/L	100	

Guideline = ODWSOG

\* = Guideline Exceedence

All analysis completed in Ottawa, Ontario (unless otherwise indicated by \*\* which indicates analysis was completed in Mississauga, Ontario).

Results relate only to the parameters tested on the samples submitted.

Methods references and/or additional QA/QC information available on request.

# **Certificate of Analysis**



Client: Paterson Group

154 Colonnade Rd South

Nepean, ON

K2E 7T7

Attention: Mr. Russell Chown

PO#:

Invoice to: Paterson Group

Report Number: 1610507

Date Submitted: 2016-06-24

Date Reported: 2016-07-04

Project: PH2723

COC #: 56555

## **QC Summary**

Analyte	Blank	QC % Rec	QC Limits		
Total Kjeldahl Nitrogen	<0.1 mg/L	99			
Run No 310640 Analysis/Extraction Date 20	16-07-04 <b>Analyst</b> N	Р			
Method C Ion Balance					
Ion Balance					
Method C SM2340B					
Hardness as CaCO3					
Method C SM2540					
TDS (COND - CALC)					
Run No 310645 Analysis/Extraction Date 20	16-06-30 <b>Analyst</b> T	JB			
Method V 8260B					
Tetrachloroethane, 1,1,1,2-	<0.5 ug/L	117	60-130		
Trichloroethane, 1,1,1-	<0.4 ug/L	100	60-130		
Tetrachloroethane, 1,1,2,2-	<0.5 ug/L	111	60-130		
Trichloroethane, 1,1,2-	<0.4 ug/L	107	60-130		
Dichloroethane, 1,1-	<0.4 ug/L	106	60-130		
Dichloroethylene, 1,1-	<0.5 ug/L	92	60-130		
Dichlorobenzene, 1,2-	<0.4 ug/L	110	60-130		
Dichloroethane, 1,2-	<0.2 ug/L	100	60-130		
Dichloropropane, 1,2-	<0.5 ug/L	104	60-130		

Guideline = ODWSOG

\* = Guideline Exceedence

All analysis completed in Ottawa, Ontario (unless otherwise indicated by \*\* which indicates analysis was completed in Mississauga, Ontario).

Results relate only to the parameters tested on the samples submitted.

Methods references and/or additional QA/QC information available on request.

# **Certificate of Analysis**



Client: Paterson Group

154 Colonnade Rd South

Nepean, ON

K2E 7T7

Attention: Mr. Russell Chown

PO#:

Invoice to: Paterson Group

Report Number: 1610507
Date Submitted: 2016-06-24
Date Reported: 2016-07-04
Project: PH2723
COC #: 56555

### **QC Summary**

Analyte	Blank	QC % Rec	QC Limits
Dichlorobenzene, 1,3-	<0.4 ug/L	107	60-130
Dichlorobenzene, 1,4-	<0.4 ug/L	98	60-130
Benzene	<0.5 ug/L	98	60-130
Bromodichloromethane	<0.3 ug/L	101	60-130
Bromoform	<0.4 ug/L	111	60-130
Bromomethane	<0.5 ug/L	87	60-130
Dichloroethylene, 1,2-cis-	<0.4 ug/L	103	60-130
Dichloropropene,1,3-cis-	<0.2 ug/L	104	60-130
Carbon Tetrachloride	<0.2 ug/L	95	60-130
Chloroform	<0.5 ug/L	100	60-130
Dibromochloromethane	<0.3 ug/L	102	60-130
Dichlorodifluoromethane	<0.5 ug/L	103	60-130
Methylene Chloride	<4.0 ug/L	82	60-130
Ethylbenzene	<0.5 ug/L	98	60-130
Ethylene dibromide	<0.2 ug/L	107	60-130
Hexane (n)	<5 ug/L	80	60-130
m/p-xylene	<0.4 ug/L	97	60-130
Chlorobenzene	<0.2 ug/L	93	60-130

#### Guideline = ODWSOG

\* = Guideline Exceedence

All analysis completed in Ottawa, Ontario (unless otherwise indicated by \*\* which indicates analysis was completed in Mississauga, Ontario).

Results relate only to the parameters tested on the samples submitted.

Methods references and/or additional QA/QC information available on request.

# **Certificate of Analysis**



Client: Paterson Group

154 Colonnade Rd South

Nepean, ON

K2E 7T7

Attention: Mr. Russell Chown

PO#:

Invoice to: Paterson Group

Report Number: 1610507

Date Submitted: 2016-06-24

Date Reported: 2016-07-04

Project: PH2723

COC #: 56555

## **QC Summary**

Analyte	Blank	QC % Rec	QC Limits		
o-xylene	<0.4 ug/L	101	60-130		
Styrene	<0.5 ug/L	98	60-130		
Dichloroethylene, 1,2-trans-	<0.4 ug/L	95	60-130		
Dichloropropene,1,3-trans-	<0.2 ug/L	108	60-130		
Tetrachloroethylene	<0.3 ug/L	98	60-130		
Toluene	<0.5 ug/L	101	60-130		
Trichloroethylene	<0.3 ug/L	95	60-130		
Trichlorofluoromethane	<0.5 ug/L	99	60-130		
Vinyl Chloride	<0.2 ug/L	93	60-130		
Run No 310647 Analysis/Extraction Date 20	016-07-04 <b>Analyst</b> T	JB			
Method V 8260B					
Xylene Mixture					
Run No 310666 Analysis/Extraction Date 20	016-07-04 <b>Analyst</b> A	ET			
Method C SM5310C		_	_		
DOC	<0.5 mg/L	104	84-116		

Guideline = ODWSOG

\* = Guideline Exceedence

All analysis completed in Ottawa, Ontario (unless otherwise indicated by \*\* which indicates analysis was completed in Mississauga, Ontario).

Results relate only to the parameters tested on the samples submitted.

Methods references and/or additional QA/QC information available on request.

## **Certificate of Analysis**



Client: Paterson Group

154 Colonnade Rd South

Nepean, ON K2E 7T7

Attention: Mr. Russell Chown

PO#:

Invoice to: Paterson Group Page 1 of 3

Report Number: 1611394
Date Submitted: 2016-07-06
Date Reported: 2016-07-13
Project: PH 2723
COC #: 183211

#### Dear Russell Chown:

Please find attached the analytical results for your samples. If you have any questions regarding this report, please do not hesitate to call (613-727-56	PΙ	ease fin	d attac	ched the	e analy	rtical	resul	ts fo	r your	samp	oles. If	you	have a	any o	questi	ons re	garding	g this r	eport.	plea	se do	not	hesita	ite to	call	(613	-727	-569	2)
---	----	----------	---------	----------	---------	--------	-------	-------	--------	------	----------	-----	--------	-------	--------	--------	---------	----------	--------	------	-------	-----	--------	--------	------	------	------	------	----

Report Comments:

APPROVAL:	
	Tanya Baillargeon

Team Lead, Organics

All analysis is completed in Ottawa, Ontario (unless otherwise indicated).

Exova Ottawa is accredited by CALA, Canadian Association for Laboratory Accreditation to ISO/IEC 17025 for tests which appear on our CALA scope of accreditation. It can be found at http://www.cala.ca/scopes/2602.pdf.

Exova (Ottawa) is certified and accredited for specific parameters by OMAFRA, Ontario Ministry of Agriculture, Food and Rural Affairs (for farm soils). Licensed by Ontario MOE for specific tests in drinking water.

Exova (Mississauga) is accredited for specific parameters by SCC, Standards Council of Canada (to ISO 17025)

Please note: Field data, where presented on the report, has been provided by the client and is presented for informational purposes only. Guideline values listed on this report are provided for ease of use (informational purposes) only. Exova recommends consulting the official provincial or federal guideline as required.

# **Certificate of Analysis**



Client: Paterson Group

154 Colonnade Rd South

Nepean, ON

K2E 7T7

Attention: Mr. Russell Chown

PO#:

Invoice to: Paterson Group

Report Number: 1611394

Date Submitted: 2016-07-06

Date Reported: 2016-07-13

Project: PH 2723

COC #: 183211

Group	Analyte	MRL	Units	Lab I.D. Sample Matrix Sample Type Sampling Date Sample I.D.  Guideline	1249217 Water 2016-06-23 TW1	1249218 Water 2016-06-23 TW3
PCBs	Polychlorinated Biphenyls (PCBs)	0.1	ug/L		<0.1	<0.1

Guideline = \* = Guideline Exceedence

All analysis completed in Ottawa, Ontario (unless otherwise indicated by \*\* which indicates analysis was completed in Mississauga, Ontario).

Results relate only to the parameters tested on the samples submitted.

Methods references and/or additional QA/QC information available on request.

## **Certificate of Analysis**



Client: Paterson Group

154 Colonnade Rd South

Nepean, ON

K2E 7T7

Attention: Mr. Russell Chown

PO#:

Invoice to: Paterson Group

Report Number: 1611394
Date Submitted: 2016-07-06
Date Reported: 2016-07-13
Project: PH 2723
COC #: 183211

## **QC Summary**

Analyte	Blank	QC % Rec	QC Limits		
Run No 208523 Analysis/Extraction Date 2016-07-08 Analyst C_M					
Method P 8081A					
Polychlorinated Biphenyls	<0.1 ug/L	103	60-140		

## **Certificate of Analysis**



Laboratory Supervisor, Organics

Client: Paterson Group

154 Colonnade Rd South

Nepean, ON K2E 7T7

Attention: Mr. Russell Chown

PO#:

Invoice to: Paterson Group Page 1 of 14

Report Number: 1610511

Date Submitted: 2016-06-24

Date Reported: 2016-07-04

Project: PH 2723

COC #: 56556

Dear Russell Chown:			
Please find attached the analytical results for your samples	s. If you have any questions regarding this report, plea	ıse do not hesi	tate to call (613-727-5692).
Report Comments:			
ADDDOVAL	A DE		
APPROVAL:  Nadine Pinsonneault	APF	PROVAL: Ch	narlie (Long) Qu

All analysis is completed in Ottawa, Ontario (unless otherwise indicated).

Team Leader, Inorganics

Exova Ottawa is accredited by CALA, Canadian Association for Laboratory Accreditation to ISO/IEC 17025 for tests which appear on our CALA scope of accreditation. It can be found at <a href="http://www.cala.ca/scopes/2602.pdf">http://www.cala.ca/scopes/2602.pdf</a>.

Exova (Ottawa) is certified and accredited for specific parameters by OMAFRA, Ontario Ministry of Agriculture, Food and Rural Affairs (for farm soils). Licensed by Ontario MOE for specific tests in drinking water.

Exova (Mississauga) is accredited for specific parameters by SCC, Standards Council of Canada (to ISO 17025)

Please note: Field data, where presented on the report, has been provided by the client and is presented for informational purposes only. Guideline values listed on this report are provided for ease of use (informational purposes) only. Exova recommends consulting the official provincial or federal guideline as required.

## **Certificate of Analysis**



Client: Paterson Group

154 Colonnade Rd South

Nepean, ON

K2E 7T7

Attention: Mr. Russell Chown

PO#:

Invoice to: Paterson Group

 Report Number:
 1610511

 Date Submitted:
 2016-06-24

 Date Reported:
 2016-07-04

 Project:
 PH 2723

 COC #:
 56556

Group	Analyte	MRL	Units	Lab I.D. Sample Matrix Sample Type Sampling Date Sample I.D.  Guideline	1247172 Water 2016-06-24 TW2
Calculations	Hardness as CaCO3	1	mg/L	OG-100	368*
	Ion Balance	0.01	-		0.99
	TDS (COND - CALC)	1	mg/L	AO-500	526*
General Chemistry	Alkalinity as CaCO3	5	mg/L	OG-500	327
	CI	1	mg/L	AO-250	60
	Colour	2	TCU	AO-5	4
	Conductivity	5	uS/cm		810
	DOC	0.5	mg/L	AO-5	2.4
	F	0.10	mg/L	MAC-1.5	0.33
	N-NO2	0.10	mg/L	MAC-1.0	<0.10
	N-NO3	0.10	mg/L	MAC-10.0	0.70
	рН	1.00		6.5-8.5	8.10
	SO4	1	mg/L	AO-500	41
	Turbidity	0.1	NTU	AO-5.0	0.5
Mercury	Hg	0.0001	mg/L	MAC-0.001	<0.0001
Metals	Ag	0.0001	mg/L		<0.0001
	Al	0.01	mg/L	OG-0.1	<0.01
	As	0.001	mg/L	IMAC-0.025	<0.001
	В	0.01	mg/L	IMAC-5.0	0.14
	Ва	0.01	mg/L	MAC-1.0	0.27
	Be	0.0005	mg/L		<0.0005
	Ca	1	mg/L		93
	Cd	0.0001	mg/L	MAC-0.005	<0.0001
	Cr	0.001	mg/L	MAC-0.05	<0.001
	Cr(VI)	0.010	mg/L		<0.010
	Cu	0.001	mg/L	AO-1.0	<0.001

#### Guideline = ODWSOG

#### \* = Guideline Exceedence

All analysis completed in Ottawa, Ontario (unless otherwise indicated by \*\* which indicates analysis was completed in Mississauga, Ontario).

Results relate only to the parameters tested on the samples submitted.

Methods references and/or additional QA/QC information available on request.

# **Certificate of Analysis**



Client: Paterson Group

154 Colonnade Rd South

Nepean, ON

K2E 7T7

Attention: Mr. Russell Chown

PO#:

Invoice to: Paterson Group

Report Number: 1610511
Date Submitted: 2016-06-24
Date Reported: 2016-07-04
Project: PH 2723
COC #: 56556

<b>Q</b>	Analysis	MRL	Units	Lab I.D. Sample Matrix Sample Type Sampling Date Sample I.D.  Guideline	1247172 Water 2016-06-24 TW2
Group Metals	Analyte Fe	0.03		AO-0.3	0.10
ivietais	 К	1	mg/L mg/L	AU-0.3	3
	Mg	1	mg/L		33
	Mn	0.01	mg/L	AO-0.05	0.01
	Mo	0.005	mg/L	AO-0.05	<0.005
	Na Na	0.003	mg/L	AO-200	38
	Ni	0.005	mg/L	AO-200	<0.005
	Pb	0.003	mg/L	MAC-0.010	<0.003
	Sb	0.0005	mg/L	IMAC-0.006	<0.001
	Se	0.0003	mg/L	MAC-0.00	<0.000
	Sr Sr	0.001	mg/L	IVIAO-0.01	2.33
	TI	0.0001	mg/L		<0.0001
	U	0.001	mg/L	MAC-0.02	0.002
	Zn	0.01	mg/L	AO-5.0	<0.01
Nutrients	Total Kjeldahl Nitrogen	0.1	mg/L	710 0.0	0.2
Others	Alpha-androstrane	0			110
	F1 (C6-C10)	20	ug/L		<20
	F2 (C10-C16)	20	ug/L		<20
	F3 (C16-C34)	50	ug/L		<50
	F4 (C34-C50)	50	ug/L		<50
Phenols	Phenols	0.001	mg/L		<0.001
Semi-Volatiles	1-methylnaphthalene	0.1	ug/L		<0.1
	2-methylnaphthalene	0.1	ug/L		<0.1
	Acenaphthene	0.1	ug/L		<0.1
	Acenaphthylene	0.1	ug/L		<0.1
	Anthracene	0.1	ug/L		<0.1

#### Guideline = ODWSOG

#### \* = Guideline Exceedence

All analysis completed in Ottawa, Ontario (unless otherwise indicated by \*\* which indicates analysis was completed in Mississauga, Ontario).

Results relate only to the parameters tested on the samples submitted.

Methods references and/or additional QA/QC information available on request.

# **Certificate of Analysis**



Client: Paterson Group

154 Colonnade Rd South

Nepean, ON

K2E 7T7

Attention: Mr. Russell Chown

PO#:

Invoice to: Paterson Group

Report Number: 1610511
Date Submitted: 2016-06-24
Date Reported: 2016-07-04
Project: PH 2723
COC #: 56556

				Lab I.D. Sample Matrix Sample Type Sampling Date Sample I.D.	1247172 Water 2016-06-24 TW2
Group	Analyte	MRL	Units	Guideline	
Semi-Volatiles	Benzo(a)anthracene	0.1	ug/L		<0.1
	Benzo(a)pyrene	0.01	ug/L	MAC-0.01	<0.01
	Benzo(b)fluoranthene	0.05	ug/L		<0.05
	Benzo(g,h,i)perylene	0.1	ug/L		<0.1
	Benzo(k)fluoranthene	0.05	ug/L		<0.05
	Chrysene	0.05	ug/L		<0.05
	Dibenzo(a,h)anthracene	0.1	ug/L		<0.1
	Fluoranthene	0.1	ug/L		<0.1
	Fluorene	0.1	ug/L		<0.1
	Indeno(1,2,3-c,d)pyrene	0.1	ug/L		<0.1
	Naphthalene	0.1	ug/L		<0.1
	Phenanthrene	0.1	ug/L		<0.1
	Pyrene	0.1	ug/L		<0.1
Subcontract	N-NH3	0.01	mg/L		0.03
	S2-	0.02	mg/L	AO-0.05	<0.02
	Tannin & Lignin	0.1	mg/L		<0.1
VOCs	1,1,1,2-tetrachloroethane	0.5	ug/L		<0.5
	1,1,1-trichloroethane	0.4	ug/L		<0.4
	1,1,2,2-tetrachloroethane	0.5	ug/L		<0.5
	1,1,2-trichloroethane	0.4	ug/L		<0.4
	1,1-dichloroethane	0.4	ug/L		<0.4
	1,1-dichloroethylene	0.5	ug/L	MAC-14	<0.5
	1,2-dichlorobenzene	0.4	ug/L	MAC-200	<0.4
	1,2-dichloroethane	0.2	ug/L	IMAC-5	<0.2
	1,2-dichloropropane	0.5	ug/L		<0.5
	1,3-dichlorobenzene	0.4	ug/L		<0.4

#### Guideline = ODWSOG

#### \* = Guideline Exceedence

All analysis completed in Ottawa, Ontario (unless otherwise indicated by \*\* which indicates analysis was completed in Mississauga, Ontario).

Results relate only to the parameters tested on the samples submitted.

Methods references and/or additional QA/QC information available on request.

# **Certificate of Analysis**



Client: Paterson Group

154 Colonnade Rd South

Nepean, ON

K2E 7T7

Attention: Mr. Russell Chown

PO#:

Invoice to: Paterson Group

Report Number: 1610511
Date Submitted: 2016-06-24
Date Reported: 2016-07-04
Project: PH 2723
COC #: 56556

				Lab I.D. Sample Matrix Sample Type Sampling Date Sample I.D.	1247172 Water 2016-06-24 TW2
Group	Analyte	MRL	Units	Guideline	
VOCs	1,3-Dichloropropylene (cis+trans)	0.2	ug/L		<0.2
	1,4-dichlorobenzene	0.4	ug/L	MAC-5	<0.4
	Acetone	30	ug/L		<30
	Benzene	0.5	ug/L	MAC-5	<0.5
	Bromodichloromethane	0.3	ug/L		<0.3
	Bromoform	0.4	ug/L		<0.4
	Bromomethane	0.5	ug/L		<0.5
	c-1,2-Dichloroethylene	0.4	ug/L		<0.4
	c-1,3-Dichloropropylene	0.2	ug/L		<0.2
	Carbon Tetrachloride	0.2	ug/L	MAC-5	<0.2
	Chloroform	0.5	ug/L		<0.5
	Dibromochloromethane	0.3	ug/L		<0.3
	Dichlorodifluoromethane	0.5	ug/L		<0.5
	Dichloromethane	4.0	ug/L	MAC-50	<4.0
	Ethylbenzene	0.5	ug/L	AO-2.4	<0.5
	Ethylene Dibromide	0.2	ug/L		<0.2
	Hexane	5	ug/L		<5
	m/p-xylene	0.4	ug/L		<0.4
	Methyl Ethyl Ketone (MEK)	10	ug/L		<10
	Methyl Isobutyl Ketone (MIBK)	10	ug/L		<10
	Methyl Tert Butyl Ether (MTBE)	2	ug/L		<2
	Monochlorobenzene	0.2	ug/L	MAC-80	<0.2
	o-xylene	0.4	ug/L		<0.4
	Styrene	0.5	ug/L		<0.5
	t-1,2-Dichloroethylene	0.4	ug/L		<0.4
	t-1,3-Dichloropropylene	0.2	ug/L		<0.2

#### Guideline = ODWSOG

#### \* = Guideline Exceedence

All analysis completed in Ottawa, Ontario (unless otherwise indicated by \*\* which indicates analysis was completed in Mississauga, Ontario).

Results relate only to the parameters tested on the samples submitted.

Methods references and/or additional QA/QC information available on request.

# **Certificate of Analysis**



Client: Paterson Group

154 Colonnade Rd South

Nepean, ON

K2E 7T7

Attention: Mr. Russell Chown

PO#:

Invoice to: Paterson Group

 Report Number:
 1610511

 Date Submitted:
 2016-06-24

 Date Reported:
 2016-07-04

 Project:
 PH 2723

 COC #:
 56556

Group	Analyte	MRL	Units	Lab I.D. Sample Matrix Sample Type Sampling Date Sample I.D.  Guideline	1247172 Water 2016-06-24 TW2
VOCs	Tetrachloroethylene	0.3	ug/L	MAC-30	<0.3
	Toluene	0.5	ug/L	AO-24	0.6
	Trichloroethylene	0.3	ug/L	MAC-5	<0.3
	Trichlorofluoromethane	0.5	ug/L		<0.5
	Vinyl Chloride	0.2	ug/L	MAC-2	<0.2
	Xylene; total	0.5	ug/L	AO-300	<0.5
VOCs Surrogates	1,2-dichloroethane-d4	0	%		105
(%REC)	4-bromofluorobenzene	0	%		120
	Toluene-d8	0	%		96

# **Certificate of Analysis**



Client: Paterson Group

154 Colonnade Rd South

Nepean, ON

K2E 7T7

Attention: Mr. Russell Chown

PO#:

Invoice to: Paterson Group

Report Number: 1610511
Date Submitted: 2016-06-24
Date Reported: 2016-07-04
Project: PH 2723
COC #: 56556

## **QC Summary**

Analyte	Blank	QC % Rec	QC Limits		
Run No 290004 Analysis/Extraction Date 20	016-07-04 <b>Analyst</b> T	JB			
Method CCME O.Reg 153/04					
Petroleum Hydrocarbons F1	<20 ug/L	103	60-140		
Method V 8260B					
Dichloropropene,1,3-	Dichloropropene,1,3-				
Acetone	<30 ug/L	94	60-130		
Methyl Ethyl Ketone	<10 ug/L	87	60-130		
Methyl Isobutyl Ketone	<10 ug/L	83	60-130		
Methyl tert-Butyl Ether (MTBE)	<2 ug/L	80	60-130		
Run No 310325 Analysis/Extraction Date 20	016-06-24 <b>Analyst</b> K	. A			
Method C SM2130B					
Turbidity	<0.1 NTU	101	70-130		
Run No 310354 Analysis/Extraction Date 20	016-06-27 <b>Analyst</b> J	LD			
Method P 8270					
Methlynaphthalene, 1-	<0.1 ug/L	64	50-140		
Methlynaphthalene, 2-	<0.1 ug/L	62	50-140		
Acenaphthene	<0.1 ug/L	64	50-140		
Acenaphthylene	<0.1 ug/L	64	50-140		

Guideline = ODWSOG

\* = Guideline Exceedence

All analysis completed in Ottawa, Ontario (unless otherwise indicated by \*\* which indicates analysis was completed in Mississauga, Ontario).

Results relate only to the parameters tested on the samples submitted.

Methods references and/or additional QA/QC information available on request.

# **Certificate of Analysis**



Client: Paterson Group

154 Colonnade Rd South

Nepean, ON

K2E 7T7

Attention: Mr. Russell Chown

PO#:

Invoice to: Paterson Group

Report Number: 1610511
Date Submitted: 2016-06-24
Date Reported: 2016-07-04
Project: PH 2723
COC #: 56556

### **QC Summary**

Analyte	Blank	QC % Rec	QC Limits
Anthracene	<0.1 ug/L	68	50-140
Benz[a]anthracene	<0.1 ug/L	68	50-140
Benzo[a]pyrene	<0.01 ug/L	68	50-140
Benzo[b]fluoranthene	<0.05 ug/L	63	50-140
Benzo[ghi]perylene	<0.1 ug/L	72	50-140
Benzo[k]fluoranthene	<0.05 ug/L	77	50-140
Chrysene	<0.05 ug/L	74	50-140
Dibenz[a h]anthracene	<0.1 ug/L	68	50-140
Fluoranthene	<0.1 ug/L	68	50-140
Fluorene	<0.1 ug/L	64	50-140
Indeno[1 2 3-cd]pyrene	<0.1 ug/L	68	50-140
Naphthalene	<0.1 ug/L	62	50-140
Phenanthrene	<0.1 ug/L	64	50-140
Pyrene	<0.1 ug/L	68	50-140
Run No 310384 Analysis/Extraction Date 20	016-06-27 <b>Analysi</b> C	_N	
Method M SM3112B-3500B			
Mercury	<0.0001 mg/L	98	76-123
Run No 310385 Analysis/Extraction Date 20	016-06-27 <b>Analyst</b> A	ET	

#### Guideline = ODWSOG

\* = Guideline Exceedence

All analysis completed in Ottawa, Ontario (unless otherwise indicated by \*\* which indicates analysis was completed in Mississauga, Ontario).

Results relate only to the parameters tested on the samples submitted.

Methods references and/or additional QA/QC information available on request.

# **Certificate of Analysis**



Client: Paterson Group

154 Colonnade Rd South

Nepean, ON

K2E 7T7

Attention: Mr. Russell Chown

PO#:

Invoice to: Paterson Group

Report Number: 1610511
Date Submitted: 2016-06-24
Date Reported: 2016-07-04
Project: PH 2723
COC #: 56556

## **QC Summary**

Analyte	Blank	QC % Rec	QC Limits	
Method C SM4500-H+B				
Alkalinity (CaCO3)	<5 mg/L	99	90-110	
Conductivity	<5 uS/cm	99	90-110	
F	<0.10 mg/L	101	90-110	
рН	5.86	99	90-110	
Run No 310387 Analysis/Extraction Date 20	016-06-28 <b>Analyst</b> J	LD		
Method CCME O.Reg 153/04				
Petroleum Hydrocarbons F2	<20 ug/L	110	60-140	
Petroleum Hydrocarbons F3	<50 ug/L	110	60-140	
Petroleum Hydrocarbons F4	<50 ug/L	110	60-140	
Run No 310389 Analysis/Extraction Date 20	)16-06-27 <b>Analyst</b> N	P		
Method C SM4500-NO3-F				
N-NO2	<0.10 mg/L	103	80-120	
N-NO3	<0.10 mg/L	95	80-120	
Run No 310391 Analysis/Extraction Date 20	016-06-28 <b>Analyst</b> A	ET		
Method C SM2120C				
Colour	<2 TCU	100	90-110	
Run No 310396 Analysis/Extraction Date 2016-06-27 Analyst NP				
Method SM 4110				

#### Guideline = ODWSOG

\* = Guideline Exceedence

All analysis completed in Ottawa, Ontario (unless otherwise indicated by \*\* which indicates analysis was completed in Mississauga, Ontario).

Results relate only to the parameters tested on the samples submitted.

Methods references and/or additional QA/QC information available on request.

# **Certificate of Analysis**



Client: Paterson Group

154 Colonnade Rd South

Nepean, ON

K2E 7T7

Attention: Mr. Russell Chown

PO#:

Invoice to: Paterson Group

Report Number: 1610511
Date Submitted: 2016-06-24
Date Reported: 2016-07-04
Project: PH 2723
COC #: 56556

## **QC Summary**

Analyte	Blank	QC % Rec	QC Limits	
Chloride	<1 mg/L	102	90-110	
SO4	<1 mg/L	104	90-110	
Run No 310410 Analysis/Extraction Date 2016-06-28 Analyst SKH				
Method M SM3120B-3500C				
Calcium	<1 mg/L	98	90-110	
Potassium	<1 mg/L	102	87-113	
Magnesium	<1 mg/L	98	76-124	
Sodium	<2 mg/L	101	82-118	
Run No 310442 Analysis/Extraction Date 2016-06-28 Analyst K_A				
Method EPA 200.8				
Silver	<0.0001 mg/L	105	94-106	
Aluminum	<0.01 mg/L	104	89-111	
Arsenic	<0.001 mg/L	103	93-106	
Boron (total)	<0.01 mg/L	102	88-112	
Barium	<0.01 mg/L	106	91-109	
Beryllium	<0.0005 mg/L	100	93-107	
Cadmium	<0.0001 mg/L	104	93-107	
Chromium Total	<0.001 mg/L	100	94-106	

Guideline = ODWSOG

\* = Guideline Exceedence

All analysis completed in Ottawa, Ontario (unless otherwise indicated by \*\* which indicates analysis was completed in Mississauga, Ontario).

Results relate only to the parameters tested on the samples submitted.

Methods references and/or additional QA/QC information available on request.

# **Certificate of Analysis**



Client: Paterson Group

154 Colonnade Rd South

Nepean, ON

K2E 7T7

Attention: Mr. Russell Chown

PO#:

Invoice to: Paterson Group

Report Number: 1610511
Date Submitted: 2016-06-24
Date Reported: 2016-07-04
Project: PH 2723
COC #: 56556

### **QC Summary**

Analyte	Blank	QC % Rec	QC Limits	
Copper	<0.001 mg/L	99	93-106	
Iron	<0.03 mg/L	104	92-107	
Manganese	<0.01 mg/L	100	94-106	
Molybdenum	<0.005 mg/L	104	94-106	
Nickel	<0.005 mg/L	99	94-106	
Lead	<0.001 mg/L	103	70-130	
Antimony	<0.0005 mg/L	100	80-120	
Selenium	<0.001 mg/L	101	91-108	
Strontium	<0.001 mg/L	101	89-110	
Thallium	<0.0001 mg/L	101	95-105	
Uranium	<0.001 mg/L	101	94-106	
Zinc	<0.01 mg/L	105	94-106	
Run No 310600 Analysis/Extraction Date 2016-06-27 Analyst R_K				
Method SUBCONTRACT P				
Chromium VI	<0.01 mg/L	104		
N-NH3	<0.01 mg/L	106		
Phenols	<0.001 mg/L	96		
S2-	<0.02 mg/L	104		

Guideline = ODWSOG

\* = Guideline Exceedence

All analysis completed in Ottawa, Ontario (unless otherwise indicated by \*\* which indicates analysis was completed in Mississauga, Ontario).

Results relate only to the parameters tested on the samples submitted.

Methods references and/or additional QA/QC information available on request.

## **Certificate of Analysis**



Client: Paterson Group

154 Colonnade Rd South

Nepean, ON

K2E 7T7

Attention: Mr. Russell Chown

PO#:

Invoice to: Paterson Group

Report Number: 1610511
Date Submitted: 2016-06-24
Date Reported: 2016-07-04
Project: PH 2723
COC #: 56556

### **QC Summary**

Analyte	Blank	QC % Rec	QC Limits
Tannin & Lignin	<0.1 mg/L	100	
Total Kjeldahl Nitrogen	<0.1 mg/L	99	
Run No 310645 Analysis/Extraction Date 20	016-06-30 <b>Analyst</b> T	JB	
Method V 8260B			
Tetrachloroethane, 1,1,1,2-	<0.5 ug/L	117	60-130
Trichloroethane, 1,1,1-	<0.4 ug/L	100	60-130
Tetrachloroethane, 1,1,2,2-	<0.5 ug/L	111	60-130
Trichloroethane, 1,1,2-	<0.4 ug/L	107	60-130
Dichloroethane, 1,1-	<0.4 ug/L	106	60-130
Dichloroethylene, 1,1-	<0.5 ug/L	92	60-130
Dichlorobenzene, 1,2-	<0.4 ug/L	110	60-130
Dichloroethane, 1,2-	<0.2 ug/L	100	60-130
Dichloropropane, 1,2-	<0.5 ug/L	104	60-130
Dichlorobenzene, 1,3-	<0.4 ug/L	107	60-130
Dichlorobenzene, 1,4-	<0.4 ug/L	98	60-130
Benzene	<0.5 ug/L	98	60-130
Bromodichloromethane	<0.3 ug/L	101	60-130
Bromoform	<0.4 ug/L	111	60-130

Guideline = ODWSOG

\* = Guideline Exceedence

All analysis completed in Ottawa, Ontario (unless otherwise indicated by \*\* which indicates analysis was completed in Mississauga, Ontario).

Results relate only to the parameters tested on the samples submitted.

Methods references and/or additional QA/QC information available on request.

## **Certificate of Analysis**



Client: Paterson Group

154 Colonnade Rd South

Nepean, ON

K2E 7T7

Attention: Mr. Russell Chown

PO#:

Invoice to: Paterson Group

Report Number: 1610511
Date Submitted: 2016-06-24
Date Reported: 2016-07-04
Project: PH 2723
COC #: 56556

### **QC Summary**

Analyte	Blank	QC % Rec	QC Limits
Bromomethane	<0.5 ug/L	87	60-130
Dichloroethylene, 1,2-cis-	<0.4 ug/L	103	60-130
Dichloropropene,1,3-cis-	<0.2 ug/L	104	60-130
Carbon Tetrachloride	<0.2 ug/L	95	60-130
Chloroform	<0.5 ug/L	100	60-130
Dibromochloromethane	<0.3 ug/L	102	60-130
Dichlorodifluoromethane	<0.5 ug/L	103	60-130
Methylene Chloride	<4.0 ug/L	82	60-130
Ethylbenzene	<0.5 ug/L	98	60-130
Ethylene dibromide	<0.2 ug/L	107	60-130
Hexane (n)	<5 ug/L	80	60-130
m/p-xylene	<0.4 ug/L	97	60-130
Chlorobenzene	<0.2 ug/L	93	60-130
o-xylene	<0.4 ug/L	101	60-130
Styrene	<0.5 ug/L	98	60-130
Dichloroethylene, 1,2-trans-	<0.4 ug/L	95	60-130
Dichloropropene,1,3-trans-	<0.2 ug/L	108	60-130
Tetrachloroethylene	<0.3 ug/L	98	60-130

#### Guideline = ODWSOG

#### \* = Guideline Exceedence

All analysis completed in Ottawa, Ontario (unless otherwise indicated by \*\* which indicates analysis was completed in Mississauga, Ontario).

Results relate only to the parameters tested on the samples submitted.

Methods references and/or additional QA/QC information available on request.

## **Certificate of Analysis**



Client: Paterson Group

154 Colonnade Rd South

Nepean, ON

K2E 7T7

Attention: Mr. Russell Chown

PO#:

Invoice to: Paterson Group

Report Number: 1610511
Date Submitted: 2016-06-24
Date Reported: 2016-07-04
Project: PH 2723
COC #: 56556

### **QC Summary**

Analyte	Blank	QC % Rec	QC Limits	
Toluene	<0.5 ug/L	101	60-130	
Trichloroethylene	<0.3 ug/L	95	60-130	
Trichlorofluoromethane	<0.5 ug/L	99	60-130	
Vinyl Chloride	<0.2 ug/L	93	60-130 60-130	
Run No 310647 Analysis/Extraction Date 20	16-07-04 <b>Analyst</b> T	JB		
Method V 8260B				
Xylene Mixture				
Run No 310657 Analysis/Extraction Date 20	16-07-04 <b>Analyst</b> N	Р		
Method C Ion Balance				
Ion Balance				
Method C SM2340B				
Hardness as CaCO3				
Method C SM2540				
TDS (COND - CALC)				
Run No 310666 Analysis/Extraction Date 20	16-07-04 <b>Analyst</b> A	ET		
Method C SM5310C				
DOC	<0.5 mg/L	104	84-116	

Guideline = ODWSOG

\* = Guideline Exceedence

All analysis completed in Ottawa, Ontario (unless otherwise indicated by \*\* which indicates analysis was completed in Mississauga, Ontario).

Results relate only to the parameters tested on the samples submitted.

Methods references and/or additional QA/QC information available on request.

### **Certificate of Analysis**



Client: Paterson Group

154 Colonnade Rd South

Nepean, ON K2E 7T7

Attention: Mr. Russell Chown

PO#:

Invoice to: Paterson Group Page 1 of 3

Report Number: 1610522
Date Submitted: 2016-06-24
Date Reported: 2016-07-04
Project: PH2723
COC #: 56557

### **Dear Russell Chown:**

P	lease f	ind	attac	hed	the	analy	∕tica	l resi	ılts	for yo	ur sam	ples. If	you	have an	y q	uestions re	gardin	g this	repor	t, ı	please d	lo n	ot he	sitate	e to (	call	(613	3-72	7-56	<del>3</del> 2)

Report Comments:	
APPROVAL:	
	Nadine Pinsonneault
	Team Leader, Inorganics

All analysis is completed in Ottawa, Ontario (unless otherwise indicated).

Exova Ottawa is accredited by CALA, Canadian Association for Laboratory Accreditation to ISO/IEC 17025 for tests which appear on our CALA scope of accreditation. It can be found at http://www.cala.ca/scopes/2602.pdf.

Exova (Ottawa) is certified and accredited for specific parameters by OMAFRA, Ontario Ministry of Agriculture, Food and Rural Affairs (for farm soils). Licensed by Ontario MOE for specific tests in drinking water.

Exova (Mississauga) is accredited for specific parameters by SCC, Standards Council of Canada (to ISO 17025)

Please note: Field data, where presented on the report, has been provided by the client and is presented for informational purposes only. Guideline values listed on this report are provided for ease of use (informational purposes) only. Exova recommends consulting the official provincial or federal guideline as required.

## **Certificate of Analysis**



Client: Paterson Group

154 Colonnade Rd South

Nepean, ON

K2E 7T7

Attention: Mr. Russell Chown

PO#:

Invoice to: Paterson Group

Report Number: 1610522
Date Submitted: 2016-06-24
Date Reported: 2016-07-04
Project: PH2723
COC #: 56557

Group	Analyte	MRL	Units	Lab I.D. Sample Matrix Sample Type Sampling Date Sample I.D.  Guideline	1247195 Water 2016-06-24 128 Apple	1247196 Water 2016-06-24 139 Apple	1247197 Water 2016-06-24 140 Wilson
General Chemistry	DOC	0.5	mg/L	AO-5	1.7	2.0	1.9
	N-NO2	0.10	mg/L	MAC-1.0	<0.10	<0.10	<0.10
	N-NO3	0.10	mg/L	MAC-10.0	0.20	<0.10	2.52
	NO2 + NO3 as N	0.10	mg/L	MAC-10.0	0.20	<0.10	2.52
Nutrients	N-NH3	0.025	mg/L		<0.025	<0.025	<0.025
	Organic Nitrogen	0.08	mg/L	OG-0.15	0.23*	0.12	0.23*
	Total Kjeldahl Nitrogen	0.07	mg/L		0.23	0.12	0.23

## **Certificate of Analysis**



Client: Paterson Group

154 Colonnade Rd South

Nepean, ON

K2E 7T7

Attention: Mr. Russell Chown

PO#:

Invoice to: Paterson Group

Report Number: 1610522
Date Submitted: 2016-06-24
Date Reported: 2016-07-04
Project: PH2723
COC #: 56557

### **QC Summary**

Analyte	Blank	QC % Rec	QC Limits
Run No 310389 Analysis/Extraction Date 20	016-06-27 <b>Analyst</b> N	IP	
Method C SM4500-NO3-F			
N-NO2	<0.10 mg/L	103	80-120
N-NO3	<0.10 mg/L	97	80-120
NO2 + NO3 as N	<0.10 mg/L	98	80-120
Run No 310632 Analysis/Extraction Date 20	016-06-29 <b>Analyst</b> A	ET	
Method Exova Edmonton-SM4500-NH3-G			
N-NH3	<0.025 mg/L	99	80-120
Run No 310634 Analysis/Extraction Date 20	016-06-28 <b>Analyst</b> A	ET	
Method Exova Edmonton-ISO/TR 11905-2			
Total Kjeldahl Nitrogen	<0.07 mg/L	93	
Run No 310640 Analysis/Extraction Date 20	16-07-04 <b>Analyst</b> N	IP	
Method C SM4500-Norg-C			
Organic Nitrogen			
Run No 310666 Analysis/Extraction Date 20	016-07-04 <b>Analyst</b> A	EΤ	
Method C SM5310C			
DOC	<0.5 mg/L	104	84-116

Guideline = ODWSOG

\* = Guideline Exceedence

All analysis completed in Ottawa, Ontario (unless otherwise indicated by \*\* which indicates analysis was completed in Mississauga, Ontario).

Results relate only to the parameters tested on the samples submitted.

Methods references and/or additional QA/QC information available on request.



## **Environment Testing**

Client: Paterson Group

154 Colonnade Rd. South

Nepean, ON K2E 7T7

Attention: Mr. Kirby Magee-Dittburner

PO#:

Invoice to: Paterson Group Page 1 of 8

Report Number: 1968225

Date Submitted: 2021-12-07

Date Reported: 2021-12-21

Project: PH4398

COC #: 883921

#### **Dear Kirby Magee-Dittburner:**

Please find attached the analytical results for your samples. If you have any questions regarding this report, please do not hesitate to call (613-727-5692
---

Report Comments:

APPROVAL:	
	Long Qu, Organics Supervisor

All analysis is completed at Eurofins Environment Testing Canada Inc. (Ottawa, Ontario) unless otherwise indicated.

Eurofins Environment Testing Canada Inc. (Ottawa, Ontario) is accredited by CALA, Canadian Association for Laboratory Accreditation to ISO/IEC 17025 for tests which appear on the scope of accreditation. The scope is available at: http://www.cala.ca/scopes/2602.pdf.

Eurofins Environment Testing Canada Inc. (Ottawa, Ontario) is licensed by the Ontario Ministry of the Environment, Conservation, and Parks (MECP) for specific tests in drinking water (license #2318). A copy of the license is available upon request.

Eurofins Environment Testing Canada Inc. (Ottawa, Ontario) is accredited by the Ontario Ministry of Agriculture, Food, and Rural Affairs for specific tests in agricultural soils.

Please note: Field data, where presented on the report, has been provided by the client and is presented for informational purposes only. Guideline values listed on this report are provided for ease of use (informational purposes) only. Eurofins recommends consulting the official provincial or federal guideline as required. Unless otherwise stated, measurement uncertainty is not taken into account when determining guideline or regulatory exceedances.



**Environment Testing** 

Client: Paterson Group

154 Colonnade Rd. South

Nepean, ON K2E 7T7

Attention: Mr. Kirby Magee-Dittburner

PO#:

Invoice to: Paterson Group

Report Number: 1968225

Date Submitted: 2021-12-07

Date Reported: 2021-12-21

Project: PH4398

COC #: 883921

				Lab I.D. Sample Matrix Sample Type Sampling Date Sample I.D.	1600428 GW 2021-12-07 TW1
Group	Analyte	MRL	Units	Guideline	
Metals	Ag	0.0001	mg/L		<0.0001
	As	0.001	mg/L		<0.001
	В	0.01	mg/L		0.15
	Ва	0.01	mg/L		0.21
	Be	0.0005	mg/L		<0.0005
	Cd	0.0001	mg/L		<0.0001
	Со	0.0002	mg/L		0.0002
	Cr	0.001	mg/L		<0.001
	Cr(VI)	0.01	mg/L		<0.01
	Cu	0.001	mg/L		0.002
	Hg	0.0001	mg/L		<0.0001
	Мо	0.005	mg/L		<0.005
	Na	2	mg/L		27
	Ni	0.005	mg/L		<0.005
	Pb	0.001	mg/L		<0.001
	Sb	0.0005	mg/L		<0.0005
	Se	0.001	mg/L		<0.001
	TI	0.0001	mg/L		<0.0001
	U	0.001	mg/L		0.002
	V	0.001	mg/L		<0.001
	Zn	0.01	mg/L		<0.01
PAH	1+2-methylnaphthalene	0.1	ug/L		<0.1
	1-methylnaphthalene	0.1	ug/L		<0.1
	2-methylnaphthalene	0.1	ug/L		<0.1
	Acenaphthene	0.1	ug/L		<0.1

Guideline =

\* = Guideline Exceedence

Results relate only to the parameters tested on the samples submitted. Methods references and/or additional QA/QC information available on request.



## **Environment Testing**

Client: Paterson Group

154 Colonnade Rd. South

Nepean, ON K2E 7T7

Attention: Mr. Kirby Magee-Dittburner

PO#:

Invoice to: Paterson Group

Report Number: 1968225

Date Submitted: 2021-12-07

Date Reported: 2021-12-21

Project: PH4398

COC #: 883921

				Lab I.D. Sample Matrix Sample Type Sampling Date Sample I.D.	1600428 GW 2021-12-07 TW1
Group	Analyte	MRL	Units	Guideline	
PAH	Acenaphthylene	0.1	ug/L		<0.1
	Anthracene	0.1	ug/L		<0.1
	Benzo(a)anthracene	0.1	ug/L		<0.1
	Benzo(a)pyrene	0.01	ug/L		<0.01
	Benzo(b)fluoranthene	0.05	ug/L		<0.05
	Benzo(g,h,i)perylene	0.1	ug/L		<0.1
	Benzo(k)fluoranthene	0.05	ug/L		<0.05
	Chrysene	0.05	ug/L		<0.05
	Dibenzo(a,h)anthracene	0.1	ug/L		<0.1
	Fluoranthene	0.1	ug/L		<0.1
	Fluorene	0.1	ug/L		<0.1
	Indeno(1,2,3-c,d)pyrene	0.1	ug/L		<0.1
	Naphthalene	0.1	ug/L		<0.1
	Phenanthrene	0.1	ug/L		<0.1
	Pyrene	0.1	ug/L		<0.1
PCB Surrogate	Decachlorobiphenyl	0	%		90
PCBs	Aroclor 1016	0.1	ug/L		<0.1
	Aroclor 1242	0.1	ug/L		<0.1
	Aroclor 1248	0.1	ug/L		<0.1
	Aroclor 1254	0.1	ug/L		<0.1
	Aroclor 1260	0.1	ug/L		<0.1
	Polychlorinated Biphenyls (PCBs)	0.1	ug/L		<0.1
VOCs Surrogates	Toluene-d8	0	%		100
Volatiles	Benzene	0.5	ug/L		<0.5
	Ethylbenzene	0.5	ug/L		<0.5

#### Guideline =

Results relate only to the parameters tested on the samples submitted. Methods references and/or additional QA/QC information available on request.

<sup>\* =</sup> Guideline Exceedence



**Environment Testing** 

Client: Paterson Group

154 Colonnade Rd. South

Nepean, ON K2E 7T7

Attention: Mr. Kirby Magee-Dittburner

PO#:

Invoice to: Paterson Group

Report Number: 1968225

Date Submitted: 2021-12-07

Date Reported: 2021-12-21

Project: PH4398

COC #: 883921

				Lab I.D. Sample Matrix Sample Type Sampling Date Sample I.D.	1600428 GW 2021-12-07 TW1
Group	Analyte	MRL	Units	Guideline	
Volatiles	m/p-xylene	0.4	ug/L		<0.4
	o-xylene	0.4	ug/L		<0.4
	Toluene	0.5	ug/L		<0.5
	Xylene; total	0.5	ug/L		<0.5

Guideline = \* = Guideline Exceedence

Results relate only to the parameters tested on the samples submitted. Methods references and/or additional QA/QC information available on request.



**Environment Testing** 

Client: Paterson Group

154 Colonnade Rd. South

Nepean, ON K2E 7T7

Attention: Mr. Kirby Magee-Dittburner

PO#:

Invoice to: Paterson Group

Report Number: 1968225

Date Submitted: 2021-12-07

Date Reported: 2021-12-21

Project: PH4398

COC #: 883921

### **QC Summary**

Analyte	Blank	QC % Rec	QC Limits
Run No 413207 Analysis/Extraction Date 20 Method P 8270	)21-12-10 <b>A</b> na	ilyst CM	
Methlynaphthalene, 1-	<0.1 ug/L	100	50-140
Methlynaphthalene, 2-	<0.1 ug/L	100	50-140
Acenaphthene	<0.1 ug/L	102	50-140
Acenaphthylene	<0.1 ug/L	100	50-140
Anthracene	<0.1 ug/L	100	50-140
Benz[a]anthracene	<0.1 ug/L	84	50-140
Benzo[a]pyrene	<0.01 ug/L	95	50-140
Benzo[b]fluoranthene	<0.05 ug/L	99	50-140
Benzo[ghi]perylene	<0.1 ug/L	100	50-140
Benzo[k]fluoranthene	<0.05 ug/L	104	50-140
Chrysene	<0.05 ug/L	111	50-140
Dibenz[a h]anthracene	<0.1 ug/L	82	50-140
Fluoranthene	<0.1 ug/L	94	50-140
Fluorene	<0.1 ug/L	96	50-140
Indeno[1 2 3-cd]pyrene	<0.1 ug/L	92	50-140
Naphthalene	<0.1 ug/L	104	50-140

#### Guideline =

Results relate only to the parameters tested on the samples submitted. Methods references and/or additional QA/QC information available on request.

<sup>\* =</sup> Guideline Exceedence



## **Environment Testing**

Client: Paterson Group

154 Colonnade Rd. South

Nepean, ON K2E 7T7

Attention: Mr. Kirby Magee-Dittburner

PO#:

Invoice to: Paterson Group

 Report Number:
 1968225

 Date Submitted:
 2021-12-07

 Date Reported:
 2021-12-21

 Project:
 PH4398

 COC #:
 883921

### **QC Summary**

Analyte	Blank	QC % Rec	QC Limits
Phenanthrene	<0.1 ug/L	102	50-140
Pyrene	<0.1 ug/L	94	50-140
Run No 413771 Analysis/Extraction Date 20 Method EPA 200.8	)21-12-09 <b>Ana</b>	ilyst SD	
Silver	<0.0001 mg/L	114	80-120
Arsenic	<0.001 mg/L	102	80-120
Boron (total)	<0.01 mg/L	113	80-120
Barium	<0.01 mg/L	101	80-120
Beryllium	<0.0005 mg/L	116	80-120
Cadmium	<0.0001 mg/L	107	80-120
Cobalt	<0.0002 mg/L	106	80-120
Chromium Total	<0.001 mg/L	106	80-120
Copper	<0.001 mg/L	111	80-120
Mercury	<0.0001 mg/L	90	80-120
Molybdenum	<0.005 mg/L	100	80-120
Nickel	<0.005 mg/L	110	80-120
Lead	<0.001 mg/L	103	80-120
Antimony	<0.0005 mg/L	79	80-120

#### Guideline =

Results relate only to the parameters tested on the samples submitted. Methods references and/or additional QA/QC information available on request.

<sup>\* =</sup> Guideline Exceedence



**Environment Testing** 

Client: Paterson Group

154 Colonnade Rd. South

Nepean, ON K2E 7T7

Attention: Mr. Kirby Magee-Dittburner

PO#:

Invoice to: Paterson Group

Report Number: 1968225

Date Submitted: 2021-12-07

Date Reported: 2021-12-21

Project: PH4398

COC #: 883921

### **QC Summary**

Ai	nalyte	Blank	Q( % R		QC Limits
Selenium		<0.001 mg/L	108	3	80-120
Thallium		<0.0001 mg/L	102	2	80-120
Uranium		<0.001 mg/L	98		80-120
Vanadium		<0.001 mg/L	104	ļ	80-120
Zinc		<0.01 mg/L	114	ļ	80-120
Run No 413825 Method EPA 8260	Analysis/Extraction Date 20	)21-12-10 <b>A</b> n	alyst YH		
Benzene		<0.5 ug/L	88		60-130
Ethylbenzene		<0.5 ug/L	82		60-130
m/p-xylene		<0.4 ug/L	84		60-130
o-xylene		<0.4 ug/L	91		60-130
Toluene		<0.5 ug/L	88		60-130
Run No 413834 Method EPA 8260	Analysis/Extraction Date 20	)21-12-10 <b>A</b> n	alyst YH		
Xylene Mixture					
Run No 413856 Method M SM3120B-3	)21-12-10 <b>A</b> n	alyst ZS			
Sodium		<2 mg/L	103	3	82-118

#### Guideline = \* = Guideline Exceedence

Results relate only to the parameters tested on the samples submitted. Methods references and/or additional QA/QC information available on request.



**Environment Testing** 

Client: Paterson Group

154 Colonnade Rd. South

Nepean, ON K2E 7T7

Attention: Mr. Kirby Magee-Dittburner

PO#:

Invoice to: Paterson Group

Report Number: 1968225

Date Submitted: 2021-12-07

Date Reported: 2021-12-21

Project: PH4398

COC #: 883921

### **QC Summary**

Analyte	Blank	QC % Rec	QC Limits
Run No 413883 Analysis/Extraction Date 20 Method SM 3500-Cr B	)21-12-10 <b>A</b> na	llyst SKH	
Chromium VI	<0.01 mg/L	94	80-120
Run No 413950 Analysis/Extraction Date 20 Method EPA 8081B	)21-12-10 <b>A</b> na	llyst RG	
Aroclor 1016	<0.1 ug/L	120	
Aroclor 1242	<0.1 ug/L	120	60-140
Aroclor 1248	<0.1 ug/L	120	60-140
Aroclor 1254	<0.1 ug/L	120	60-140
Aroclor 1260	<0.1 ug/L	120	60-140
Polychlorinated Biphenyls	<0.1 ug/L	120	60-140
Run No 413968 Analysis/Extraction Date 20 Method P 8270	)21-12-13 <b>A</b> na	llyst C M	
1+2-methylnaphthalene			

Guideline = \* = Guideline Exceedence

Results relate only to the parameters tested on the samples submitted. Methods references and/or additional QA/QC information available on request.

# ANALYTICAL REPORT

Eurofins Lancaster Laboratories Env, LLC 2425 New Holland Pike Lancaster, PA 17601 Tel: (717)656-2300

Laboratory Job ID: 410-66404-1 Client Project/Site: 1968225-PH4398

or:

Eurofins Environment Testing Canada 146 Colonnade Road, No. 8 Ottawa, Ontario K2E 7Y1

Attn: Rebecca Koshy

Marrissa Williams

Authorized for release by: 12/15/2021 5:59:21 PM

Marrissa Williams, Project Manager (717)556-7246

Marrissa.Williams@eurofinset.com

·····LINKS ······

Review your project results through

Total Access

**Have a Question?** 



Visit us at: www.eurofinsus.com/Env The test results in this report meet all 2003 NELAC, 2009 TNI, and 2016 TNI requirements for accredited parameters, exceptions are noted in this report. This report may not be reproduced except in full, and with written approval from the laboratory. For questions please contact the Project Manager at the e-mail address or telephone number listed on this page.

This report has been electronically signed and authorized by the signatory. Electronic signature is intended to be the legally binding equivalent of a traditionally handwritten signature.

Results relate only to the items tested and the sample(s) as received by the laboratory.

2

3

4

5

7

8

9

Analytical test results meet all requirements of the associated regulatory program (e.g., NELAC (TNI), DoD, and ISO 17025) unless otherwise noted under the individual analysis. Data qualifiers are applied to note exceptions. Noncompliant quality control (QC) is further explained in narrative comments.

- QC results that exceed the upper limits and are associated with non-detect samples are qualified but further narration is not required since the bias is high and does not change a non-detect result. Further narration is also not required with QC blank detection when the associated sample concentration is non-detect or more than ten times the level in the blank.
- · Matrix QC may not be reported if insufficient sample or site-specific QC samples were not submitted. In these situations, to demonstrate precision and accuracy at a batch level, a LCS/LCSD is performed, unless otherwise specified in the method.
- Surrogate and/or isotope dilution analyte recoveries (if applicable) which are outside of the QC window are confirmed unless attributed to a dilution or otherwise noted in the narrative.
   Regulated compliance samples (e.g. SDWA, NPDES) must comply with the associated agency requirements/permits.

Measurement uncertainty values, as applicable, are available upon request.

Test results relate only to the sample tested. Clients should be aware that a critical step in a chemical or microbiological analysis is the collection of the sample. Unless the sample analyzed is truly representative of the bulk of material involved, the test results will be meaningless. If you have questions regarding the proper techniques of collecting samples, please contact us. We cannot be held responsible for sample integrity, however, unless sampling has been performed by a member of our staff. Times are local to the area of activity. Parameters listed in the 40 CFR Part 136 Table II as "analyze immediately" and tested in the laboratory are not performed within 15 minutes of collection.

This report shall not be reproduced except in full, without the written approval of the laboratory.

WARRANTY AND LIMITS OF LIABILITY - In accepting analytical work, we warrant the accuracy of test results for the sample as submitted. The foregoing express warranty is exclusive and is given in lieu of all other warranties, expressed or implied, except as otherwise agreed. We disclaim any other warranties, expressed or implied, including a warranty of fitness for particular purpose and warranty of merchantability. In no event shall Eurofins Lancaster Laboratories Environmental, LLC be liable for indirect, special, consequential, or incidental damages including, but not limited to, damages for loss of profit or goodwill regardless of (A) the negligence (either sole or concurrent) of Eurofins Lancaster Laboratories Environmental and (B) whether Eurofins Lancaster Laboratories Environmental has been informed of the possibility of such damages. We accept no legal responsibility for the purposes for which the client uses the test results. Except as otherwise agreed, no purchase order or other order for work shall be accepted by Eurofins Lancaster Laboratories Environmental which includes any conditions that vary from the Standard Terms and Conditions, and Eurofins Lancaster Laboratories Environmental hereby objects to any conflicting terms contained in any acceptance or order submitted by client.

Marrissa Williams

Marrissa Williams Project Manager 12/15/2021 5:59:21 PM

4

6

9

10

11

### **Case Narrative**

Client: Eurofins Environment Testing Canada

Project/Site: 1968225-PH4398

Job ID: 410-66404-1

Laboratory: Eurofins Lancaster Laboratories Env, LLC

Narrative

Job Narrative 410-66404-1

#### Receipt

The sample was received on 12/10/2021 9:56 AM. Unless otherwise noted below, the sample arrived in good condition, and, where required, properly preserved and on ice. The temperature of the cooler at receipt time was 11.6°C

### **Receipt Exceptions**

The following sample was received at the laboratory outside the required temperature criteria: 1600428-TW1 (410-66404-1). The client was contacted regarding this issue, and the laboratory was instructed to proceed with analysis.

#### Dioxin

Method 1613B: Any peak area that is the result of interferences from poly-chlorinated diphenyl ethers observed in the sample has been removed from the calculated results prior to reporting the data for totals. 1600428-TW1 (410-66404-1)

No additional analytical or quality issues were noted, other than those described above or in the Definitions/ Glossary page.

Job ID: 410-66404-1

2

3

4

F

6

7

8

IU

11

# **Sample Summary**

Client: Eurofins Environment Testing Canada Project/Site: 1968225-PH4398

Job ID: 410-66404-1

Lab Sample ID Client Sample ID		Matrix	Collected	Received
410-66404-1	1600428-TW1	Water	12/07/21 00:00	12/10/21 09:56

## **Client Sample Results**

Client: Eurofins Environment Testing Canada

Project/Site: 1968225-PH4398

Client Sample ID: 1600428-TW1

Date Collected: 12/07/21 00:00 Date Received: 12/10/21 09:56

**Total PCDD/PCDF** 

Lab Sample ID: 410-66404-1

Matrix: Water

Analyte	Result	Qualifier	RL	EDL	Unit	D	Prepared	Analyzed	Dil Fac
1,2,3,4,6,7,8-HpCDD	ND	cn	27	3.3	pg/L		12/13/21 16:35	12/14/21 13:50	1
1,2,3,4,6,7,8-HpCDF	ND	cn	27	0.068	pg/L		12/13/21 16:35	12/14/21 13:50	1
1,2,3,4,7,8-HxCDD	ND	cn	27	0.12	pg/L		12/13/21 16:35	12/14/21 13:50	1
1,2,3,4,7,8-HxCDF	ND	cn	27	0.69	pg/L		12/13/21 16:35	12/14/21 13:50	1
1,2,3,4,7,8,9-HpCDF	0.31	J I cn	27	0.096	pg/L		12/13/21 16:35	12/14/21 13:50	1
1,2,3,6,7,8-HxCDD	ND	cn	27	0.12	pg/L		12/13/21 16:35	12/14/21 13:50	1
1,2,3,6,7,8-HxCDF	ND	cn	27	0.70	pg/L		12/13/21 16:35	12/14/21 13:50	1
1,2,3,7,8-PeCDD	ND	cn	27	0.19	pg/L		12/13/21 16:35	12/14/21 13:50	1
1,2,3,7,8-PeCDF	ND	cn	27	0.14	pg/L		12/13/21 16:35	12/14/21 13:50	1
1,2,3,7,8,9-HxCDD	ND	cn	27	0.12	pg/L		12/13/21 16:35	12/14/21 13:50	1
1,2,3,7,8,9-HxCDF	ND	cn	27	0.85	pg/L		12/13/21 16:35	12/14/21 13:50	1
2,3,4,6,7,8-HxCDF	ND	cn	27	0.69	pg/L		12/13/21 16:35	12/14/21 13:50	1
2,3,4,7,8-PeCDF	ND	cn	27	0.11	pg/L		12/13/21 16:35	12/14/21 13:50	1
2,3,7,8-TCDD	ND	cn	4.3	0.20	pg/L		12/13/21 16:35	12/14/21 13:50	1
2,3,7,8-TCDF	ND	cn	5.4	0.14	pg/L		12/13/21 16:35	12/14/21 13:50	1
OCDD	0.75	J I cn	120	0.17	pg/L		12/13/21 16:35	12/14/21 13:50	1
OCDF	ND	cn	54	0.15	pg/L		12/13/21 16:35	12/14/21 13:50	1
Total HpCDD	ND	cn	27	3.3	pg/L		12/13/21 16:35	12/14/21 13:50	1
Total HpCDF	0.31	JIB cn	27	0.082	pg/L		12/13/21 16:35	12/14/21 13:50	1
Total HxCDD	0.61	J I B cn	27	0.12	pg/L		12/13/21 16:35	12/14/21 13:50	1
Total HxCDF	ND	cn	27	0.85	pg/L		12/13/21 16:35	12/14/21 13:50	1
Total PeCDD	ND	cn	27	0.19	pg/L		12/13/21 16:35	12/14/21 13:50	1
Total PeCDF	0.89	JIB cn	27	0.12	pg/L		12/13/21 16:35	12/14/21 13:50	1
Total TCDD	ND	cn	5.4	0.20	pg/L		12/13/21 16:35	12/14/21 13:50	1
Total TCDF	0.60	JIcn	5.4	0.14	pg/L		12/13/21 16:35	12/14/21 13:50	1
Total PCDD	1.4	JIB cn	5.4	0.79	pg/L		12/13/21 16:35	12/14/21 13:50	1
Total PCDF	1.8	J I B cn	5.4	0.27	pg/L		12/13/21 16:35	12/14/21 13:50	1

				1.0			
Isotope Dilution	%Recovery	Qualifier	Limits		Prepared	Analyzed	Dil Fac
13C-1,2,3,4,6,7,8-HpCDD	81	cn	23 - 140		12/13/21 16:35	12/14/21 13:50	1
13C-1,2,3,4,6,7,8-HpCDF	94	cn	28 - 143		12/13/21 16:35	12/14/21 13:50	1
13C-1,2,3,4,7,8-HxCDD	84	cn	32 - 141		12/13/21 16:35	12/14/21 13:50	1
13C-1,2,3,4,7,8-HxCDF	92	cn	26 - 152		12/13/21 16:35	12/14/21 13:50	1
13C-1,2,3,4,7,8,9-HpCDF	92	cn	26 - 138		12/13/21 16:35	12/14/21 13:50	1
13C-1,2,3,6,7,8-HxCDD	86	cn	28 - 130		12/13/21 16:35	12/14/21 13:50	1
13C-1,2,3,6,7,8-HxCDF	93	cn	26 - 123		12/13/21 16:35	12/14/21 13:50	1
13C-1,2,3,7,8-PeCDD	61	cn	25 - 181		12/13/21 16:35	12/14/21 13:50	1
13C-1,2,3,7,8-PeCDF	65	cn	24 - 185		12/13/21 16:35	12/14/21 13:50	1
13C-1,2,3,7,8,9-HxCDD	82	cn	28 - 130		12/13/21 16:35	12/14/21 13:50	1
13C-1,2,3,7,8,9-HxCDF	85	cn	29 - 147		12/13/21 16:35	12/14/21 13:50	1
13C-2,3,4,6,7,8-HxCDF	85	cn	28 - 136		12/13/21 16:35	12/14/21 13:50	1
13C-2,3,4,7,8-PeCDF	66	cn	21 - 178		12/13/21 16:35	12/14/21 13:50	1
13C-2,3,7,8-TCDD	70	cn	25 - 164		12/13/21 16:35	12/14/21 13:50	1
13C-2,3,7,8-TCDF	70	cn	24 - 169		12/13/21 16:35	12/14/21 13:50	1
13C-OCDD	87	cn	17 - 157		12/13/21 16:35	12/14/21 13:50	1
13C-OCDF	89	cn	17 - 157		12/13/21 16:35	12/14/21 13:50	1

5.4

0.53 pg/L

3.2 JIB cn

Eurofins Lancaster Laboratories Env, LLC

12/15/2021

12/13/21 16:35 12/14/21 13:50

3

4

6

8

10

11

Job ID: 410-66404-1

Client: Eurofins Environment Testing Canada Project/Site: 1968225-PH4398

### Client Sample ID: 1600428-TW1

### Lab Sample ID: 410-66404-1

-						WHO 2 ND =			
Analyte	Result	Qualifier	RL	EDL	Unit	TEF	TEQ	Method	
1,2,3,4,6,7,8-HpCDD	ND	cn	27	3.3	pg/L	0.01	0.00	1613B	
1,2,3,4,6,7,8-HpCDF	ND	cn	27	0.068	pg/L	0.01	0.00	1613B	
1,2,3,4,7,8-HxCDD	ND	cn	27	0.12	pg/L	0.1	0.00	1613B	
1,2,3,4,7,8-HxCDF	ND	cn	27	0.69	pg/L	0.1	0.00	1613B	
1,2,3,4,7,8,9-HpCDF	0.31	J I cn	27	0.096	pg/L	0.01	0.0031	1613B	
1,2,3,6,7,8-HxCDD	ND	cn	27	0.12	pg/L	0.1	0.00	1613B	
1,2,3,6,7,8-HxCDF	ND	cn	27	0.70	pg/L	0.1	0.00	1613B	
1,2,3,7,8-PeCDD	ND	cn	27		pg/L	1	0.00	1613B	
1,2,3,7,8-PeCDF	ND	cn	27	0.14	pg/L	0.03	0.00	1613B	
1,2,3,7,8,9-HxCDD	ND	cn	27	0.12	pg/L	0.1	0.00	1613B	
1,2,3,7,8,9-HxCDF	ND	cn	27		pg/L	0.1	0.00	1613B	
2,3,4,6,7,8-HxCDF	ND	cn	27	0.69	pg/L	0.1	0.00	1613B	
2,3,4,7,8-PeCDF	ND	cn	27		pg/L	0.3	0.00	1613B	
2,3,7,8-TCDD	ND	cn	4.3		pg/L	1	0.00	1613B	
2,3,7,8-TCDF	ND	cn	5.4		pg/L	0.1	0.00	1613B	
OCDD	0.75	JIcn	120		pg/L	0.0003	0.00023	1613B	
OCDF	ND	cn	54	0.15	pg/L	0.0003	0.00	1613B	
						WHO 2	2005		
						ND =	: 0		

Analyte	Result	Qualifier	NONE	NONE	Unit	TEF	TEQ	Method	
Total Toxic Dioxins and Furans					pg/L		0.0033	TEQ	
_									

#### **TEF Reference:**

WHO 2005 = World Health Organization (WHO) 2005 TEF, Dioxins, Furans and PCB Congeners

Client: Eurofins Environment Testing Canada

Project/Site: 1968225-PH4398

Job ID: 410-66404-1

## Method: 1613B - 2,3,7,8-TCDD Only (Drinking Waters)

Lab Sample ID: MB 410-204823/1-A

**Matrix: Water** 

**Analysis Batch: 205076** 

Client Sample ID: Method Blank Prep Type: Total/NA

**Prep Batch: 204823** 

Analysis Baton. 200070	МВ	МВ						Trep Batem. 204020		
Analyte	Result	Qualifier	RL	EDL	Unit	D	Prepared	Analyzed	Dil Fac	
1,2,3,4,6,7,8-HpCDD	ND		25	0.80	pg/L		12/13/21 16:35	12/14/21 13:01	1	
1,2,3,4,6,7,8-HpCDF	0.563	JI	25	0.079	pg/L		12/13/21 16:35	12/14/21 13:01	1	
1,2,3,4,7,8-HxCDD	ND		25	0.14	pg/L		12/13/21 16:35	12/14/21 13:01	1	
1,2,3,4,7,8-HxCDF	ND		25	0.47	pg/L		12/13/21 16:35	12/14/21 13:01	1	
1,2,3,4,7,8,9-HpCDF	ND		25	0.11	pg/L		12/13/21 16:35	12/14/21 13:01	1	
1,2,3,6,7,8-HxCDD	ND		25	0.14	pg/L		12/13/21 16:35	12/14/21 13:01	1	
1,2,3,6,7,8-HxCDF	2.57	JI	25	0.43	pg/L		12/13/21 16:35	12/14/21 13:01	1	
1,2,3,7,8-PeCDD	0.623	JI	25	0.21	pg/L		12/13/21 16:35	12/14/21 13:01	1	
1,2,3,7,8-PeCDF	ND		25	0.15	pg/L		12/13/21 16:35	12/14/21 13:01	1	
1,2,3,7,8,9-HxCDD	ND		25	0.15	pg/L		12/13/21 16:35	12/14/21 13:01	1	
1,2,3,7,8,9-HxCDF	ND		25	0.58	pg/L		12/13/21 16:35	12/14/21 13:01	1	
2,3,4,6,7,8-HxCDF	ND		25	0.47	pg/L		12/13/21 16:35	12/14/21 13:01	1	
2,3,4,7,8-PeCDF	ND		25	0.13	pg/L		12/13/21 16:35	12/14/21 13:01	1	
2,3,7,8-TCDD	ND		4.0	0.22	pg/L		12/13/21 16:35	12/14/21 13:01	1	
2,3,7,8-TCDF	ND		5.0	0.18	pg/L		12/13/21 16:35	12/14/21 13:01	1	
OCDD	ND		110	0.19	pg/L		12/13/21 16:35	12/14/21 13:01	1	
OCDF	ND		50	0.16	pg/L		12/13/21 16:35	12/14/21 13:01	1	
Total HpCDD	ND		25	0.80	pg/L		12/13/21 16:35	12/14/21 13:01	1	
Total HpCDF	0.563	JI	25	0.094	pg/L		12/13/21 16:35	12/14/21 13:01	1	
Total HxCDD	1.28	JI	25	0.14	pg/L		12/13/21 16:35	12/14/21 13:01	1	
Total HxCDF	2.57	JI	25	0.49	pg/L		12/13/21 16:35	12/14/21 13:01	1	
Total PeCDD	0.623	JI	25	0.21	pg/L		12/13/21 16:35	12/14/21 13:01	1	
Total PeCDF	1.19	JI	25	0.14	pg/L		12/13/21 16:35	12/14/21 13:01	1	
Total TCDD	ND		5.0	0.22	pg/L		12/13/21 16:35	12/14/21 13:01	1	
Total TCDF	ND		5.0	0.18	pg/L		12/13/21 16:35	12/14/21 13:01	1	
Total PCDD	1.90	JI	5.0	0.31	pg/L		12/13/21 16:35	12/14/21 13:01	1	
Total PCDF	4.32	JI	5.0	0.21	pg/L		12/13/21 16:35	12/14/21 13:01	1	
Total PCDD/PCDF	6.22	1	5.0	0.26	pg/L		12/13/21 16:35	12/14/21 13:01	1	
	MB	MB								

	MB	MB				
Isotope Dilution	%Recovery	Qualifier	Limits	Prepared	Analyzed	Dil Fac
13C-1,2,3,4,6,7,8-HpCDD	73		23 - 140	12/13/21 16:35	12/14/21 13:01	1
13C-1,2,3,4,6,7,8-HpCDF	86		28 - 143	12/13/21 16:35	12/14/21 13:01	1
13C-1,2,3,4,7,8-HxCDD	72		32 - 141	12/13/21 16:35	12/14/21 13:01	1
13C-1,2,3,4,7,8-HxCDF	79		26 - 152	12/13/21 16:35	12/14/21 13:01	1
13C-1,2,3,4,7,8,9-HpCDF	81		26 - 138	12/13/21 16:35	12/14/21 13:01	1
13C-1,2,3,6,7,8-HxCDD	77		28 - 130	12/13/21 16:35	12/14/21 13:01	1
13C-1,2,3,6,7,8-HxCDF	87		26 - 123	12/13/21 16:35	12/14/21 13:01	1
13C-1,2,3,7,8-PeCDD	54		25 - 181	12/13/21 16:35	12/14/21 13:01	1
13C-1,2,3,7,8-PeCDF	60		24 - 185	12/13/21 16:35	12/14/21 13:01	1
13C-1,2,3,7,8,9-HxCDD	70		28 - 130	12/13/21 16:35	12/14/21 13:01	1
13C-1,2,3,7,8,9-HxCDF	74		29 - 147	12/13/21 16:35	12/14/21 13:01	1
13C-2,3,4,6,7,8-HxCDF	73		28 - 136	12/13/21 16:35	12/14/21 13:01	1
13C-2,3,4,7,8-PeCDF	57		21 - 178	12/13/21 16:35	12/14/21 13:01	1
13C-2,3,7,8-TCDD	65		25 - 164	12/13/21 16:35	12/14/21 13:01	1
13C-2,3,7,8-TCDF	59		24 - 169	12/13/21 16:35	12/14/21 13:01	1
13C-OCDD	79		17 - 157	12/13/21 16:35	12/14/21 13:01	1
13C-OCDF	83		17 - 157	12/13/21 16:35	12/14/21 13:01	1

Eurofins Lancaster Laboratories Env, LLC

4

6

8

10

11

12

12/15/2021

## **QC Sample Results**

Client: Eurofins Environment Testing Canada

Project/Site: 1968225-PH4398

Job ID: 410-66404-1

## Method: 1613B - 2,3,7,8-TCDD Only (Drinking Waters) (Continued)

Lab Sample ID: LCS 410-204823/2-A

**Matrix: Water** 

Analysis Batch: 205076

**Client Sample ID: Lab Control Sample Prep Type: Total/NA** Prep Batch: 204823

7 mary old Batolin 2000.	Spike	LCS	LCS				%Rec.	
Analyte	Added		Qualifier	Unit	D	%Rec	Limits	
1,2,3,4,6,7,8-HpCDD	1000	970		pg/L		97	70 - 140	
1,2,3,4,6,7,8-HpCDF	1000	991		pg/L		99	82 - 122	
1,2,3,4,7,8-HxCDD	1000	1040		pg/L		104	70 - 164	
1,2,3,4,7,8-HxCDF	1000	1040		pg/L		104	72 - 134	
1,2,3,4,7,8,9-HpCDF	1000	967		pg/L		97	78 - 138	
1,2,3,6,7,8-HxCDD	1000	1020		pg/L		102	76 - 134	
1,2,3,6,7,8-HxCDF	1000	1000		pg/L		100	84 - 130	
1,2,3,7,8-PeCDD	1000	1060		pg/L		106	70 - 142	
1,2,3,7,8-PeCDF	1000	1040		pg/L		104	80 - 134	
1,2,3,7,8,9-HxCDD	1000	1070		pg/L		107	64 - 162	
1,2,3,7,8,9-HxCDF	1000	1010		pg/L		101	78 - 130	
2,3,4,6,7,8-HxCDF	1000	996		pg/L		100	70 - 156	
2,3,4,7,8-PeCDF	1000	1040		pg/L		104	68 - 160	
2,3,7,8-TCDD	200	199		pg/L		100	67 - 158	
2,3,7,8-TCDF	200	208		pg/L		104	75 - 158	
OCDD	2000	1950		pg/L		97	78 - 144	
OCDF	2000	2060		pg/L		103	63 - 170	

LCS	LCS
-----	-----

Isotope Dilution	%Recovery	Qualifier	Limits
13C-1,2,3,4,6,7,8-HpCDD	67	-	26 - 166
13C-1,2,3,4,6,7,8-HpCDF	77		21 - 158
13C-1,2,3,4,7,8-HxCDD	69		21 - 193
13C-1,2,3,4,7,8-HxCDF	75		19 - 202
13C-1,2,3,4,7,8,9-HpCDF	75		20 - 186
13C-1,2,3,6,7,8-HxCDD	74		25 - 163
13C-1,2,3,6,7,8-HxCDF	79		21 - 159
13C-1,2,3,7,8-PeCDD	53		21 - 227
13C-1,2,3,7,8-PeCDF	58		21 - 192
13C-1,2,3,7,8,9-HxCDD	66		25 - 163
13C-1,2,3,7,8,9-HxCDF	71		17 - 205
13C-2,3,4,6,7,8-HxCDF	71		22 - 176
13C-2,3,4,7,8-PeCDF	60		13 - 328
13C-2,3,7,8-TCDD	64		20 - 175
13C-2,3,7,8-TCDF	62		22 - 152
13C-OCDD	74		13 - 199
13C-OCDF	75		13 - 199

# **QC Association Summary**

Client: Eurofins Environment Testing Canada Job ID: 410-66404-1

Project/Site: 1968225-PH4398

## **Specialty Organics**

### **Prep Batch: 204823**

Lab Sample ID	Client Sample ID	Prep Type	Matrix	Method	Prep Batch
410-66404-1	1600428-TW1	Total/NA	Water	1613B	
MB 410-204823/1-A	Method Blank	Total/NA	Water	1613B	
LCS 410-204823/2-A	Lab Control Sample	Total/NA	Water	1613B	

### **Analysis Batch: 205076**

Lab Sample ID 410-66404-1	Client Sample ID 1600428-TW1	Prep Type Total/NA	Matrix Water	Method 1613B	Prep Batch 204823
MB 410-204823/1-A	Method Blank	Total/NA	Water	1613B	204823
LCS 410-204823/2-A	Lab Control Sample	Total/NA	Water	1613B	204823

7: 410-66404-1

3

4

5

О

9

10

### **Lab Chronicle**

Client: Eurofins Environment Testing Canada Job ID: 410-66404-1

Project/Site: 1968225-PH4398

Client Sample ID: 1600428-TW1

Lab Sample ID: 410-66404-1 Date Collected: 12/07/21 00:00

**Matrix: Water** 

Date Received: 12/10/21 09:56

	Batch	Batch		Dilution	Batch	Prepared		
Prep Type	Туре	Method	Run	Factor	Number	or Analyzed	Analyst	Lab
Total/NA	Prep	1613B			204823	12/13/21 16:35	X5YV	ELLE
Total/NA	Analysis	1613B		1	205076	12/14/21 13:50	RGA5	ELLE

#### **Laboratory References:**

ELLE = Eurofins Lancaster Laboratories Env, LLC, 2425 New Holland Pike, Lancaster, PA 17601, TEL (717)656-2300

Client: Eurofins Environment Testing Canada

Project/Site: 1968225-PH4398

Method: 1613B - 2,3,7,8-TCDD Only (Drinking Waters)

Matrix: Water Prep Type: Total/NA

			Perce	nt Isotope	<b>Dilution Re</b>	covery (Ac	ceptance L	imits)	
		HpCDD	HpCDF	HxCDD	HxCDF	HpCDF2	HxDD	HxDF	PeCDD
Lab Sample ID	Client Sample ID	(23-140)	(28-143)	(32-141)	(26-152)	(26-138)	(28-130)	(26-123)	(25-181)
410-66404-1	1600428-TW1	81 cn	94 cn	84 cn	92 cn	92 cn	86 cn	93 cn	61 cn
MB 410-204823/1-A	Method Blank	73	86	72	79	81	77	87	54
			Perce	nt Isotope	Dilution Re	covery (Ac	ceptance L	imits)	
		PeCDF	13CHxCD	HxCF	13CHxCF	PeCF	TCDD	TCDF	OCDD
Lab Sample ID	Client Sample ID	(24-185)	(28-130)	(29-147)	(28-136)	(21-178)	(25-164)	(24-169)	(17-157)
410-66404-1	1600428-TW1	65 cn	82 cn	85 cn	85 cn	66 cn	70 cn	70 cn	87 cn
MB 410-204823/1-A	Method Blank	60	70	74	73	57	65	59	79
			Perce	nt Isotope	Dilution Re	covery (Ac	ceptance L	imits)	
		OCDF							
Lab Sample ID	Client Sample ID	(17-157)							
410-66404-1	1600428-TW1	89 cn							
MB 410-204823/1-A	Method Blank	83							

**Surrogate Legend** 

HpCDD = 13C-1,2,3,4,6,7,8-HpCDD

HpCDF = 13C-1,2,3,4,6,7,8-HpCDF

HxCDD = 13C-1,2,3,4,7,8-HxCDD

HxCDF = 13C-1,2,3,4,7,8-HxCDF

HpCDF2 = 13C-1,2,3,4,7,8,9-HpCDF

HxDD = 13C-1,2,3,6,7,8-HxCDD

HxDF = 13C-1,2,3,6,7,8-HxCDF

PeCDD = 13C-1,2,3,7,8-PeCDD

PeCDF = 13C-1,2,3,7,8-PeCDF

13CHxCD = 13C-1,2,3,7,8,9-HxCDD

HxCF = 13C-1,2,3,7,8,9-HxCDF

13CHxCF = 13C-2,3,4,6,7,8-HxCDF

PeCF = 13C-2,3,4,7,8-PeCDF

TCDD = 13C-2,3,7,8-TCDD

TCDF = 13C-2,3,7,8-TCDF

OCDD = 13C-OCDD

OCDF = 13C-OCDF

Method: 1613B - 2,3,7,8-TCDD Only (Drinking Waters)

Matrix: Water Prep Type: Total/NA

			Perce	nt isotope	Dilution Re	covery (Ac	ceptance L	imits)	
		HpCDD	HpCDF	HxCDD	HxCDF	HpCDF2	HxDD	HxDF	PeCDD
Lab Sample ID	Client Sample ID	(26-166)	(21-158)	(21-193)	(19-202)	(20-186)	(25-163)	(21-159)	(21-227)
LCS 410-204823/2-A	Lab Control Sample	67	77	69	75	75	74	79	53
			Perce	nt Isotope	Dilution Re	covery (Ac	ceptance L	imits)	
		PeCDF	13CHxCD	HxCF	13CHxCF	PeCF	TCDD	TCDF	OCDD
Lab Sample ID	Client Sample ID	(21-192)	(25-163)	(17-205)	(22-176)	(13-328)	(20-175)	(22-152)	(13-199)
LCS 410-204823/2-A	Lab Control Sample	58	66	71	71	60	64	62	74
			Perce	nt Isotope	Dilution Re	covery (Ac	ceptance L	imits)	
		OCDF							
Lab Sample ID	Client Sample ID	(13-199)							
LCS 410-204823/2-A	Lab Control Sample	<u></u>							

Eurofins Lancaster Laboratories Env, LLC

Page 11 of 17

Job ID: 410-66404-1

2

4

6

8

10

11

12

12/15/2021

## **Isotope Dilution Summary**

Client: Eurofins Environment Testing Canada

Project/Site: 1968225-PH4398

HpCDF = 13C-1,2,3,4,6,7,8-HpCDF

HxCDD = 13C-1,2,3,4,7,8-HxCDD

HxCDF = 13C-1,2,3,4,7,8-HxCDF

HpCDF2 = 13C-1,2,3,4,7,8,9-HpCDF

HxDD = 13C-1,2,3,6,7,8-HxCDD

HxDF = 13C-1,2,3,6,7,8-HxCDF

PeCDD = 13C-1,2,3,7,8-PeCDD

PeCDF = 13C-1,2,3,7,8-PeCDF

13CHxCD = 13C-1,2,3,7,8,9-HxCDD

HxCF = 13C-1,2,3,7,8,9-HxCDF

13CHxCF = 13C-2,3,4,6,7,8-HxCDF

PeCF = 13C-2,3,4,7,8-PeCDF

TCDD = 13C-2,3,7,8-TCDD

TCDF = 13C-2,3,7,8-TCDF

OCDD = 13C-OCDD

OCDF = 13C-OCDF

Job ID: 410-66404-1

3

4

5

6

10

11

# **Accreditation/Certification Summary**

Client: Eurofins Environment Testing Canada

Project/Site: 1968225-PH4398

Job ID: 410-66404-1

### **Laboratory: Eurofins Lancaster Laboratories Env, LLC**

All accreditations/certifications held by this laboratory are listed. Not all accreditations/certifications are applicable to this report.

Authority	Program	Identification Number	Expiration Date
A2LA	Dept. of Defense ELAP	1.01	11-30-22
A2LA	ISO/IEC 17025	0001.01	11-30-22
Alaska	State	PA00009	06-30-22
Alaska (UST)	State	17-027	02-28-22
Arizona	State	AZ0780	03-12-22
Arkansas DEQ	State	88-0660	08-10-22
California	State	2792	02-02-22
Colorado	State	PA00009	06-30-22
Connecticut	State	PH-0746	06-30-23
DE Haz. Subst. Cleanup Act (HSCA)	State	019-006 (PA cert)	01-31-22
Delaware (DW)	State	N/A	02-01-22
Florida	NELAP	E87997	06-30-22
Georgia (DW)	State	C048	01-31-22
Hawaii	State	N/A	01-31-22
Illinois	NELAP	200027	01-31-23
lowa	State	361	03-02-22
Kansas	NELAP	E-10151	10-31-22
Kentucky (DW)	State	KY90088	01-01-22
Kentucky (UST)	State	1.01	11-30-22
Kentucky (WW)	State	KY90088	12-31-21
Louisiana	NELAP	02055	06-30-22
Maine	State	2019012	03-12-22
Maryland	State	100	06-30-22
Massachusetts	State	M-PA009	06-30-22
	State	9930	01-31-22
Michigan Minnesota	NELAP	042-999-487	12-31-22
Missouri	State	450	01-31-25
Montana (DW)	State	0098 NE OS 33 47	01-01-22
Nebraska	State	NE-OS-32-17	01-31-22
New Hampshire	NELAD	2730	01-10-22
New Jersey	NELAP NELAP	PA011	06-30-22 04-01-22
New York		10670	
North Carolina (DW)	State	42705	07-31-22
North Carolina (WW/SW)	State	521 B. 225	12-31-21
North Dakota	State	R-205	01-31-22
Oklahoma	NELAP	R-205	08-31-22
Oregon	NELAP	PA200001	09-11-22
PALA	Canada	1978	09-16-24
Pennsylvania	NELAP	36-00037	01-31-22
Rhode Island	State	LAO00338	01-31-22
South Carolina	State	89002002	01-31-22
Tennessee	State	02838	01-31-22
Texas	NELAP	T104704194-21-40	08-31-22
Utah	NELAP	PA000092019-16	03-01-22
Vermont	State	VT - 36037	10-28-22
Virginia	NELAP	460182	06-14-22
Washington	State	C457	04-12-22
West Virginia (DW)	State	9906 C	12-31-21
West Virginia DEP	State	055	12-31-21
Wyoming	State	8TMS-L	01-31-22

Eurofins Lancaster Laboratories Env, LLC

12/15/2021

## **Accreditation/Certification Summary**

Client: Eurofins Environment Testing Canada Job ID: 410-66404-1

Project/Site: 1968225-PH4398

### **Laboratory: Eurofins Lancaster Laboratories Env, LLC (Continued)**

All accreditations/certifications held by this laboratory are listed. Not all accreditations/certifications are applicable to this report.

Authority	Program	Identification Number	<b>Expiration Date</b>		
Wyoming (UST)	A2LA	1.01	11-30-22		

2

5

1

**5** 

0

9

10

# 216338

### STANDARD CHAIN-OF-CUSTODY

146 Colonnade Road, Unit #8, Ottawa, ON, K2E 7Y1 - Phone: 613-727-5692, Fax: 613-727

MONDANDO	
	VEC T NO
11121 0281 18 01	YES I NO

CLIENT INFORMATION								INVO	CE IN	<b>IFORM</b>						Ш	YES NO (1)
Company: Theroling On Hau	ra						Company	:			4	10-66404 CI	nain of	Custody		1461	
Contact: Response a Roshiu		_				1 31	Contact:							Email: #	4.		
Address:							Address:							Email: #	2:		
celephone: Cell:							- Telephon	e:						PO #:			
mail: #1:				-4"	-						RF	GULATIO	v/GII		FREO	LURED	
:mail: #2:				1	-			Sanitary	Saura C	lle e	1/1	GOLATIO	1,00		O. Reg		
101000		_											_	—	_		Table # Coarse / Fine, Surface /
Project: 1968225-PH439		Quote #						Storm Se					-	submission	n will form	its from this part of a formation (RSC) unde	l subsurface
TURN-AROUND TIME (Business				1					3 (Use D	W CoC If a	nalyzing	drinking water)			<b>04.</b> Analys list on	is of full paramt	
1 Day* (100%) 2 Day** (50%) 3-5 Day Please contact Lab in advance to determine rush a	ays (25%)			5-7 Da	ys (Stand	ard)		PWQO							Yes _		
*For results reported after rush due date, surcharges will apply: before	12:00 - 100	0%, after						O.Reg 34	17						). Reg 4	06 Excess	Soils
**For results reported after rush due date, surcharges will apply: before	12:00 - 50	%, after 1	12:00 - 25	%.				Other: _						Tabl			pth/Strat/Ceiling/mSPLP Leachate Res-Park /Agri/All Other
			15.			1100											urface /Subsurface
The optimal temperature conditions during transport should be less than 10°C. Sample(s) cannot be frozen, unless otherwise indicated or agreed upon with the Laboratory. Note	Sample Field Filt	Details									-/)						RN#
that this COC is not to be used for drinking water samples. The COC must be complete	riela Fili	ereu>			O.Reg	3.153 para	meters			2	5						(Lab Use Only)
upon submission of the samples, there will be a \$25 surcharge if required information is missing (required fields are shaded in grey).	<b>#</b>	ž.				-		ganic			Jay						
	Sample Matrix	# of Containers	2					Metals + Inorga	Metals only	JX	3						
	age .	3	PHC F1 - F4	ВТЕХ	VOCs	PAHs	PCBs	etals	etals	127	生」		1				
Sample ID Date/Time Collected		~	2	<u> </u>	>	- 2		Σ	Σ				_				
1600429 712 7021	W	0	-										-	-			
-101	-												-		_		
									ļ								
													-		-		
	+																
	-																
PRINT				SIGN					DATE	/TIME	1 - 1	TEMP (°C)	сомм	ENTS:			
Sampled By:	_		<b>O</b> 1/	,				-									
Relinquished By: Kebecca		-	AM					8/	[2]	12		80					
Received By: Leah Foreman				>				12/	110/2	10	986	9	CUST	ODY SEAL:		YES NO	(ce packs submit Yes V No

TAB Coder remple

AFSTDCOC.8

Copies: White - Laboratory, Yellow - Sampler

12/15/2021

Page 15 of 17

## **Login Sample Receipt Checklist**

Client: Eurofins Environment Testing Canada Job Number: 410-66404-1

Login Number: 66404 List Source: Eurofins Lancaster Laboratories Env, LLC

List Number: 1

Creator: Bryan, Debra A

Question	Answer	Comment
The cooler's custody seal is intact.	N/A	
The cooler or samples do not appear to have been compromised or tampered with.	True	
Samples were received on ice.	False	No ice present, no attempt to chill
Cooler Temperature is acceptable ( =6C, not frozen).</td <td>False</td> <td>Refer to Job Narrative for details.</td>	False	Refer to Job Narrative for details.
Cooler Temperature is recorded.	True	
WV: Container Temperature is acceptable ( =6C, not frozen).</td <td>True</td> <td></td>	True	
WV: Container Temperature is recorded.	True	
COC is present.	True	
COC is filled out in ink and legible.	True	
COC is filled out with all pertinent information.	True	
There are no discrepancies between the containers received and the COC.	True	
Sample containers have legible labels.	True	
Containers are not broken or leaking.	True	
Sample collection date/times are provided.	True	
Appropriate sample containers are used.	True	
Sample bottles are completely filled.	True	
There is sufficient vol. for all requested analyses.	True	
Is the Field Sampler's name present on COC?	False	Received project as a subcontract.
Sample custody seals are intact.	N/A	

4

6

Q

9

11

## **Definitions/Glossary**

Client: Eurofins Environment Testing Canada

Job ID: 410-66404-1 Project/Site: 1968225-PH4398

### **Qualifiers**

	10	vin
u	IU.	XIII

	Qualifier	Qualifier Description
Ī	В	Compound was found in the blank and sample.
	cn	Refer to Case Narrative for further detail
	l	Value is EMPC (estimated maximum possible concentration).
	J	Result is less than the RL but greater than or equal to the MDL and the concentration is an approximate value.

### Glossary

Glossary	
Abbreviation	These commonly used abbreviations may or may not be present in this report.
¤	Listed under the "D" column to designate that the result is reported on a dry weight basis
%R	Percent Recovery
1C	Result is from the primary column on a dual-column method.
2C	Result is from the confirmation column on a dual-column method.
CFL	Contains Free Liquid
CFU	Colony Forming Unit
CNF	Contains No Free Liquid
DER	Duplicate Error Ratio (normalized absolute difference)
Dil Fac	Dilution Factor
DL	Detection Limit (DoD/DOE)
DL, RA, RE, IN	Indicates a Dilution, Re-analysis, Re-extraction, or additional Initial metals/anion analysis of the sample

LOD LOQ MCL

DLC

EDL

Limit of Detection (DoD/DOE) Limit of Quantitation (DoD/DOE) EPA recommended "Maximum Contaminant Level" Minimum Detectable Activity (Radiochemistry) MDA

MDC Minimum Detectable Concentration (Radiochemistry) MDL Method Detection Limit ML Minimum Level (Dioxin) Most Probable Number MPN MQL Method Quantitation Limit

NC Not Calculated

Not Detected at the reporting limit (or MDL or EDL if shown) ND

Decision Level Concentration (Radiochemistry)

Estimated Detection Limit (Dioxin)

Negative / Absent NEG POS Positive / Present

PQL **Practical Quantitation Limit** 

**PRES** Presumptive QC **Quality Control** 

**RER** Relative Error Ratio (Radiochemistry)

RL Reporting Limit or Requested Limit (Radiochemistry)

RPD Relative Percent Difference, a measure of the relative difference between two points

TEF Toxicity Equivalent Factor (Dioxin) **TEQ** Toxicity Equivalent Quotient (Dioxin)

**TNTC** Too Numerous To Count



## **Environment Testing**

Client: Paterson Group

154 Colonnade Rd. South

Nepean, ON K2E 7T7

Attention: Mr. Kirby Magee-Dittburner

Invoice to: Paterson Group

PO#: 33461

 Report Number:
 1968398

 Date Submitted:
 2021-12-09

 Date Reported:
 2021-12-21

 Project:
 PH4398

 COC #:
 884073

Temperature (C): 19

Custody Seal:

Page 1 of 11

Dear	Kirhv	Magee.	-Dittburr	er:

Please find attached the analytical results for your samples. If you have any questions regarding this report, please do not hesitate to call (613-727-5692).

Report Comments:

Long Qu, Organics Supervisor

All analysis is completed at Eurofins Environment Testing Canada Inc. (Ottawa, Ontario) unless otherwise stated

Eurofins Environment Testing Canada Inc. is accredited by CALA, Canadian Association for Laboratory Accreditation to ISO/IEC 17025 for tests which appear on the scope of accrteditation. The scope is available at http://www.cala.ca/scopes/2602.pdf

Please note: Field data, where presented on the report, has been provided by the client and is presented for informational purposes only. Guideline or regulatory limits listed on this report are provided for ease of use (informational purposes) only. Eurofins recommends consulting the official guideline or regulation as required. Unless otherwise stated, measurement uncertainty is not taken into account when determining guideline or regulatory exceedances.



## **Environment Testing**

Client: Paterson Group

154 Colonnade Rd. South

Nepean, ON **K2E 7T7** 

Attention: Mr. Kirby Magee-Dittburner

PO#: 33461

Invoice to: Paterson Group Report Number: 1968398 Date Submitted: 2021-12-09 Date Reported: 2021-12-21 Project: PH4398

COC #: 884073

### **Exceedence Summary**

Sample I.D.	Analyte	Result	Units	Criteria

Results relate only to the parameters tested on the samples submitted. Methods references and/or additional QA/QC information available on request.



## **Environment Testing**

Client: Paterson Group

154 Colonnade Rd. South

Nepean, ON K2E 7T7

Attention: Mr. Kirby Magee-Dittburner

PO#: 33461

Invoice to: Paterson Group

 Report Number:
 1968398

 Date Submitted:
 2021-12-09

 Date Reported:
 2021-12-21

 Project:
 PH4398

 COC #:
 884073

uideline = O.Reg 153-T1-Groundwate			Sample Matrix Sample Type				1600848 GW153 2021-12-08	1600849 GW153 2021-12-0
<u>Metals</u>				Sample Date Sampling Time Sample I.D.		2021-12-08 TW3	BH1	BH2
Analyte	Batch No	MRL	Units	Guideline		1770	5	
Antimony	413977	0.5	ug/L	STD 1.5	<0.5	<0.5	<0.5	<0.5
Arsenic	413977	1	ug/L	STD 13	<1	<1	<1	<1
Barium	413977	10	ug/L	STD 610	240	230	250	220
Beryllium	413977	0.5	ug/L	STD 0.5	<0.5	<0.5	<0.5	<0.5
Boron (total)	413977	10	ug/L	STD 1700	130	130	70	50
Cadmium	413977	0.1	ug/L	STD 0.5	<0.1	<0.1	<0.1	<0.1
Chromium Total	413977	1	ug/L	STD 11	<1	<1	<1	<1
Chromium VI	413883	10	ug/L	STD 25	<10	<10	<10	<10
Cobalt	413977	0.2	ug/L	STD 3.8	<0.2	<0.2	0.2	<0.2
Copper	413977	1	ug/L	STD 5	2	2	<1	<1
Lead	413977	1	ug/L	STD 1.9	<1	<1	<1	<1
Mercury	414089	0.1	ug/L	STD 0.1	<0.1	<0.1	<0.1	
	414172	0.1	ug/L	STD 0.1				<0.1
Molybdenum	413977	5	ug/L	STD 23	<5	<5	<5	<5
Nickel	413977	5	ug/L	STD 14	<5	<5	<5	<5
Selenium	413977	1	ug/L	STD 5	<1	<1	<1	<1
Silver	413977	0.1	ug/L	STD 0.3	<0.1	<0.1	<0.1	<0.1
Sodium	413967	2000	ug/L	STD 490000	22000	28000	12000	8000
Thallium	413977	0.1	ug/L	STD 0.5	<0.1	<0.1	<0.1	<0.1
Uranium	413977	1	ug/L	STD 8.9	2	3	2	2
Vanadium	413977	1	ug/L	STD 3.9	<1	<1	2	<1
Zinc	413977	10	ug/L	STD 160	<10	<10	<10	<10

Results relate only to the parameters tested on the samples submitted. Methods references and/or additional QA/QC information available on request.



## **Environment Testing**

Client: Paterson Group

154 Colonnade Rd. South

Nepean, ON K2E 7T7

Attention: Mr. Kirby Magee-Dittburner

PO#: 33461

Invoice to: Paterson Group

Report Number: 1968398
Date Submitted: 2021-12-09
Date Reported: 2021-12-21
Project: PH4398
COC #: 884073

uideline = O.Reg 153-T1-Groundwater  PAH		53-T1-Groundwater  Lab I.D. Sample Matrix Sample Type Sample Date Sampling Time Sample I.D.		1600846 GW153 2021-12-08 TW2	1600847 GW153 2021-12-08 TW3	1600848 GW153 2021-12-08 BH1	1600849 GW153 2021-12-0	
Analyte	Batch No MRL		Units	Guideline				
1+2-methylnaphthalene	414118	0.1	ug/L		<0.1	<0.1	<0.1	<0.1
Acenaphthene	413207	0.1	ug/L	STD 4.1	<0.1	<0.1	<0.1	<0.1
Acenaphthylene	413207	0.1	ug/L	STD 1	<0.1	<0.1	<0.1	<0.1
Anthracene	413207	0.1	ug/L	STD 0.1	<0.1	<0.1	<0.1	<0.1
Benz[a]anthracene	413207	0.1	ug/L	STD 0.2	<0.1	<0.1	<0.1	<0.1
Benzo[a]pyrene	413207	0.01	ug/L	STD 0.01	<0.01	<0.01	<0.01	<0.01
Benzo[b]fluoranthene	413207	0.05	ug/L	STD 0.1	<0.05	<0.05	<0.05	<0.05
Benzo[ghi]perylene	413207	0.1	ug/L	STD 0.2	<0.1	<0.1	<0.1	<0.1
Benzo[k]fluoranthene	413207	0.05	ug/L	STD 0.1	<0.05	<0.05	<0.05	<0.05
Chrysene	413207	0.05	ug/L	STD 0.1	<0.05	<0.05	<0.05	<0.05
Dibenz[a h]anthracene	413207	0.1	ug/L	STD 0.2	<0.1	<0.1	<0.1	<0.1
Fluoranthene	413207	0.1	ug/L	STD 0.4	<0.1	<0.1	<0.1	<0.1
Fluorene	413207	0.1	ug/L	STD 120	<0.1	<0.1	<0.1	<0.1
Indeno[1 2 3-cd]pyrene	413207	0.1	ug/L	STD 0.2	<0.1	<0.1	<0.1	<0.1
Methlynaphthalene, 1-	413207	0.1	ug/L	STD 2	<0.1	<0.1	<0.1	<0.1
Methlynaphthalene, 2-	413207	0.1	ug/L	STD 2	<0.1	<0.1	<0.1	<0.1
Naphthalene	413207	0.1	ug/L	STD 7	<0.1	<0.1	<0.1	<0.1
Phenanthrene	413207	0.1	ug/L	STD 0.1	<0.1	<0.1	<0.1	<0.1
Pyrene	413207	0.1	ug/L	STD 0.2	<0.1	<0.1	<0.1	<0.1

Results relate only to the parameters tested on the samples submitted. Methods references and/or additional QA/QC information available on request.



## **Environment Testing**

Client: Paterson Group

154 Colonnade Rd. South

Nepean, ON K2E 7T7

Attention: Mr. Kirby Magee-Dittburner

PO#: 33461

Invoice to: Paterson Group

Report Number: 1968398
Date Submitted: 2021-12-09
Date Reported: 2021-12-21
Project: PH4398
COC #: 884073

Guideline = O.Reg 153-T1-Groundwater			Lab	I.D.	1600846 GW153	1600847 GW153	1600848 GW153	1600849 GW153
<u>Volatiles</u>			Sample Type		2021-12-08 TW2	2021-12-08 TW3	2021-12-08 BH1	2021-12-08 BH2
Analyte	Batch No	MRL	Units	Guideline				
Benzene	413921	0.5	ug/L	STD 0.5	<0.5	<0.5	<0.5	<0.5
Ethylbenzene	413921	0.5	ug/L	STD 0.5	<0.5	<0.5	<0.5	<0.5
Toluene	413921	0.5	ug/L	STD 0.8	<0.5	<0.5	<0.5	<0.5
Xylene Mixture	413921	0.5	ug/L	STD 72	<0.5	<0.5	<0.5	<0.5
Xylene, m/p-	413921	0.4	ug/L		<0.4	<0.4	<0.4	<0.4
Xylene, o-	413921	0.4	ug/L		<0.4	<0.4	<0.4	<0.4

<u>PCBs</u>				I.D.  ple Matrix  ple Type  ple Date  pling Time  ple I.D.	1600846 GW153 2021-12-08 TW2	1600847 GW153 2021-12-08 TW3	1600848 GW153 2021-12-08 BH1	1600849 GW153 2021-12-08 BH2
Analyte	Batch No	MRL	Units	Guideline				
Aroclor 1016	414140	0.1	ug/L		<0.1	<0.1	<0.1	<0.1
Aroclor 1242	414140	0.1	ug/L		<0.1	<0.1	<0.1	<0.1
Aroclor 1248	414140	0.1	ug/L		<0.1	<0.1	<0.1	<0.1
Aroclor 1254	414140	0.1	ug/L		<0.1	<0.1	<0.1	<0.1
Aroclor 1260	414140	0.1	ug/L		<0.1	<0.1	<0.1	<0.1
Polychlorinated Biphenyls	414140	0.1	ug/L	STD 0.2	<0.1	<0.1	<0.1	<0.1

Results relate only to the parameters tested on the samples submitted. Methods references and/or additional QA/QC information available on request.



#### **Environment Testing**

Client: Paterson Group

154 Colonnade Rd. South

Nepean, ON K2E 7T7

Attention: Mr. Kirby Magee-Dittburner

PO#: 33461

Invoice to: Paterson Group

 Report Number:
 1968398

 Date Submitted:
 2021-12-09

 Date Reported:
 2021-12-21

 Project:
 PH4398

 COC #:
 884073

Guideline = O.Reg 153-T1-Groundwater								
Guideline – Gikeg 199-		I.D.	1600846	1600847	1600848	1600849		
		nple Matrix nple Type	GW153	GW153	GW153	GW153		
PCB Surrogate			San	nple Type nple Date npling Time	2021-12-08	2021-12-08	2021-12-08	2021-12-08
				nple I.D.	TW2	TW3	BH1	BH2
Analyte	Batch No	MRL	Units	Guideline				
Decachlorobiphenyl	414143	0	%		69	117	69	62

VOCs Surrogates			Sam Sam Sam	I.D.  pple Matrix  pple Type  pple Date  ppling Time  pple I.D.	1600846 GW153 2021-12-08 TW2	1600847 GW153 2021-12-08 TW3	1600848 GW153 2021-12-08 BH1	1600849 GW153 2021-12-08 BH2
Analyte	Batch No	MRL	Units	Guideline				
Toluene-d8	413921	0	%		98	97	100	99

Results relate only to the parameters tested on the samples submitted. Methods references and/or additional QA/QC information available on request.



#### **Environment Testing**

Client: Paterson Group

154 Colonnade Rd. South

Nepean, ON K2E 7T7

Attention: Mr. Kirby Magee-Dittburner

PO#: 33461

Invoice to: Paterson Group

Report Number: 1968398
Date Submitted: 2021-12-09
Date Reported: 2021-12-21
Project: PH4398
COC #: 884073

#### **Quality Assurance Summary**

Batch No	Analyte	Blank	QC % Rec	QC Limits	Spike % Rec	Spike Limits	Dup % RPD	Duplicate Limits
413207	Methlynaphthalene, 1-	<0.1 ug/L	100	50-140		50-140		0-30
413207	Methlynaphthalene, 2-	<0.1 ug/L	100	50-140		50-140		0-30
413207	Acenaphthene	<0.1 ug/L	102	50-140		50-140		0-30
413207	Acenaphthylene	<0.1 ug/L	100	50-140		50-140		0-30
413207	Anthracene	<0.1 ug/L	100	50-140		50-140		0-30
413207	Benz[a]anthracene	<0.1 ug/L	84	50-140		50-140		0-30
413207	Benzo[a]pyrene	<0.01 ug/L	95	50-140		50-140		0-30
413207	Benzo[b]fluoranthene	<0.05 ug/L	99	50-140		50-140		0-30
413207	Benzo[ghi]perylene	<0.1 ug/L	100	50-140		50-140		0-30
413207	Benzo[k]fluoranthene	<0.05 ug/L	104	50-140		50-140		0-30
413207	Chrysene	<0.05 ug/L	111	50-140		50-140		0-30
413207	Dibenz[a h]anthracene	<0.1 ug/L	82	50-140		50-140		0-30
413207	Fluoranthene	<0.1 ug/L	94	50-140		50-140		0-30
413207	Fluorene	<0.1 ug/L	96	50-140		50-140		0-30
413207	Indeno[1 2 3-cd]pyrene	<0.1 ug/L	92	50-140		50-140		0-30
413207	Naphthalene	<0.1 ug/L	104	50-140		50-140		0-30
413207	Phenanthrene	<0.1 ug/L	102	50-140		50-140		0-30
413207	Pyrene	<0.1 ug/L	94	50-140		50-140		0-30
413883	Chromium VI	<10 ug/L	94	80-120	88	70-130	0	0-35
413921	Benzene	<0.5 ug/L	88	60-130	101	50-140	0	0-30
413921	Ethylbenzene	<0.5 ug/L	82	60-130	90	50-140	0	0-30
413921	Xylene, m/p-	<0.4 ug/L	84	60-130	97	50-140	0	0-30
413921	Xylene, o-	<0.4 ug/L	91	60-130	97	50-140	0	0-30
413921	Toluene	<0.5 ug/L	88	60-130	102	50-140	0	0-30
413921	Xylene Mixture	<0.5 ug/L						
413967	Sodium	<2000 ug/L	108	82-118	80	80-120	0	0-20
413977	Silver	<0.1 ug/L	111	80-120	124	70-130	17	0-20
413977	Arsenic	<1 ug/L	101	80-120	116	70-130	0	0-20
413977	Boron (total)	<10 ug/L	110	80-120		80-120	0	0-20
413977	Barium	<10 ug/L	90	80-120	13	70-130	0	0-20
413977	Beryllium	<0.5 ug/L	116	80-120	120	70-130	0	0-20
413977	Cadmium	<0.1 ug/L	105	80-120	122	70-130	0	0-20
413977	Cobalt	<0.2 ug/L	97	80-120	97	70-130	0	0-20

Results relate only to the parameters tested on the samples submitted. Methods references and/or additional QA/QC information available on request.



#### **Environment Testing**

Client: Paterson Group

154 Colonnade Rd. South

Nepean, ON K2E 7T7

Attention: Mr. Kirby Magee-Dittburner

PO#: 33461

Invoice to: Paterson Group

 Report Number:
 1968398

 Date Submitted:
 2021-12-09

 Date Reported:
 2021-12-21

 Project:
 PH4398

 COC #:
 884073

#### **Quality Assurance Summary**

Batch No	Analyte	Blank	QC % Rec	QC Limits	Spike % Rec	Spike Limits	Dup % RPD	Duplicate Limits
413977	Chromium Total	<1 ug/L	96	80-120	103	70-130	0	0-20
413977	Copper	<1 ug/L	102	80-120	92	70-130	2	0-20
413977	Molybdenum	<5 ug/L	94	80-120	103	70-130	0	0-20
413977	Nickel	<5 ug/L	106	80-120	100	70-130	0	0-20
413977	Lead	<1 ug/L	89	80-120	93	70-130	0	0-20
413977	Antimony	<0.5 ug/L	107	80-120	111	70-130	0	0-20
413977	Selenium	<1 ug/L	114	80-120	142	70-130	0	0-20
413977	Thallium	<0.1 ug/L	91	80-120	96	70-130	0	0-20
413977	Uranium	<1 ug/L	92	80-120	107	70-130	0	0-20
413977	Vanadium	<1 ug/L	98	80-120	107	70-130	0	0-20
413977	Zinc	<10 ug/L	113	80-120	137	70-130	0	0-20
414089	Mercury	<0.1 ug/L	98	76-123	96	70-130	0	0-20
414118	1+2-methylnaphthalene							
414140	Aroclor 1016	<0.1 ug/L	120		N/A		N/A	
414140	Aroclor 1242	<0.1 ug/L	120	60-140	N/A	60-140	N/A	0-30
414140	Aroclor 1248	<0.1 ug/L	120	60-140	N/A	60-140	N/A	0-30
414140	Aroclor 1254	<0.1 ug/L	120	60-140	N/A	60-140	N/A	0-30
414140	Aroclor 1260	<0.1 ug/L	120	60-140	N/A	60-140	N/A	0-30
414140	Polychlorinated Biphenyls	<0.1 ug/L	120	60-140		60-140		0-30
414172	Mercury	<0.1 ug/L	118	76-123	91	70-130	0	0-20

Results relate only to the parameters tested on the samples submitted. Methods references and/or additional QA/QC information available on request.



#### **Environment Testing**

Client: Paterson Group

154 Colonnade Rd. South

Nepean, ON K2E 7T7

Attention: Mr. Kirby Magee-Dittburner

PO#: 33461

Invoice to: Paterson Group

 Report Number:
 1968398

 Date Submitted:
 2021-12-09

 Date Reported:
 2021-12-21

 Project:
 PH4398

 COC #:
 884073

#### Test Summary

Batch No	Analyte	Instrument	Prep aration Date	Analysis Date	Analyst	Method
413207	Methlynaphthalene, 1-	GC-MS	2021-12-14	2021-12-14	C_M	P 8270
413207	Methlynaphthalene, 2-	GC-MS	2021-12-14	2021-12-14	C_M	P 8270
413207	Acenaphthene	GC-MS	2021-12-14	2021-12-14	C_M	P 8270
413207	Acenaphthylene	GC-MS	2021-12-14	2021-12-14	C_M	P 8270
413207	Anthracene	GC-MS	2021-12-14	2021-12-14	C_M	P 8270
413207	Benz[a]anthracene	GC-MS	2021-12-14	2021-12-14	C_M	P 8270
413207	Benzo[a]pyrene	GC-MS	2021-12-14	2021-12-14	C_M	P 8270
413207	Benzo[b]fluoranthene	GC-MS	2021-12-14	2021-12-14	C_M	P 8270
413207	Benzo[ghi]perylene	GC-MS	2021-12-14	2021-12-14	C_M	P 8270
413207	Benzo[k]fluoranthene	GC-MS	2021-12-14	2021-12-14	C_M	P 8270
413207	Chrysene	GC-MS	2021-12-14	2021-12-14	C_M	P 8270
413207	Dibenz[a h]anthracene	GC-MS	2021-12-14	2021-12-14	C_M	P 8270
413207	Fluoranthene	GC-MS	2021-12-14	2021-12-14	C_M	P 8270
413207	Fluorene	GC-MS	2021-12-14	2021-12-14	C_M	P 8270
413207	Indeno[1 2 3-cd]pyrene	GC-MS	2021-12-14	2021-12-14	C_M	P 8270
413207	Naphthalene	GC-MS	2021-12-14	2021-12-14	C_M	P 8270
413207	Phenanthrene	GC-MS	2021-12-14	2021-12-14	C_M	P 8270
413207	Pyrene	GC-MS	2021-12-14	2021-12-14	C_M	P 8270
413883	Chromium VI		2021-12-10	2021-12-10	SKH	SM 3500-Cr B
413921	Benzene	GC-MS	2021-12-03	2021-12-11	ΥH	EPA 8260
413921	Ethylbenzene	GC-MS	2021-12-03	2021-12-11	ΥH	EPA 8260
413921	Xylene, m/p-	GC-MS	2021-12-03	2021-12-11	ΥH	EPA 8260
413921	Xylene, o-	GC-MS	2021-12-03	2021-12-11	ΥH	EPA 8260
413921	Toluene	GC-MS	2021-12-03	2021-12-11	ΥH	EPA 8260
413921	Xylene Mixture	GC-MS	2021-12-13	2021-12-13	ΥH	EPA 8260
413967	Sodium	ICP-OES	2021-12-13	2021-12-13	Z_S	M SM3120B-3500C
413977	Silver	ICAPQ-MS	2021-12-13	2021-12-13	SD	EPA 200.8
413977	Arsenic	ICAPQ-MS	2021-12-13	2021-12-13	SD	EPA 200.8
413977	Boron (total)	ICAPQ-MS	2021-12-13	2021-12-13	SD	EPA 200.8
413977	Barium	ICAPQ-MS	2021-12-13	2021-12-13	SD	EPA 200.8
413977	Beryllium	ICAPQ-MS	2021-12-13	2021-12-13	SD	EPA 200.8
413977	Cadmium	ICAPQ-MS	2021-12-13	2021-12-13	SD	EPA 200.8
413977	Cobalt	ICAPQ-MS	2021-12-13	2021-12-13	SD	EPA 200.8

Results relate only to the parameters tested on the samples submitted. Methods references and/or additional QA/QC information available on request.



#### **Environment Testing**

Client: Paterson Group

154 Colonnade Rd. South

Nepean, ON K2E 7T7

Attention: Mr. Kirby Magee-Dittburner

PO#: 33461

Invoice to: Paterson Group

 Report Number:
 1968398

 Date Submitted:
 2021-12-09

 Date Reported:
 2021-12-21

 Project:
 PH4398

 COC #:
 884073

#### **Test Summary**

Batch No	Analyte	Instrument	Prep aration Date	Analysis Date	Analyst	Method
413977	Chromium Total	ICAPQ-MS	2021-12-13	2021-12-13	SD	EPA 200.8
413977	Copper	ICAPQ-MS	2021-12-13	2021-12-13	SD	EPA 200.8
413977	Molybdenum	ICAPQ-MS	2021-12-13	2021-12-13	SD	EPA 200.8
413977	Nickel	ICAPQ-MS	2021-12-13	2021-12-13	SD	EPA 200.8
413977	Lead	ICAPQ-MS	2021-12-13	2021-12-13	SD	EPA 200.8
413977	Antimony	ICAPQ-MS	2021-12-13	2021-12-13	SD	EPA 200.8
413977	Selenium	ICAPQ-MS	2021-12-13	2021-12-13	SD	EPA 200.8
413977	Thallium	ICAPQ-MS	2021-12-13	2021-12-13	SD	EPA 200.8
413977	Uranium	ICAPQ-MS	2021-12-13	2021-12-13	SD	EPA 200.8
413977	Vanadium	ICAPQ-MS	2021-12-13	2021-12-13	SD	EPA 200.8
413977	Zinc	ICAPQ-MS	2021-12-13	2021-12-13	SD	EPA 200.8
414089	Mercury	CV AA	2021-12-14	2021-12-14	AaN	M SM3112B-3500B
414118	1+2-methylnaphthalene	GC-MS	2021-12-15	2021-12-15	C_M	P 8270
414140	Aroclor 1016	GC/ECD	2021-12-14	2021-12-15	ZoB	EPA 8081B
414140	Aroclor 1242	GC/ECD	2021-12-14	2021-12-15	ZoB	EPA 8081B
414140	Aroclor 1248	GC/ECD	2021-12-14	2021-12-15	ZoB	EPA 8081B
414140	Aroclor 1254	GC/ECD	2021-12-14	2021-12-15	ZoB	EPA 8081B
414140	Aroclor 1260	GC/ECD	2021-12-14	2021-12-15	ZoB	EPA 8081B
414140	Polychlorinated Biphenyls	GC/ECD	2021-12-14	2021-12-15	ZoB	EPA 8081B
414172	Mercury	CV AA	2021-12-15	2021-12-15	AaN	M SM3112B-3500B

Results relate only to the parameters tested on the samples submitted. Methods references and/or additional QA/QC information available on request.



#### **Environment Testing**

Client: Paterson Group

154 Colonnade Rd. South

Nepean, ON K2E 7T7

Attention: Mr. Kirby Magee-Dittburner

PO#: 33461

Invoice to: Paterson Group

Report Number: 1968398
Date Submitted: 2021-12-09
Date Reported: 2021-12-21
Project: PH4398
COC #: 884073

#### CWS for Petroleum Hydrocarbons in Soil - Tier 1

#### Notes:

- The laboratory method complies with CCME Tier 1 reference method for PHC in soil. It is validated for laboratory use.
- 2. Where the F1 fraction (C6 to C10) and BTEX are both measured, F1-BTEX is reported.
- 3. Where the F2 fraction (C10 to C16) and naphthalene are both measured, F2-naphthalene is reported.
- 4. Where the F3 fraction (C16 to C34) and PAHs\* are both measured, F3-PAH is reported.
- 5. F4G is analyzed if the chromatogram does not descend to baseline before C50. Where F4 (C34 to C50) and F4G are both reported, the higher result is compared to the standard.
- 6. Unless otherwise stated in the sample comments, the following criteria have been met where applicable:
  - nC6 and nC10 response factors within 30% of response factor for toluene;
  - nC10, nC16, and nC34 response factors within 10% of each other;
  - C50 response factors within 70% of nC10 + nC16 + nC34 average; and,
  - Linearity is within 15%.
- 7. Unless otherwise stated in the sample comments, sampling requirements and analytical holding times have been met.
- Gravimetric heavy hydrocarbons (F4G) cannot be added to the C6 and C50 hydrocarbons.
- 9. \*PAHs = phenanthrene, benzo(a)anthracene, benzo(b)fluoranthene, benzo(k)fluoranthene, benzo(a)pyrene, fluoranthene, dibenz(a,h)anthracene, indeno(1,2,3-c,d)pyrene and pyrene.

Results relate only to the parameters tested on the samples submitted. Methods references and/or additional QA/QC information available on request.



	1068398
rofins Workorder #:	1-00-

884073 STANDARD CHAIN-OF-CUSTODY 146 Colonnade Road, Unit #8, Ottawa, ON, K2E 7Y1 - Phone: 613-727-5692, Fax: 613-727-5222 CLIENT INFORMATION INVOICE INFORMATION (SAME AS CLIENT INFORMATION: YES V NO Company: Paterson Group Company: Contact: Kirby Magee-Dittburner Contact: Email: #1: 154 Colonnade Road South Address: Address: Email: #2: 613-218-3444 Cell: Telephone: Telephone: PO #: 33461 REGULATION/GUIDELINE REQUIRED Email: #1: eardley@patersongroup.ca, mlaflamme@patersongroup.ca Sanitary Sewer, City: Ottawa Email: #2: kmageedittburner@patersongroup.ca O. Reg 153 PH4398 Quote #: Storm Sewer, City:\_\_Ottawa Project: Table # \_\_\_\_, Course / Fine, Surface / subsurface. Type: Com-Ind / Res-Park / Agri / GW / All Other / Sediment **TURN-AROUND TIME (Business Days) ODWSOG** 1 Day\* (100%) 2 Day\*\* (50%) 3-5 Days (25%) ✓ 5-7 Days (Standard) PWOO Excess Soil, Table: Type: Please contact Lab in advance to determine rush availability. O. Reg 347/558 \*For results reported after rush due date, surcharges will apply: before 12:00 - 100%, after 12:00 - 50%. \*\*For results reported after rush due date, surcharges will apply: before 12:00 - 50%, after 12:00 - 25%. The sample results from this submission will form part of a formal Record of Site Condition (RSC) under O.Reg. 153/04 Yes No Sample Details Sample Analysis Required The optimal temperature conditions during transport should be less than 10°C. Sample(s) Field Filtered --> cannot be frozen, unless otherwise indicated or agreed upon with the Laboratory. Note (Lab Use Only) O.Reg.153 parameters hat this COC is not to be used for drinking water samples. The COC must be complete upon Metals submission of the samples, there will be a \$25 surcharge if required information is missing (required fields are shaded in grey). Sample ID Date/Time Collected 1600846 TW2 December 8, 2021 GW TW3 December 8, 2021 GW 1 BH1 December 8, 2021 GW 1 BH<sub>2</sub> December 8, 2021 GW DATE/TIME TEMP (°C) Kirby Magee-Dittburner December 8, 2021 Sampled By: Kirby Magee-Dittburner December 9, 2021

 608 Norris Court, Kingston, ON, K7P 2R9 - Telephone: 613-634-9307 401 Magnetic Drive, Unit #1, North York, ON, M3J 3H9 - Telephone: 416-661-5287 • 380 Vansickle Road, Unit #630, St. Catharines, ON, L2S 0B5 - Telephone: 905-680-8887

Relinquished By

Received By:

YES NO Ice packs submitted: Yes

CUSTODY SEAL:



# **Environment Testing America**

### ANALYTICAL REPORT

Eurofins Lancaster Laboratories Env, LLC 2425 New Holland Pike Lancaster, PA 17601 Tel: (717)656-2300

Laboratory Job ID: 410-67026-1 Client Project/Site: P968398-PH9398

or:

Eurofins Environment Testing Canada 146 Colonnade Road, No. 8 Ottawa, Ontario K2E 7Y1

Attn: Rebecca Koshy

Marrissa Williams

Authorized for release by: 12/21/2021 8:12:57 AM

Marrissa Williams, Project Manager (717)556-7246

Marrissa.Williams@eurofinset.com

·····LINKS ······

Review your project results through

Total Access

**Have a Question?** 



Visit us at:

www.eurofinsus.com/Env

The test results in this report meet all 2003 NELAC, 2009 TNI, and 2016 TNI requirements for accredited parameters, exceptions are noted in this report. This report may not be reproduced except in full, and with written approval from the laboratory. For questions please contact the Project Manager at the e-mail address or telephone number listed on this page.

This report has been electronically signed and authorized by the signatory. Electronic signature is intended to be the legally binding equivalent of a traditionally handwritten signature.

Results relate only to the items tested and the sample(s) as received by the laboratory.

2

3

5

6

8

9

10

11

Laboratory Job ID: 410-67026-1

Analytical test results meet all requirements of the associated regulatory program (e.g., NELAC (TNI), DoD, and ISO 17025) unless otherwise noted under the individual analysis. Data qualifiers are applied to note exceptions. Noncompliant quality control (QC) is further explained in narrative comments.

- QC results that exceed the upper limits and are associated with non-detect samples are qualified but further narration is not required since the bias is high and does not change a non-detect result. Further narration is also not required with QC blank detection when the associated sample concentration is non-detect or more than ten times the level in the blank.
- · Matrix QC may not be reported if insufficient sample or site-specific QC samples were not submitted. In these situations, to demonstrate precision and accuracy at a batch level, a LCS/LCSD is performed, unless otherwise specified in the method.
- · Surrogate and/or isotope dilution analyte recoveries (if applicable) which are outside of the QC window are confirmed unless attributed to a dilution or otherwise noted in the narrative.

  Regulated compliance samples (e.g. SDWA, NPDES) must comply with the associated agency requirements/permits.

Measurement uncertainty values, as applicable, are available upon request.

Test results relate only to the sample tested. Clients should be aware that a critical step in a chemical or microbiological analysis is the collection of the sample. Unless the sample analyzed is truly representative of the bulk of material involved, the test results will be meaningless. If you have questions regarding the proper techniques of collecting samples, please contact us. We cannot be held responsible for sample integrity, however, unless sampling has been performed by a member of our staff. Times are local to the area of activity. Parameters listed in the 40 CFR Part 136 Table II as "analyze immediately" and tested in the laboratory are not performed within 15 minutes of collection.

This report shall not be reproduced except in full, without the written approval of the laboratory.

WARRANTY AND LIMITS OF LIABILITY - In accepting analytical work, we warrant the accuracy of test results for the sample as submitted. The foregoing express warranty is exclusive and is given in lieu of all other warranties, expressed or implied, except as otherwise agreed. We disclaim any other warranties, expressed or implied, including a warranty of fitness for particular purpose and warranty of merchantability. In no event shall Eurofins Lancaster Laboratories Environmental, LLC be liable for indirect, special, consequential, or incidental damages including, but not limited to, damages for loss of profit or goodwill regardless of (A) the negligence (either sole or concurrent) of Eurofins Lancaster Laboratories Environmental and (B) whether Eurofins Lancaster Laboratories Environmental has been informed of the possibility of such damages. We accept no legal responsibility for the purposes for which the client uses the test results. Except as otherwise agreed, no purchase order or other order for work shall be accepted by Eurofins Lancaster Laboratories Environmental which includes any conditions that vary from the Standard Terms and Conditions, and Eurofins Lancaster Laboratories Environmental hereby objects to any conflicting terms contained in any acceptance or order submitted by client.

Marrissa Williams

Marrissa Williams Project Manager 12/21/2021 8:12:57 AM

4

5

6

\_\_\_\_

9

10

11

#### **Case Narrative**

Client: Eurofins Environment Testing Canada

Project/Site: P968398-PH9398

Job ID: 410-67026-1

#### Job ID: 410-67026-1

Laboratory: Eurofins Lancaster Laboratories Env, LLC

Narrative

Job Narrative 410-67026-1

#### Receipt

The samples were received on 12/15/2021 9:37 AM. Unless otherwise noted below, the samples arrived in good condition, and, where required, properly preserved and on ice. The temperature of the cooler at receipt time was 13.8°C

#### **Receipt Exceptions**

The following samples were received at the laboratory outside the required temperature criteria: P968398-PH9398 1600846-tw2 (410-67026-1), P968398-PH9398 1600847-tw3 (410-67026-2), P968398-PH9398 1600848-BH1 (410-67026-3) and P968398-PH9398 1600848-BH2 (410-67026-4). The laboratory was instructed to proceed with analysis.

Any peak area that is the result of interferences from poly-chlorinated diphenyl ethers observed in the sample has been removed from the calculated results prior to reporting the data for totals.

#### Dioxin

No additional analytical or quality issues were noted, other than those described above or in the Definitions/ Glossary page.

#### **Sample Summary**

Client: Eurofins Environment Testing Canada

Project/Site: P968398-PH9398

Job ID: 410-67026-1

Lab Sample ID	Client Sample ID	Matrix	Collected	Received
410-67026-1	P968398-PH9398 1600846-tw2	Water	12/08/21 00:00	12/15/21 09:37
410-67026-2	P968398-PH9398 1600847-tw3	Water	12/08/21 00:00	12/15/21 09:37
410-67026-3	P968398-PH9398 1600848-BH1	Water	12/08/21 00:00	12/15/21 09:37
410-67026-4	P968398-PH9398 1600848-BH2	Water	12/08/21 00:00	12/15/21 09:37

320 1

3

4

6

10

RL

**EDL** Unit

D

Prepared

Client: Eurofins Environment Testing Canada

Project/Site: P968398-PH9398

Client Sample ID: P968398-PH9398 1600846-tw2

Date Collected: 12/08/21 00:00

Method: 1613B - 2,3,7,8-TCDD Only (Drinking Waters)

Date Received: 12/15/21 09:37

13C-OCDD

13C-OCDF

Job ID: 410-67026-1

Lab Sample ID: 410-67026-1

Analyzed

Matrix: Water

Dil Fac

1,2,3,4,6,7,8-HpCDD	ND		31	0.31	pg/L	12/16/21 15:00	12/17/21 14:59	1
1,2,3,4,6,7,8-HpCDF	0.37	JI	31	0.029	pg/L	12/16/21 15:00	12/17/21 14:59	1
1,2,3,4,7,8-HxCDD	ND		31	0.048	pg/L	12/16/21 15:00	12/17/21 14:59	1
1,2,3,4,7,8-HxCDF	0.48	JIB	31	0.16	pg/L	12/16/21 15:00	12/17/21 14:59	1
1,2,3,4,7,8,9-HpCDF	ND		31	0.043	pg/L	12/16/21 15:00	12/17/21 14:59	1
1,2,3,6,7,8-HxCDD	0.23	JIB	31	0.046	pg/L	12/16/21 15:00	12/17/21 14:59	1
1,2,3,6,7,8-HxCDF	ND		31	0.15	pg/L	12/16/21 15:00	12/17/21 14:59	1
1,2,3,7,8-PeCDD	ND		31	0.075	pg/L	12/16/21 15:00	12/17/21 14:59	1
1,2,3,7,8-PeCDF	0.56	JIB	31	0.10	pg/L	12/16/21 15:00	12/17/21 14:59	1
1,2,3,7,8,9-HxCDD	0.26	JI	31	0.043	pg/L	12/16/21 15:00	12/17/21 14:59	1
1,2,3,7,8,9-HxCDF	0.54	JIB	31	0.18	pg/L	12/16/21 15:00	12/17/21 14:59	1
2,3,4,6,7,8-HxCDF	ND		31	0.14	pg/L	12/16/21 15:00	12/17/21 14:59	1
2,3,4,7,8-PeCDF	ND		31	0.083	pg/L	12/16/21 15:00	12/17/21 14:59	1
2,3,7,8-TCDD	0.19	JI	5.0	0.10	pg/L	12/16/21 15:00	12/17/21 14:59	1
2,3,7,8-TCDF	ND		6.2	0.051	pg/L	12/16/21 15:00	12/17/21 14:59	1
OCDD	2.5	JIB	140	0.075	pg/L	12/16/21 15:00	12/17/21 14:59	1
OCDF	ND		62	0.071	pg/L	12/16/21 15:00	12/17/21 14:59	1
Total HpCDD	ND		31	0.31	pg/L	12/16/21 15:00	12/17/21 14:59	1
Total HpCDF	0.37	JIB	31	0.036	pg/L	12/16/21 15:00	12/17/21 14:59	1
Total HxCDD	1.2	JIB	31	0.046	pg/L	12/16/21 15:00	12/17/21 14:59	1
Total HxCDF	1.0	JIB	31	0.16	pg/L	12/16/21 15:00	12/17/21 14:59	1
Total PeCDD	0.64	JB	31	0.075	pg/L	12/16/21 15:00	12/17/21 14:59	1
Total PeCDF	0.91	JIB	31	0.091	pg/L	12/16/21 15:00	12/17/21 14:59	1
Total TCDD	0.19	JIB	6.2	0.10	pg/L	12/16/21 15:00	12/17/21 14:59	1
Total TCDF	0.59	JIB	6.2	0.051	pg/L	12/16/21 15:00	12/17/21 14:59	1
Total PCDD	4.5	JIB	6.2	0.12	pg/L	12/16/21 15:00	12/17/21 14:59	1
Total PCDF	2.9	JIB	6.2	0.082	pg/L	12/16/21 15:00	12/17/21 14:59	1
Total PCDD/PCDF	7.4	I	6.2	0.10	pg/L	12/16/21 15:00	12/17/21 14:59	1
Isotope Dilution	%Recovery	Qualifier	Limits			Prepared	Analyzed	Dil Fac
13C-1,2,3,4,6,7,8-HpCDD	68		23 - 140			12/16/21 15:00	12/17/21 14:59	1
13C-1,2,3,4,6,7,8-HpCDF	64		28 - 143			12/16/21 15:00	12/17/21 14:59	1
13C-1,2,3,4,7,8-HxCDD	70		32 - 141			12/16/21 15:00	12/17/21 14:59	1
13C-1,2,3,4,7,8-HxCDF	71		26 - 152			12/16/21 15:00	12/17/21 14:59	1
13C-1,2,3,4,7,8,9-HpCDF	57		26 - 138			12/16/21 15:00	12/17/21 14:59	1
13C-1,2,3,6,7,8-HxCDD	71		28 - 130			12/16/21 15:00	12/17/21 14:59	1
13C-1,2,3,6,7,8-HxCDF	72		26 - 123			12/16/21 15:00	12/17/21 14:59	1
13C-1,2,3,7,8-PeCDD	59		25 - 181			12/16/21 15:00	12/17/21 14:59	1
13C-1,2,3,7,8-PeCDF	64		24 - 185			12/16/21 15:00	12/17/21 14:59	1
13C-1,2,3,7,8,9-HxCDD	71		28 - 130			12/16/21 15:00	12/17/21 14:59	1
13C-1,2,3,7,8,9-HxCDF	63		29 - 147			12/16/21 15:00	12/17/21 14:59	1
13C-2,3,4,6,7,8-HxCDF	68		28 - 136			12/16/21 15:00	12/17/21 14:59	1
13C-2,3,4,7,8-PeCDF	63		21 - 178			12/16/21 15:00	12/17/21 14:59	1
13C-2,3,7,8-TCDD	67		25 - 164			12/16/21 15:00	12/17/21 14:59	1
13C-2,3,7,8-TCDF	64		24 - 169			12/16/21 15:00	12/17/21 14:59	1

12/16/21 15:00

12/16/21 15:00

12/17/21 14:59

12/17/21 14:59

17 - 157

17 - 157

69

Client: Eurofins Environment Testing Canada

Project/Site: P968398-PH9398

Client Sample ID: P968398-PH9398 1600847-tw3

Date Collected: 12/08/21 00:00 Date Received: 12/15/21 09:37 Lab Sample ID: 410-67026-2

Matrix: Water

Job ID: 410-67026-1

Analyte	Result	Qualifier	RL	EDL	Unit	D	Prepared	Analyzed	Dil Fac
1,2,3,4,6,7,8-HpCDD	1.3	JIB	26	0.060	pg/L		12/16/21 15:00	12/17/21 15:51	1
1,2,3,4,6,7,8-HpCDF	ND		26	0.025	pg/L		12/16/21 15:00	12/17/21 15:51	1
1,2,3,4,7,8-HxCDD	ND		26	0.042	pg/L		12/16/21 15:00	12/17/21 15:51	1
1,2,3,4,7,8-HxCDF	ND		26	0.026	pg/L		12/16/21 15:00	12/17/21 15:51	1
1,2,3,4,7,8,9-HpCDF	ND		26	0.036	pg/L		12/16/21 15:00	12/17/21 15:51	1
1,2,3,6,7,8-HxCDD	ND		26	0.038	pg/L		12/16/21 15:00	12/17/21 15:51	1
1,2,3,6,7,8-HxCDF	ND		26	0.027	pg/L		12/16/21 15:00	12/17/21 15:51	1
1,2,3,7,8-PeCDD	ND		26	0.092	pg/L		12/16/21 15:00	12/17/21 15:51	1
1,2,3,7,8-PeCDF	0.51	JIB	26	0.049	pg/L		12/16/21 15:00	12/17/21 15:51	1
1,2,3,7,8,9-HxCDD	ND		26	0.037	pg/L		12/16/21 15:00	12/17/21 15:51	1
1,2,3,7,8,9-HxCDF	ND		26	0.033	pg/L		12/16/21 15:00	12/17/21 15:51	1
2,3,4,6,7,8-HxCDF	ND		26	0.026	pg/L		12/16/21 15:00	12/17/21 15:51	1
2,3,4,7,8-PeCDF	ND		26	0.037	pg/L		12/16/21 15:00	12/17/21 15:51	1
2,3,7,8-TCDD	0.13	JI	4.1	0.078	pg/L		12/16/21 15:00	12/17/21 15:51	1
2,3,7,8-TCDF	ND		5.2	0.054	pg/L		12/16/21 15:00	12/17/21 15:51	1
OCDD	ND		110	0.060	pg/L		12/16/21 15:00	12/17/21 15:51	1
OCDF	0.087	JIB	52	0.057	pg/L		12/16/21 15:00	12/17/21 15:51	1
Total HpCDD	1.3	JIB	26	0.060	pg/L		12/16/21 15:00	12/17/21 15:51	1
Total HpCDF	ND		26	0.036	pg/L		12/16/21 15:00	12/17/21 15:51	1
Total HxCDD	1.8	JIB	26	0.039	pg/L		12/16/21 15:00	12/17/21 15:51	1
Total HxCDF	ND		26	0.033	pg/L		12/16/21 15:00	12/17/21 15:51	1
Total PeCDD	0.93	JIB	26	0.092	pg/L		12/16/21 15:00	12/17/21 15:51	1
Total PeCDF	0.51	JIB	26	0.043	pg/L		12/16/21 15:00	12/17/21 15:51	1
Total TCDD	1.3	JIB	5.2	0.078	pg/L		12/16/21 15:00	12/17/21 15:51	1
Total TCDF	0.17	JIB	5.2	0.054	pg/L		12/16/21 15:00	12/17/21 15:51	1
Total PCDD	5.3	IB	5.2	0.066	pg/L		12/16/21 15:00	12/17/21 15:51	1
Total PCDF	0.77	JIB	5.2	0.044	pg/L		12/16/21 15:00	12/17/21 15:51	1
Total PCDD/PCDF	6.1	1	5.2	0.055	pg/L		12/16/21 15:00	12/17/21 15:51	1
Isotope Dilution	%Recovery	Qualifier	Limits				Prepared	Analyzed	Dil Fac
13C-1,2,3,4,6,7,8-HpCDD	68	-	23 - 140				12/16/21 15:00	12/17/21 15:51	1
13C-1,2,3,4,6,7,8-HpCDF	67		28 - 143				12/16/21 15:00	12/17/21 15:51	1
13C-1.2.3.4.7.8-HxCDD	70		32 - 141				12/16/21 15:00	12/17/21 15:51	1

Isotope Dilution	%Recovery	Qualifier	Limits	Prepared	Analyzed	Dil Fac
13C-1,2,3,4,6,7,8-HpCDD	68		23 - 140	12/16/21 15:00	12/17/21 15:51	1
13C-1,2,3,4,6,7,8-HpCDF	67		28 - 143	12/16/21 15:00	12/17/21 15:51	1
13C-1,2,3,4,7,8-HxCDD	70		32 - 141	12/16/21 15:00	12/17/21 15:51	1
13C-1,2,3,4,7,8-HxCDF	68		26 - 152	12/16/21 15:00	12/17/21 15:51	1
13C-1,2,3,4,7,8,9-HpCDF	61		26 - 138	12/16/21 15:00	12/17/21 15:51	1
13C-1,2,3,6,7,8-HxCDD	74		28 - 130	12/16/21 15:00	12/17/21 15:51	1
13C-1,2,3,6,7,8-HxCDF	72		26 - 123	12/16/21 15:00	12/17/21 15:51	1
13C-1,2,3,7,8-PeCDD	60		25 - 181	12/16/21 15:00	12/17/21 15:51	1
13C-1,2,3,7,8-PeCDF	62		24 - 185	12/16/21 15:00	12/17/21 15:51	1
13C-1,2,3,7,8,9-HxCDD	70		28 - 130	12/16/21 15:00	12/17/21 15:51	1
13C-1,2,3,7,8,9-HxCDF	63		29 - 147	12/16/21 15:00	12/17/21 15:51	1
13C-2,3,4,6,7,8-HxCDF	68		28 - 136	12/16/21 15:00	12/17/21 15:51	1
13C-2,3,4,7,8-PeCDF	62		21 - 178	12/16/21 15:00	12/17/21 15:51	1
13C-2,3,7,8-TCDD	64		25 - 164	12/16/21 15:00	12/17/21 15:51	1
13C-2,3,7,8-TCDF	59		24 - 169	12/16/21 15:00	12/17/21 15:51	1
13C-OCDD	75		17 - 157	12/16/21 15:00	12/17/21 15:51	1
13C-OCDF	64		17 - 157	12/16/21 15:00	12/17/21 15:51	1

Eurofins Lancaster Laboratories Env, LLC

Page 6 of 22

2

3

<u>-</u>5

9

10

Client: Eurofins Environment Testing Canada

Project/Site: P968398-PH9398

Client Sample ID: P968398-PH9398 1600848-BH1

Date Collected: 12/08/21 00:00

Date Received: 12/15/21 09:37

Job ID: 410-67026-1

Lab Sample ID: 410-67026-3

Matrix: Water

ler	

~/

ГΔ	
L۳.	

10

11

Analyte	Result	Qualifier	RL	EDL	Unit	D	Prepared	Analyzed	Dil Fa
1,2,3,4,6,7,8-HpCDD	1.9	JIB	32	0.31	pg/L		12/16/21 15:00	12/17/21 16:40	
1,2,3,4,6,7,8-HpCDF	0.25	JI	32	0.034	pg/L		12/16/21 15:00	12/17/21 16:40	
1,2,3,4,7,8-HxCDD	0.66	JI	32	0.052	pg/L		12/16/21 15:00	12/17/21 16:40	
1,2,3,4,7,8-HxCDF	ND		32	0.12	pg/L		12/16/21 15:00	12/17/21 16:40	
1,2,3,4,7,8,9-HpCDF	ND		32	0.050	pg/L		12/16/21 15:00	12/17/21 16:40	
1,2,3,6,7,8-HxCDD	ND		32	0.053	pg/L		12/16/21 15:00	12/17/21 16:40	
1,2,3,6,7,8-HxCDF	0.41	JIB	32		pg/L		12/16/21 15:00	12/17/21 16:40	
1,2,3,7,8-PeCDD	ND		32	0.087	pg/L		12/16/21 15:00	12/17/21 16:40	
1,2,3,7,8-PeCDF	0.34	JIB	32	0.062	pg/L		12/16/21 15:00	12/17/21 16:40	
1,2,3,7,8,9-HxCDD	ND		32	0.052			12/16/21 15:00	12/17/21 16:40	
1,2,3,7,8,9-HxCDF	0.42	JIB	32		pg/L		12/16/21 15:00	12/17/21 16:40	
2,3,4,6,7,8-HxCDF	ND		32		pg/L		12/16/21 15:00	12/17/21 16:40	
2,3,4,7,8-PeCDF	ND		32	0.050			12/16/21 15:00	12/17/21 16:40	
2,3,7,8-TCDD	ND		5.1		pg/L pg/L		12/16/21 15:00	12/17/21 16:40	
2,3,7,8-TCDF	ND		6.4	0.070			12/16/21 15:00	12/17/21 16:40	
OCDD			140	0.086			12/16/21 15:00	12/17/21 16:40	
OCDF		JIB	64	0.078			12/16/21 15:00	12/17/21 16:40	
Total HpCDD		JIB	32		pg/L		12/16/21 15:00	12/17/21 16:40	
			32	0.042			12/16/21 15:00	12/17/21 16:40	· · · · · · .
Total HyCDD		JIB	32	0.052			12/16/21 15:00	12/17/21 16:40	
Total HxCDD		JIB						12/17/21 16:40	
Total HxCDF		JIB	32		pg/L		12/16/21 15:00		·
Total PeCDD		JB	32	0.087			12/16/21 15:00	12/17/21 16:40	
Total PeCDF		JIB	32	0.056			12/16/21 15:00	12/17/21 16:40	
Total TCDD		JIB	6.4		pg/L		12/16/21 15:00	12/17/21 16:40	
Total TCDF	ND		6.4	0.070			12/16/21 15:00	12/17/21 16:40	
Total PCDD		IB	6.4		pg/L		12/16/21 15:00	12/17/21 16:40	
Total PCDF		JIB	6.4	0.074			12/16/21 15:00	12/17/21 16:40	
Total PCDD/PCDF	22	1	6.4	0.10	pg/L		12/16/21 15:00	12/17/21 16:40	•
Isotope Dilution	%Recovery	Qualifier	Limits				Prepared	Analyzed	Dil Fa
13C-1,2,3,4,6,7,8-HpCDD	58		23 - 140				12/16/21 15:00	12/17/21 16:40	
13C-1,2,3,4,6,7,8-HpCDF	56		28 - 143				12/16/21 15:00	12/17/21 16:40	
13C-1,2,3,4,7,8-HxCDD	60		32 - 141				12/16/21 15:00	12/17/21 16:40	
13C-1,2,3,4,7,8-HxCDF	60		26 - 152				12/16/21 15:00	12/17/21 16:40	
13C-1,2,3,4,7,8,9-HpCDF	51		26 - 138				12/16/21 15:00	12/17/21 16:40	
13C-1,2,3,6,7,8-HxCDD	64		28 - 130				12/16/21 15:00	12/17/21 16:40	
13C-1,2,3,6,7,8-HxCDF	61		26 - 123				12/16/21 15:00	12/17/21 16:40	
13C-1,2,3,7,8-PeCDD	51		25 - 181				12/16/21 15:00	12/17/21 16:40	
13C-1,2,3,7,8-PeCDF	53		24 - 185				12/16/21 15:00	12/17/21 16:40	
13C-1,2,3,7,8,9-HxCDD	61		28 - 130				12/16/21 15:00	12/17/21 16:40	
13C-1,2,3,7,8,9-HxCDF	55		29 - 147				12/16/21 15:00	12/17/21 16:40	
13C-2,3,4,6,7,8-HxCDF	59		28 - 136				12/16/21 15:00	12/17/21 16:40	
13C-2,3,4,7,8-PeCDF	54		21 - 178				12/16/21 15:00	12/17/21 16:40	
13C-2,3,7,8-TCDD	54		25 - 164				12/16/21 15:00	12/17/21 16:40	
13C-2,3,7,8-TCDF	52		24 - 169				12/16/21 15:00	12/17/21 16:40	
								12/17/21 16:40	
13C-OCDD	59		17 - 157				12/16/21 15:00	12/11/21 10.40	

Client: Eurofins Environment Testing Canada

Project/Site: P968398-PH9398

Client Sample ID: P968398-PH9398 1600848-BH2

Date Collected: 12/08/21 00:00

Date Received: 12/15/21 09:37

13C-OCDD

13C-OCDF

Job ID: 410-67026-1

Lab Sample ID: 410-67026-4

Matrix: Water

er

5

7

10

12

Analyte	Result	Qualifier	RL	EDL	Unit	D	Prepared	Analyzed	Dil Fa
1,2,3,4,6,7,8-HpCDD	1.8	JIB	26	0.21	pg/L		12/16/21 15:00	12/17/21 17:29	
1,2,3,4,6,7,8-HpCDF	0.24	JI	26	0.028	pg/L		12/16/21 15:00	12/17/21 17:29	
1,2,3,4,7,8-HxCDD	ND		26	0.046	pg/L		12/16/21 15:00	12/17/21 17:29	
1,2,3,4,7,8-HxCDF	ND		26	0.12	pg/L		12/16/21 15:00	12/17/21 17:29	
1,2,3,4,7,8,9-HpCDF	ND		26	0.037	pg/L		12/16/21 15:00	12/17/21 17:29	
1,2,3,6,7,8-HxCDD	ND		26	0.041	pg/L		12/16/21 15:00	12/17/21 17:29	
1,2,3,6,7,8-HxCDF	0.27	JIB	26	0.12	pg/L		12/16/21 15:00	12/17/21 17:29	
1,2,3,7,8-PeCDD	ND		26	0.11	pg/L		12/16/21 15:00	12/17/21 17:29	
1,2,3,7,8-PeCDF	0.40	JIB	26	0.050	pg/L		12/16/21 15:00	12/17/21 17:29	
1,2,3,7,8,9-HxCDD	0.38	JI	26	0.043	pg/L		12/16/21 15:00	12/17/21 17:29	
1,2,3,7,8,9-HxCDF	0.54	JIB	26	0.14	pg/L		12/16/21 15:00	12/17/21 17:29	
2,3,4,6,7,8-HxCDF	ND		26	0.11	pg/L		12/16/21 15:00	12/17/21 17:29	
2,3,4,7,8-PeCDF	0.37	JIB	26	0.042	pg/L		12/16/21 15:00	12/17/21 17:29	
2,3,7,8-TCDD	ND		4.2	0.086	pg/L		12/16/21 15:00	12/17/21 17:29	
2,3,7,8-TCDF	ND		5.3	0.055	pg/L		12/16/21 15:00	12/17/21 17:29	
OCDD	1.4	JIB	120	0.090	pg/L		12/16/21 15:00	12/17/21 17:29	
OCDF	ND		53	0.082	pg/L		12/16/21 15:00	12/17/21 17:29	
Total HpCDD	1.8	JIB	26	0.21	pg/L		12/16/21 15:00	12/17/21 17:29	
Total HpCDF	0.47	JIB	26	0.033	pg/L		12/16/21 15:00	12/17/21 17:29	
Total HxCDD	0.88	JIB	26	0.044	pg/L		12/16/21 15:00	12/17/21 17:29	
Total HxCDF	0.82	JIB	26	0.12	pg/L		12/16/21 15:00	12/17/21 17:29	
Total PeCDD	0.65	JIB	26	0.11	pg/L		12/16/21 15:00	12/17/21 17:29	
Total PeCDF	0.77	JIB	26	0.046	pg/L		12/16/21 15:00	12/17/21 17:29	
Total TCDD	1.1	JIB	5.3	0.086	pg/L		12/16/21 15:00	12/17/21 17:29	
Total TCDF	0.14	JIB	5.3	0.055	pg/L		12/16/21 15:00	12/17/21 17:29	
Total PCDD	5.8	IB	5.3	0.11	pg/L		12/16/21 15:00	12/17/21 17:29	
Total PCDF	2.2	JIB	5.3	0.067	pg/L		12/16/21 15:00	12/17/21 17:29	
Total PCDD/PCDF	8.0	I	5.3	0.087	pg/L		12/16/21 15:00	12/17/21 17:29	
sotope Dilution	%Recovery	Qualifier	Limits				Prepared	Analyzed	Dil Fa
13C-1,2,3,4,6,7,8-HpCDD	52		23 - 140				12/16/21 15:00	12/17/21 17:29	
13C-1,2,3,4,6,7,8-HpCDF	50		28 - 143				12/16/21 15:00	12/17/21 17:29	
13C-1,2,3,4,7,8-HxCDD	54		32 - 141				12/16/21 15:00	12/17/21 17:29	
13C-1,2,3,4,7,8-HxCDF	54		26 - 152				12/16/21 15:00	12/17/21 17:29	
13C-1,2,3,4,7,8,9-HpCDF	48		26 - 138				12/16/21 15:00	12/17/21 17:29	
13C-1,2,3,6,7,8-HxCDD	57		28 - 130				12/16/21 15:00	12/17/21 17:29	
13C-1,2,3,6,7,8-HxCDF	54		26 - 123				12/16/21 15:00	12/17/21 17:29	
13C-1,2,3,7,8-PeCDD	45		25 - 181				12/16/21 15:00	12/17/21 17:29	
13C-1,2,3,7,8-PeCDF	52		24 - 185				12/16/21 15:00	12/17/21 17:29	
13C-1,2,3,7,8,9-HxCDD	53		28 - 130				12/16/21 15:00	12/17/21 17:29	
13C-1,2,3,7,8,9-HxCDF	49		29 - 147				12/16/21 15:00	12/17/21 17:29	
13C-2,3,4,6,7,8-HxCDF	51		28 - 136				12/16/21 15:00	12/17/21 17:29	
13C-2,3,4,7,8-PeCDF	49		21 - 178				12/16/21 15:00	12/17/21 17:29	
13C-2,3,7,8-TCDD	50		25 <sub>-</sub> 164				12/16/21 15:00	12/17/21 17:29	
13C-2,3,7,8-TCDF	51		24 - 169				12/16/21 15:00	12/17/21 17:29	
100 2,0,1,0-1001	31		27-103				12/10/21 10:00	12/11/21 11.29	

12/16/21 15:00 12/17/21 17:29

12/17/21 17:29

12/16/21 15:00

17 - 157

17 - 157

60

Client: Eurofins Environment Testing Canada

Project/Site: P968398-PH9398

Client Sample ID: P968398-PH9398 1600846-tw2

#### Lab Sample ID: 410-67026-1

-						WHO 2	005	Method
		Qualifier		EDL		ND =	0	
Analyte	Result		RL		Unit	TEF	TEQ	
1,2,3,4,6,7,8-HpCDD	ND		31	0.31	pg/L	0.01	0.00	1613B
1,2,3,4,6,7,8-HpCDF	0.37	JI	31	0.029	pg/L	0.01	0.0037	1613B
1,2,3,4,7,8-HxCDD	ND		31	0.048	pg/L	0.1	0.00	1613B
1,2,3,4,7,8-HxCDF	0.48	JIB	31	0.16	pg/L	0.1	0.048	1613B
1,2,3,4,7,8,9-HpCDF	ND		31	0.043	pg/L	0.01	0.00	1613B
1,2,3,6,7,8-HxCDD	0.23	JIB	31	0.046	pg/L	0.1	0.023	1613B
1,2,3,6,7,8-HxCDF	ND		31	0.15	pg/L	0.1	0.00	1613B
1,2,3,7,8-PeCDD	ND		31	0.075	pg/L	1	0.00	1613B
1,2,3,7,8-PeCDF	0.56	JIB	31	0.10	pg/L	0.03	0.017	1613B
1,2,3,7,8,9-HxCDD	0.26	JI	31	0.043	pg/L	0.1	0.026	1613B
1,2,3,7,8,9-HxCDF	0.54	JIB	31	0.18	pg/L	0.1	0.054	1613B
2,3,4,6,7,8-HxCDF	ND		31	0.14	pg/L	0.1	0.00	1613B
2,3,4,7,8-PeCDF	ND		31	0.083	pg/L	0.3	0.00	1613B
2,3,7,8-TCDD	0.19	JI	5.0	0.10	pg/L	1	0.19	1613B
2,3,7,8-TCDF	ND		6.2	0.051	pg/L	0.1	0.00	1613B
OCDD	2.5	JIB	140	0.075	pg/L	0.0003	0.00075	1613B
OCDF	ND		62	0.071	pg/L	0.0003	0.00	1613B
						WHO 2	005	
						ND =	0	
Analyte	Result	Qualifier	NONE	NONE	Unit	TEF	TEQ	Method

#### Client Sample ID: P968398-PH9398 1600847-tw3

Total Toxic Dioxins and Furans

-						WHO 2	2005	
						ND =		
Analyte	Result	Qualifier	RL	EDL	Unit	TEF	TEQ	Method
1,2,3,4,6,7,8-HpCDD	1.3	JIB	26	0.060	pg/L	0.01	0.013	1613B
1,2,3,4,6,7,8-HpCDF	ND		26	0.025	pg/L	0.01	0.00	1613B
1,2,3,4,7,8-HxCDD	ND		26	0.042	pg/L	0.1	0.00	1613B
1,2,3,4,7,8-HxCDF	ND		26	0.026	pg/L	0.1	0.00	1613B
1,2,3,4,7,8,9-HpCDF	ND		26	0.036	pg/L	0.01	0.00	1613B
1,2,3,6,7,8-HxCDD	ND		26	0.038	pg/L	0.1	0.00	1613B
1,2,3,6,7,8-HxCDF	ND		26	0.027	pg/L	0.1	0.00	1613B
1,2,3,7,8-PeCDD	ND		26	0.092	pg/L	1	0.00	1613B
1,2,3,7,8-PeCDF	0.51	JIB	26	0.049	pg/L	0.03	0.015	1613B
1,2,3,7,8,9-HxCDD	ND		26	0.037	pg/L	0.1	0.00	1613B
1,2,3,7,8,9-HxCDF	ND		26	0.033	pg/L	0.1	0.00	1613B
2,3,4,6,7,8-HxCDF	ND		26	0.026	pg/L	0.1	0.00	1613B
2,3,4,7,8-PeCDF	ND		26	0.037	pg/L	0.3	0.00	1613B
2,3,7,8-TCDD	0.13	JI	4.1	0.078	pg/L	1	0.13	1613B
2,3,7,8-TCDF	ND		5.2	0.054	pg/L	0.1	0.00	1613B
OCDD	ND		110	0.060	pg/L	0.0003	0.00	1613B
OCDF	0.087	JIB	52	0.057	pg/L	0.0003	0.000026	1613B

pg/L

#### TEF Reference:

WHO 2005 = World Health Organization (WHO) 2005 TEF, Dioxins, Furans and PCB Congeners

Job ID: 410-67026-1

TEQ

Lab Sample ID: 410-67026-2

Job ID: 410-67026-1

Client: Eurofins Environment Testing Canada

Project/Site: P968398-PH9398

#### Client Sample ID: P968398-PH9398 1600847-tw3 (Continued)

#### Lab Sample ID: 410-67026-2

						WHO 2005		
			ND = 0					
Analyte	Result	Qualifier	NONE	NONE	Unit	TEF	TEQ	Method
Total Toxic Dioxins and Furans					pg/L		0.16	TEQ

#### Client Sample ID: P968398-PH9398 1600848-BH1

Client Sample ID: P968398-PH9398 1600848-BH2

#### Lab Sample ID: 410-67026-3

				RL EDL L		WHO 20		
Analyte	Result	Qualifier	RL		Unit	TEF	TEQ	Method
1,2,3,4,6,7,8-HpCDD	1.9	JIB	32	0.31	pg/L	0.01	0.019	1613B
1,2,3,4,6,7,8-HpCDF	0.25	JI	32	0.034	pg/L	0.01	0.0025	1613B
1,2,3,4,7,8-HxCDD	0.66	JI	32	0.052	pg/L	0.1	0.066	1613B
1,2,3,4,7,8-HxCDF	ND		32	0.12	pg/L	0.1	0.00	1613B
1,2,3,4,7,8,9-HpCDF	ND		32	0.050	pg/L	0.01	0.00	1613B
1,2,3,6,7,8-HxCDD	ND		32	0.053	pg/L	0.1	0.00	1613B
1,2,3,6,7,8-HxCDF	0.41	JIB	32	0.12	pg/L	0.1	0.041	1613B
1,2,3,7,8-PeCDD	ND		32	0.087	pg/L	1	0.00	1613B
1,2,3,7,8-PeCDF	0.34	JIB	32	0.062	pg/L	0.03	0.010	1613B
1,2,3,7,8,9-HxCDD	ND		32	0.052	pg/L	0.1	0.00	1613B
1,2,3,7,8,9-HxCDF	0.42	JIB	32	0.13	pg/L	0.1	0.042	1613B
2,3,4,6,7,8-HxCDF	ND		32	0.12	pg/L	0.1	0.00	1613B
2,3,4,7,8-PeCDF	ND		32	0.050	pg/L	0.3	0.00	1613B
2,3,7,8-TCDD	ND		5.1	0.10	pg/L	1	0.00	1613B
2,3,7,8-TCDF	ND		6.4	0.070	pg/L	0.1	0.00	1613B
OCDD	14	JB	140	0.086	pg/L	0.0003	0.0042	1613B
OCDF	0.82	JIB	64	0.078	pg/L	0.0003	0.00025	1613B
						WHO 2	005	
						ND =	0	
Analyte	Result	Qualifier	NONE	NONE	Unit	TEF	TEQ	Method
Total Toxic Dioxins and Furans					pg/L		0.18	TEQ

#### Total Toxic Dioxins and Furans pg/L

#### Lab Sample ID: 410-67026-4

						WHO 20		
						ND = 0		
Analyte	Result	Qualifier	RL	EDL	Unit	TEF	TEQ	Method
1,2,3,4,6,7,8-HpCDD	1.8	JIB	26	0.21	pg/L	0.01	0.018	1613B
1,2,3,4,6,7,8-HpCDF	0.24	JI	26	0.028	pg/L	0.01	0.0024	1613B
1,2,3,4,7,8-HxCDD	ND		26	0.046	pg/L	0.1	0.00	1613B
1,2,3,4,7,8-HxCDF	ND		26	0.12	pg/L	0.1	0.00	1613B
1,2,3,4,7,8,9-HpCDF	ND		26	0.037	pg/L	0.01	0.00	1613B
1,2,3,6,7,8-HxCDD	ND		26	0.041	pg/L	0.1	0.00	1613B
1,2,3,6,7,8-HxCDF	0.27	JIB	26	0.12	pg/L	0.1	0.027	1613B
1,2,3,7,8-PeCDD	ND		26	0.11	pg/L	1	0.00	1613B
1,2,3,7,8-PeCDF	0.40	JIB	26	0.050	pg/L	0.03	0.012	1613B
1,2,3,7,8,9-HxCDD	0.38	JI	26	0.043	pg/L	0.1	0.038	1613B
1,2,3,7,8,9-HxCDF	0.54	JIB	26	0.14	pg/L	0.1	0.054	1613B
2,3,4,6,7,8-HxCDF	ND		26	0.11	pg/L	0.1	0.00	1613B

#### TEF Reference:

WHO 2005 = World Health Organization (WHO) 2005 TEF, Dioxins, Furans and PCB Congeners

Eurofins Lancaster Laboratories Env, LLC

Page 10 of 22

12/21/2021

#### **Toxicity Summary**

Client: Eurofins Environment Testing Canada

Project/Site: P968398-PH9398

Total Toxic Dioxins and Furans

Job ID: 410-67026-1

#### Lab Sample ID: 410-67026-4

0.26

**TEQ** 

#### Client Sample ID: P968398-PH9398 1600848-BH2 (Continued)

		Qualifier				WHO 20	005	
				EDL		ND =		
Analyte	Result		RL		Unit	TEF	TEF TEQ	Method
2,3,4,7,8-PeCDF	0.37	JIB	26	0.042	pg/L	0.3	0.11	1613B
2,3,7,8-TCDD	ND		4.2	0.086	pg/L	1	0.00	1613B
2,3,7,8-TCDF	ND		5.3	0.055	pg/L	0.1	0.00	1613B
OCDD	1.4	JIB	120	0.090	pg/L	0.0003	0.00042	1613B
OCDF	ND		53	0.082	pg/L	0.0003	0.00	1613B
						WHO 20	005	
						ND =	0	
Analyte	Result	Qualifier	NONE	NONE	Unit	TEF	TEQ	Method

pg/L

TEF Reference:

WHO 2005 = World Health Organization (WHO) 2005 TEF, Dioxins, Furans and PCB Congeners

Client: Eurofins Environment Testing Canada

MB MB

MB MB

Project/Site: P968398-PH9398

Method: 1613B - 2,3,7,8-TCDD Only (Drinking Waters)

Lab Sample ID: MB 410-206460/1-A

**Matrix: Water** 

13C-OCDF

Analysis Batch: 206661

Client Sample ID: Method Blank
Prep Type: Total/NA

Prep Batch: 206460

	MD	MID							
Analyte	Result	Qualifier	RL	EDL	Unit	D	Prepared	Analyzed	Dil Fac
1,2,3,4,6,7,8-HpCDD	2.21	JI	25	0.29	pg/L		12/16/21 15:00	12/17/21 14:11	1
1,2,3,4,6,7,8-HpCDF	ND		25	0.028	pg/L		12/16/21 15:00	12/17/21 14:11	1
1,2,3,4,7,8-HxCDD	ND		25	0.047	pg/L		12/16/21 15:00	12/17/21 14:11	1
1,2,3,4,7,8-HxCDF	0.713	JI	25	0.071	pg/L		12/16/21 15:00	12/17/21 14:11	1
1,2,3,4,7,8,9-HpCDF	0.526	J	25	0.040	pg/L		12/16/21 15:00	12/17/21 14:11	1
1,2,3,6,7,8-HxCDD	0.388	JI	25	0.044	pg/L		12/16/21 15:00	12/17/21 14:11	1
1,2,3,6,7,8-HxCDF	0.267	JI	25	0.073	pg/L		12/16/21 15:00	12/17/21 14:11	1
1,2,3,7,8-PeCDD	0.495	JI	25	0.076	pg/L		12/16/21 15:00	12/17/21 14:11	1
1,2,3,7,8-PeCDF	0.763	JI	25	0.071	pg/L		12/16/21 15:00	12/17/21 14:11	1
1,2,3,7,8,9-HxCDD	ND		25	0.049	pg/L		12/16/21 15:00	12/17/21 14:11	1
1,2,3,7,8,9-HxCDF	0.907	J	25	0.090	pg/L		12/16/21 15:00	12/17/21 14:11	1
2,3,4,6,7,8-HxCDF	0.647	JI	25	0.079	pg/L		12/16/21 15:00	12/17/21 14:11	1
2,3,4,7,8-PeCDF	0.426	JI	25	0.065	pg/L		12/16/21 15:00	12/17/21 14:11	1
2,3,7,8-TCDD	ND		4.0	0.13	pg/L		12/16/21 15:00	12/17/21 14:11	1
2,3,7,8-TCDF	0.138	JI	5.0	0.059	pg/L		12/16/21 15:00	12/17/21 14:11	1
OCDD	1.54	JI	110	0.076	pg/L		12/16/21 15:00	12/17/21 14:11	1
OCDF	0.984	JI	50	0.063	pg/L		12/16/21 15:00	12/17/21 14:11	1
Total HpCDD	2.21	JI	25	0.29	pg/L		12/16/21 15:00	12/17/21 14:11	1
Total HpCDF	0.526	J	25	0.034	pg/L		12/16/21 15:00	12/17/21 14:11	1
Total HxCDD	1.35	JI	25	0.047	pg/L		12/16/21 15:00	12/17/21 14:11	1
Total HxCDF	2.91	JI	25	0.078	pg/L		12/16/21 15:00	12/17/21 14:11	1
Total PeCDD	0.495	JI	25	0.076	pg/L		12/16/21 15:00	12/17/21 14:11	1
Total PeCDF	1.60	JI	25	0.068	pg/L		12/16/21 15:00	12/17/21 14:11	1
Total TCDD	0.923	JI	5.0	0.13	pg/L		12/16/21 15:00	12/17/21 14:11	1
Total TCDF	0.733	JI	5.0	0.059	pg/L		12/16/21 15:00	12/17/21 14:11	1
Total PCDD	6.52	I	5.0	0.12	pg/L		12/16/21 15:00	12/17/21 14:11	1
Total PCDF	6.75	1	5.0	0.060	pg/L		12/16/21 15:00	12/17/21 14:11	1
Total PCDD/PCDF	ND		5.0	0.092	pg/L		12/16/21 15:00	12/17/21 14:11	1

Isotope Dilution	%Recovery	Qualifier	Limits	Prepared	Analyzed	Dil Fac
13C-1,2,3,4,6,7,8-HpCDD	62		23 - 140	12/16/21 15:00	12/17/21 14:11	1
13C-1,2,3,4,6,7,8-HpCDF	66		28 - 143	12/16/21 15:00	12/17/21 14:11	1
13C-1,2,3,4,7,8-HxCDD	65		32 - 141	12/16/21 15:00	12/17/21 14:11	1
13C-1,2,3,4,7,8-HxCDF	67		26 - 152	12/16/21 15:00	12/17/21 14:11	1
13C-1,2,3,4,7,8,9-HpCDF	59		26 - 138	12/16/21 15:00	12/17/21 14:11	1
13C-1,2,3,6,7,8-HxCDD	68		28 - 130	12/16/21 15:00	12/17/21 14:11	1
13C-1,2,3,6,7,8-HxCDF	70		26 - 123	12/16/21 15:00	12/17/21 14:11	1
13C-1,2,3,7,8-PeCDD	53		25 - 181	12/16/21 15:00	12/17/21 14:11	1
13C-1,2,3,7,8-PeCDF	62		24 - 185	12/16/21 15:00	12/17/21 14:11	1
13C-1,2,3,7,8,9-HxCDD	59		28 - 130	12/16/21 15:00	12/17/21 14:11	1
13C-1,2,3,7,8,9-HxCDF	57		29 - 147	12/16/21 15:00	12/17/21 14:11	1
13C-2,3,4,6,7,8-HxCDF	56		28 - 136	12/16/21 15:00	12/17/21 14:11	1
13C-2,3,4,7,8-PeCDF	54		21 - 178	12/16/21 15:00	12/17/21 14:11	1
13C-2,3,7,8-TCDD	56		25 - 164	12/16/21 15:00	12/17/21 14:11	1
13C-2,3,7,8-TCDF	55		24 - 169	12/16/21 15:00	12/17/21 14:11	1
13C-OCDD	67		17 - 157	12/16/21 15:00	12/17/21 14:11	1

Eurofins Lancaster Laboratories Env, LLC

12/21/2021

12/16/21 15:00 12/17/21 14:11

17 - 157

9

6

8

9

1 4

Job ID: 410-67026-1

Client: Eurofins Environment Testing Canada

Project/Site: P968398-PH9398

#### Method: 1613B - 2,3,7,8-TCDD Only (Drinking Waters) (Continued)

Lab Sample ID: LCS 410-206460/2-A	Client Sample ID: Lab Control Sample
Matrix: Water	Prep Type: Total/NA
Analysis Batch: 206661	Prep Batch: 206460

	Spike	LCS	LCS				%Rec.	
Analyte	Added	Result	Qualifier	Unit	D	%Rec	Limits	
1,2,3,4,6,7,8-HpCDD	1000	987		pg/L		99	70 - 140	
1,2,3,4,6,7,8-HpCDF	1000	951		pg/L		95	82 _ 122	
1,2,3,4,7,8-HxCDD	1000	1000		pg/L		100	70 - 164	
1,2,3,4,7,8-HxCDF	1000	944		pg/L		94	72 _ 134	
1,2,3,4,7,8,9-HpCDF	1000	989		pg/L		99	78 <sub>-</sub> 138	
1,2,3,6,7,8-HxCDD	1000	955		pg/L		96	76 - 134	
1,2,3,6,7,8-HxCDF	1000	954		pg/L		95	84 - 130	
1,2,3,7,8-PeCDD	1000	1080		pg/L		108	70 - 142	
1,2,3,7,8-PeCDF	1000	1050		pg/L		105	80 _ 134	
1,2,3,7,8,9-HxCDD	1000	963		pg/L		96	64 - 162	
1,2,3,7,8,9-HxCDF	1000	975		pg/L		97	78 - 130	
2,3,4,6,7,8-HxCDF	1000	956		pg/L		96	70 - 156	
2,3,4,7,8-PeCDF	1000	1030		pg/L		103	68 - 160	
2,3,7,8-TCDD	200	176		pg/L		88	67 _ 158	
2,3,7,8-TCDF	200	203		pg/L		101	75 <sub>-</sub> 158	
OCDD	2000	1950		pg/L		98	78 <sub>-</sub> 144	
OCDF	2000	1990		pg/L		99	63 _ 170	

				 F 3: -	
	LCS	LCS			
lsotope Dilution	%Recovery	Qualifier	Limits		
13C-1,2,3,4,6,7,8-HpCDD	70		26 - 166		
13C-1,2,3,4,6,7,8-HpCDF	69		21 - 158		
13C-1,2,3,4,7,8-HxCDD	69		21 - 193		
13C-1,2,3,4,7,8-HxCDF	78		19 - 202		
13C-1,2,3,4,7,8,9-HpCDF	63		20 - 186		
13C-1,2,3,6,7,8-HxCDD	73		25 - 163		
13C-1,2,3,6,7,8-HxCDF	81		21 - 159		
13C-1,2,3,7,8-PeCDD	64		21 - 227		
13C-1,2,3,7,8-PeCDF	83		21 - 192		
13C-1,2,3,7,8,9-HxCDD	73		25 - 163		
13C-1,2,3,7,8,9-HxCDF	67		17 - 205		
13C-2,3,4,6,7,8-HxCDF	74		22 - 176		
13C-2,3,4,7,8-PeCDF	71		13 - 328		
13C-2,3,7,8-TCDD	71		20 - 175		
13C-2,3,7,8-TCDF	72		22 - 152		
13C-OCDD	76		13 - 199		
13C-OCDF	67		13 - 199		

2

3

6

8

10

11

#### **QC Association Summary**

Client: Eurofins Environment Testing Canada

Project/Site: P968398-PH9398

Job ID: 410-67026-1

#### **Specialty Organics**

#### **Prep Batch: 206460**

Lab Sample ID	Client Sample ID	Prep Type	Matrix	Method	Prep Batch
410-67026-1	P968398-PH9398 1600846-tw2	Total/NA	Water	1613B	
410-67026-2	P968398-PH9398 1600847-tw3	Total/NA	Water	1613B	
410-67026-3	P968398-PH9398 1600848-BH1	Total/NA	Water	1613B	
410-67026-4	P968398-PH9398 1600848-BH2	Total/NA	Water	1613B	
MB 410-206460/1-A	Method Blank	Total/NA	Water	1613B	
LCS 410-206460/2-A	Lab Control Sample	Total/NA	Water	1613B	

#### Analysis Batch: 206661

Lab Sample ID	Client Sample ID	Prep Type	Matrix	Method	Prep Batch
410-67026-1	P968398-PH9398 1600846-tw2	Total/NA	Water	1613B	206460
410-67026-2	P968398-PH9398 1600847-tw3	Total/NA	Water	1613B	206460
410-67026-3	P968398-PH9398 1600848-BH1	Total/NA	Water	1613B	206460
410-67026-4	P968398-PH9398 1600848-BH2	Total/NA	Water	1613B	206460
MB 410-206460/1-A	Method Blank	Total/NA	Water	1613B	206460
LCS 410-206460/2-A	Lab Control Sample	Total/NA	Water	1613B	206460

Client: Eurofins Environment Testing Canada

Project/Site: P968398-PH9398

Date Received: 12/15/21 09:37

Client Sample ID: P968398-PH9398 1600846-tw2

Date Collected: 12/08/21 00:00

Lab Sample ID: 410-67026-1

**Matrix: Water** 

	Batch	Batch		Dilution	Batch	Prepared		
Prep Type	Туре	Method	Run	Factor	Number	or Analyzed	Analyst	Lab
Total/NA	Prep	1613B			206460	12/16/21 15:00	CPV9	ELLE
Total/NA	Analysis	1613B		1	206661	12/17/21 14:59	UA2A	ELLE

Client Sample ID: P968398-PH9398 1600847-tw3

Lab Sample ID: 410-67026-2

**Matrix: Water** 

Date Collected: 12/08/21 00:00 Date Received: 12/15/21 09:37

	Batch	Batch		Dilution	Batch	Prepared		
Prep Type	Туре	Method	Run	Factor	Number	or Analyzed	Analyst	Lab
Total/NA	Prep	1613B			206460	12/16/21 15:00	CPV9	ELLE
Total/NA	Analysis	1613B		1	206661	12/17/21 15:51	UA2A	ELLE

Client Sample ID: P968398-PH9398 1600848-BH1

Lab Sample ID: 410-67026-3

**Matrix: Water** 

Date Collected: 12/08/21 00:00 Date Received: 12/15/21 09:37

	Batch	Batch		Dilution	Batch	Prepared		
Prep Type	Type	Method	Run	Factor	Number	or Analyzed	Analyst	Lab
Total/NA	Prep	1613B			206460	12/16/21 15:00	CPV9	ELLE
Total/NA	Analysis	1613B		1	206661	12/17/21 16:40	UA2A	ELLE

Client Sample ID: P968398-PH9398 1600848-BH2

1613B

Analysis

Lab Sample ID: 410-67026-4

**Matrix: Water** 

Date Collected: 12/08/21 00:00 Date Received: 12/15/21 09:37

Batch Batch Dilution Batch Prepared Method Prep Type Type Run Factor Number or Analyzed Analyst Lab Total/NA Prep 1613B 206460 12/16/21 15:00 CPV9 **ELLE** 

1

206661

12/17/21 17:29

UA2A

**ELLE** 

Laboratory References:

Total/NA

ELLE = Eurofins Lancaster Laboratories Env, LLC, 2425 New Holland Pike, Lancaster, PA 17601, TEL (717)656-2300

Client: Eurofins Environment Testing Canada

Project/Site: P968398-PH9398

Method: 1613B - 2,3,7,8-TCDD Only (Drinking Waters)

Prep Type: Total/NA

Matrix. Water								Fieb Type	. IOtal/N/		
		Percent Isotope Dilution Recovery (Acceptance Limits)									
		HpCDD	HpCDF	HxCDD	HxCDF	HpCDF2	HxDD	HxDF	PeCDD		
Lab Sample ID	Client Sample ID	(23-140)	(28-143)	(32-141)	(26-152)	(26-138)	(28-130)	(26-123)	(25-181)		
410-67026-1	P968398-PH9398 1600846-tw2	68	64	70	71	57	71	72	59		
410-67026-2	P968398-PH9398 1600847-tw3	68	67	70	68	61	74	72	60		
410-67026-3	P968398-PH9398 1600848-BH1	58	56	60	60	51	64	61	51		
410-67026-4	P968398-PH9398 1600848-BH2	52	50	54	54	48	57	54	45		
MB 410-206460/1-A	Method Blank	62	66	65	67	59	68	70	53		
		Percent Isotope Dilution Recovery (Acceptance Limits)									
		PeCDF	13CHxCD	HxCF	13CHxCF	PeCF	TCDD	TCDF	OCDD		
Lab Sample ID	Client Sample ID	(24-185)	(28-130)	(29-147)	(28-136)	(21-178)	(25-164)	(24-169)	(17-157)		
410-67026-1	P968398-PH9398 1600846-tw2	64	71	63	68	63	67	64	69		
410-67026-2	P968398-PH9398 1600847-tw3	62	70	63	68	62	64	59	75		
410-67026-3	P968398-PH9398 1600848-BH1	53	61	55	59	54	54	52	59		
410-67026-4	P968398-PH9398 1600848-BH2	52	53	49	51	49	50	51	60		
MB 410-206460/1-A	Method Blank	62	59	57	56	54	56	55	67		
			Pe	ercent Isotop	e Dilution Re	covery (Acc	eptance Limi	ts)			
		OCDF									
Lab Sample ID	Client Sample ID	(17-157)									
410-67026-1	P968398-PH9398 1600846-tw2	59									
410-67026-2	P968398-PH9398 1600847-tw3	64									

52

52

60

**Surrogate Legend** 

MB 410-206460/1-A

410-67026-3

410-67026-4

HpCDD = 13C-1,2,3,4,6,7,8-HpCDD

HpCDF = 13C-1,2,3,4,6,7,8-HpCDF

HxCDD = 13C-1,2,3,4,7,8-HxCDD

HxCDF = 13C-1,2,3,4,7,8-HxCDF

HpCDF2 = 13C-1,2,3,4,7,8,9-HpCDF

HxDD = 13C-1,2,3,6,7,8-HxCDD

HxDF = 13C-1,2,3,6,7,8-HxCDF

PeCDD = 13C-1,2,3,7,8-PeCDD

PeCDF = 13C-1,2,3,7,8-PeCDF

13CHxCD = 13C-1,2,3,7,8,9-HxCDD

HxCF = 13C-1,2,3,7,8,9-HxCDF

13CHxCF = 13C-2,3,4,6,7,8-HxCDF

PeCF = 13C-2,3,4,7,8-PeCDF TCDD = 13C-2,3,7,8-TCDD

TCDF = 13C-2,3,7,8-TCDF

OCDD = 13C-OCDD

OCDF = 13C-OCDF

Method: 1613B - 2,3,7,8-TCDD Only (Drinking Waters)

P968398-PH9398 1600848-BH1

P968398-PH9398 1600848-BH2

Method Blank

**Matrix: Water** Prep Type: Total/NA

		Percent Isotope Dilution Recovery (Acceptance Limits)									
		HpCDD	HpCDF	HxCDD	HxCDF	HpCDF2	HxDD	HxDF	PeCDD		
Lab Sample ID	Client Sample ID	(26-166)	(21-158)	(21-193)	(19-202)	(20-186)	(25-163)	(21-159)	(21-227)		
LCS 410-206460/2-A	Lab Control Sample	70	69	69	78	63	73	81	64		

Eurofins Lancaster Laboratories Env, LLC

Page 16 of 22

Job ID: 410-67026-1

#### **Isotope Dilution Summary**

Client: Eurofins Environment Testing Canada

Project/Site: P968398-PH9398

Method: 1613B - 2,3,7,8-TCDD Only (Drinking Waters) (Continued)

Matrix: Water Prep Type: Total/NA

		Pe	ercent Isotop	e Dilution Re	covery (Acc	eptance Limi	ts)	
	PeCDF	13CHxCD	HxCF	13CHxCF	PeCF	TCDD	TCDF	OCDD
Client Sample ID	(21-192)	(25-163)	(17-205)	(22-176)	(13-328)	(20-175)	(22-152)	(13-199)
Lab Control Sample	83	73	67	74	71	71	72	76
	OCDF	Pe	ercent Isotop	e Dilution Re	covery (Acce	eptance Limi	ts)	
Client Sample ID	(13-199)							
Lab Control Sample	67							
	Lab Control Sample  Client Sample ID	Client Sample ID (21-192) Lab Control Sample 83  OCDF Client Sample ID (13-199)	PeCDF   13CHxCD   (21-192)   (25-163)	PeCDF   13CHxCD   HxCF     Client Sample ID   (21-192)   (25-163)   (17-205)     Lab Control Sample   83   73   67     Percent Isotop     OCDF     Client Sample ID   (13-199)	PeCDF   13CHxCD   HxCF   13CHxCF     Client Sample ID   (21-192)   (25-163)   (17-205)   (22-176)     Lab Control Sample   83   73   67   74     Percent Isotope Dilution Re OCDF     Client Sample ID   (13-199)	PeCDF   13CHxCD   HxCF   13CHxCF   PeCF	PeCDF   13CHxCD   HxCF   13CHxCF   PeCF   TCDD	Client Sample ID         (21-192)         (25-163)         (17-205)         (22-176)         (13-328)         (20-175)         (22-152)           Lab Control Sample         83         73         67         74         71         71         72           Percent Isotope Dilution Recovery (Acceptance Limits)           OCDF           Client Sample ID         (13-199)

HpCDF = 13C-1,2,3,4,6,7,8-HpCDF

HxCDD = 13C-1,2,3,4,7,8-HxCDD

HxCDF = 13C-1,2,3,4,7,8-HxCDF

HpCDF2 = 13C-1,2,3,4,7,8,9-HpCDF

HxDD = 13C-1,2,3,6,7,8-HxCDD

HxDF = 13C-1,2,3,6,7,8-HxCDF

PeCDD = 13C-1,2,3,7,8-PeCDD

PeCDF = 13C-1,2,3,7,8-PeCDF

13CHxCD = 13C-1,2,3,7,8,9-HxCDD

HxCF = 13C-1,2,3,7,8,9-HxCDF

13CHxCF = 13C-2,3,4,6,7,8-HxCDF

PeCF = 13C-2,3,4,7,8-PeCDF

TCDD = 13C-2,3,7,8-TCDD

TCDF = 13C-2,3,7,8-TCDF

OCDD = 13C-OCDD

OCDF = 13C-OCDF

Job ID: 410-67026-1

- 5

0

10

11

12

12/21/2021

#### **Accreditation/Certification Summary**

Client: Eurofins Environment Testing Canada

Project/Site: P968398-PH9398

Job ID: 410-67026-1

#### Laboratory: Eurofins Lancaster Laboratories Env, LLC

All accreditations/certifications held by this laboratory are listed. Not all accreditations/certifications are applicable to this report.

Authority	Program	Identification Number	<b>Expiration Date</b>
A2LA	Dept. of Defense ELAP	1.01	11-30-22
A2LA	ISO/IEC 17025	0001.01	11-30-22
Alaska	State	PA00009	06-30-22
Alaska (UST)	State	17-027	02-28-22
Arizona	State	AZ0780	03-12-22
Arkansas DEQ	State	88-0660	08-10-22
California	State	2792	02-02-22
Colorado	State	PA00009	06-30-22
Connecticut	State	PH-0746	06-30-23
DE Haz. Subst. Cleanup Act (HSCA)	State	019-006 (PA cert)	01-31-22
Delaware (DW)	State	N/A	02-01-22
Florida	NELAP	E87997	06-30-22
Georgia (DW)	State	C048	01-31-22
Hawaii	State	N/A	01-31-22
Illinois	NELAP	200027	01-31-23
lowa	State	361	03-02-22
Kansas	NELAP	E-10151	10-31-22
Kentucky (DW)	State	KY90088	01-01-22
Kentucky (UST)	State	1.01	11-30-22
Kentucky (WW)	State	KY90088	12-31-21
Louisiana	NELAP	02055	06-30-22
Maine	State	2019012	03-12-22
Maryland	State	100	06-30-22
Massachusetts	State	M-PA009	06-30-22
Michigan	State	9930	01-31-22
Minnesota	NELAP	042-999-487	12-31-22
	State	450	
Missouri			01-31-25
Montana (DW)	State	0098 NE 00 20 47	01-01-22
Nebraska	State	NE-OS-32-17	01-31-22
New Hampshire	NELAP	2730	01-10-22
New Jersey	NELAP	PA011	06-30-22
New York	NELAP	10670	04-01-22
North Carolina (DW)	State	42705	07-31-22
North Carolina (WW/SW)	State	521	12-31-21
North Dakota	State	R-205	01-31-22
Oklahoma	NELAP	R-205	08-31-22
Oregon	NELAP	PA200001	09-11-22
PALA	Canada	1978	09-16-24
Pennsylvania	NELAP	36-00037	01-31-22
Rhode Island	State	LAO00338	01-31-22
South Carolina	State	89002002	01-31-22
Tennessee	State	02838	01-31-22
Texas	NELAP	T104704194-21-40	08-31-22
Utah	NELAP	PA000092019-16	03-01-22
Vermont	State	VT - 36037	10-28-22
Virginia	NELAP	460182	06-14-22
Washington	State	C457	04-12-22
West Virginia (DW)	State	9906 C	12-31-21
West Virginia DEP	State	055	12-31-21
Wyoming	State	8TMS-L	01-31-22

4

6

8

9

11

10

#### **Accreditation/Certification Summary**

Client: Eurofins Environment Testing Canada

Project/Site: P968398-PH9398

#### **Laboratory: Eurofins Lancaster Laboratories Env, LLC (Continued)**

All accreditations/certifications held by this laboratory are listed. Not all accreditations/certifications are applicable to this report.

Authority	Program	Identification Number	<b>Expiration Date</b>
Wyoming (UST)	A2LA	1.01	11-30-22

Job ID: 410-67026-1



#### STANDARD CHAIN-OF-CUSTODY

146 Colonnade Road, Unit #8, Ottawa, ON, K2E 7Y1 - Phone: 613-727-5692, Fax: 613-727-5222

180000	M HANG BORN

CLIENT INFORMA	ION							INVOI	CE IIV	FURIV	IATIO	IN (SAI	IVIE A	12 CTI	EINI	- 111	ARRIBAN	MARIN BAN	WELL BURGER STORE CORE AND LOS
Company: EUTOLIOI OHOUG					ı,	×.	Compan	y:							Fax:	41	0-67026	5 Chair	n of Custody
Contact:							Contact								Email:	#1:			
Address:							Address	:							Emall:	#2:			
Telephone:	Cell:						Telepho	ne:							PO #:				
Email: #1:											RE	GULA	TION	/GUI	DELIN	IE RE	QUIRE	D	
Email: #2:								Sanitary	Sewer, C	ity:				_		O. Re	eg 153		
Project: 1968398 - PH 4398	-	Quote #	:					Storm Se	wer, City	/:				_			esults from to		Table #, Coarse / Fine, Surface / subsurface
TURN-AROUND TIME (Bus	iness Days	)						ODWSO	G (Use D	W CoC If a	nalyzing	drinking w	vater)		Record o	of Site Con i3/04. Ana	ndition (RSC) alysis of full p	) under	Type: Com-ind / Res-Park / Agri / GW / All Other / Sediment
1 Day* (100%) 2 Day** (50%)	3-5 Days (25%)			5-7 Da	ys (Stand	tard)		PWQO								list Yes [	only No		
Please contact Lab in advance to determin *For results reported after rush due date, surcharges will apply			12:00 - 50	1%.				O.Reg 34	17					Ī		O. Reg	406 Ex	cess So	ils
° For results reported after rush due date, surcharges will appl								Other: _							Та	ble #			n/Strat/Ceiling/mSPLP Leachate
						E -  8										'			s-Park /Agri/All Other ace /Subsurface
The optimal temperature conditions during transport should be less than 10°C. Sai	nple(s) Sampl	e Details																	
cannot be frozen, unless otherwise indicated or agreed upon with the Laboratory		ltered>								<b>S</b>							-		RN# (Lab Use Only)
that this COC is not to be used for drinking water samples. The COC must be com upon submission of the samples, there will be a \$25 surcharge if required informa-			_	1	O.Re	g.153 par	ameters	<u>-<u>i</u></u>	T	102							1 1		(Lab ose Only)
missing (required fields are shaded in grey).	ţ	ner3				19-11		l ga		ACKIN LICKY									
	<u>₹</u>	ıţ	7	31-				ĕ	out	18 A									
	Sample Matrix	# of Containers	PHC F1 - F4	втех	VOCs	PAHs	ğ	Metals + Inorga	Metals only	XY									
Sample ID Date/Time Collected			<u> </u>	<u>E</u>	>_	à	2	Σ	Σ								+		
(600846-tw2 08 12 202)	(4)	2				1111													
1600x47-+W3																			
1600848-84-9																			
1600849-BHZ	A	1									14								
					1. 4					- 35									_
				- (															i
						.1 *													
						_													
PRINT				SIGN					DATE	/TIME		TEMP	(°C)	COMME	NTS:				
Sampled By:				0						,									
Relinquished By: DOO SCACES			X	X				15	3/12	2/25	150	10	O						
Received By: Leah Foreman				V				12	115	121	093-				DDY SEAL	_	YES		ice packs submit Yes No
401 Magnetic Drive, Unit #1, North York, ON, M3J 3H9 - Tele	ohone: 416-661-	5287 •	380 Van	sickle Roa	ad, Unit #	630, St. C	atharines	, ON, L28 C	)B5 - T#1e	phone: 90	05-680-88	387 • 6	08 Norr	is Court,	Kingston	, ON, K7	P 2R9 - Tel	iephone:	613-634-9307

Page \_\_\_\_ of \_\_\_\_

AFSTDCOC.8

Copies: White - Laboratory, Yellow - Sampler

#### **Login Sample Receipt Checklist**

Client: Eurofins Environment Testing Canada Job Number: 410-67026-1

Login Number: 67026 List Source: Eurofins Lancaster Laboratories Env, LLC

List Number: 1

Creator: Dawodu, Habibah

Question	Answer	Comment
The cooler's custody seal is intact.	N/A	
The cooler or samples do not appear to have been compromised or tampered with.	True	
Samples were received on ice.	False	No ice present, no attempt to chill
Cooler Temperature is acceptable ( =6C, not frozen).</td <td>False</td> <td>Refer to Job Narrative for details.</td>	False	Refer to Job Narrative for details.
Cooler Temperature is recorded.	True	
WV: Container Temperature is acceptable ( =6C, not frozen).</td <td>N/A</td> <td></td>	N/A	
WV: Container Temperature is recorded.	N/A	
COC is present.	True	
COC is filled out in ink and legible.	True	
COC is filled out with all pertinent information.	True	
There are no discrepancies between the containers received and the COC.	True	
Sample containers have legible labels.	True	
Containers are not broken or leaking.	True	
Sample collection date/times are provided.	False	No time on COC or sample containers.
Appropriate sample containers are used.	True	
Sample bottles are completely filled.	True	
There is sufficient vol. for all requested analyses.	True	
Is the Field Sampler's name present on COC?	False	Received project as a subcontract.
Sample custody seals are intact.	N/A	

3

Δ

5

7

40

11

#### **Definitions/Glossary**

Client: Eurofins Environment Testing Canada

Job ID: 410-67026-1 Project/Site: P968398-PH9398

#### **Qualifiers**

 IUX.	

Qualifier	Qualifier Description
В	Compound was found in the blank and sample.
1	Value is EMPC (estimated maximum possible concentration).
J	Result is less than the RL but greater than or equal to the MDL and the concentration is an approximate value.

#### **Glossary**

Cioccai	
Abbreviation	These commonly used abbreviations may or may not be present in this report.
n	Listed under the "D" column to designate that the result is reported on a dry weight basis
%R	Percent Recovery
1C	Result is from the primary column on a dual-column method.
2C	Result is from the confirmation column on a dual-column method.
CFL	Contains Free Liquid
CFU	Colony Forming Unit
CNF	Contains No Free Liquid
DER	Duplicate Error Ratio (normalized absolute difference)
Dil Fac	Dilution Factor
DL	Detection Limit (DoD/DOE)
DL, RA, RE, IN	Indicates a Dilution, Re-analysis, Re-extraction, or additional Initial metals/anion analysis of the sample
DLC	Decision Level Concentration (Radiochemistry)
EDL	Estimated Detection Limit (Dioxin)
LOD	Limit of Detection (DoD/DOE)

EDL	Estimated Detection Limit (Dioxin)
LOD	Limit of Detection (DoD/DOE)
LOQ	Limit of Quantitation (DoD/DOE)
MCL	EPA recommended "Maximum Contaminant Level"
MDA	Minimum Detectable Activity (Radiochemistry)
MDC	Minimum Detectable Concentration (Radiochemistry)
MDL	Method Detection Limit
ML	Minimum Level (Dioxin)
MPN	Most Probable Number
MQL	Method Quantitation Limit
NC	Not Calculated
ND	Not Detected at the reporting limit (or MDL or EDL if shown)
NEG	Negative / Absent
POS	Positive / Present
PQL	Practical Quantitation Limit
PRES	Presumptive
QC	Quality Control
RER	Relative Error Ratio (Radiochemistry)
RL	Reporting Limit or Requested Limit (Radiochemistry)
RPD	Relative Percent Difference, a measure of the relative difference between two points
TEF	Toxicity Equivalent Factor (Dioxin)
TEQ	Toxicity Equivalent Quotient (Dioxin)
TNTC	Too Numerous To Count



### Appendix 4

- Pumping Test Field Data Sheets
- Aquifer Analysis Data For Test Wells
- Determination of Potential Well Interference
- Predictive Impact Assessment for Nitrates
- Langlier and Ryzner Index Calculations

# -patersongroup wm Tmg = A1 27038

		<u> </u>	1		I AND DE	RAVVDOV			IEASUREMENT DATA	<del>-</del>		
	Date:		1	jn			Test We		Tw 1_ Ago 1 & 2			
	Client:		Contigu	<u>e Da</u>	elap-venti		Field Su	pervisor:				
	Project N			1723	_		Page:					
			evel Data		<del> </del>	Discharge Data			Logger Data			
	Static Lev	/el:		Pump Rate:			255/	Mn	Logger Serial No.:	33092		
	Stick-up:	wdown l	O.Adw	1	Depth of Pump: Field Measurer		70.ft·		Logger Depth:	15m		
			T		Field	Measure	T	Γ	-			
	Clock Time	Time (Min.)	Drawdown (m)	Turbidity (NTU)	Temp (°C)	Hd.	Conductivity (us)	TDS (mg/L)	Con	mments		
	8:059	0	1137 11:26									
		2	11:29		<u> </u>					,		
		3	11:33									
		<u>4</u> 5	(1.35									
		6	11:36				·					
		7	11:39	_								
		8	11:40						,			
	0.151	9 10	14:41							ande & no Chank		
"	8:15/-	15	11:43	<del></del>	<u> </u>			-	work present	on the well		
	1/5	- 20	11:52									
_	8/30	25	11:53									
8:35	8 / 40	30 40	H-59	<del> </del>	<del>                                     </del>	<u> </u>		-				
8:45 8:55	8:50	50	11:58		$\vdash \vdash$							
9:05	9/110	60	11:58				·	-		,		
1 20	17 1251	75	11:58						TWZ SINIC -	6.48m		
9: <b>35</b> 590:15	1 140	90 120	11:58			<u>\</u>			Two 2 Studic =	9. 40mr		
35100:45	010	150	11.62		-	· ```	-		-	•		
5£ 73	10:40	180	11-61	0.62	9.44	8.12	803	549				
1:35	11:40	210	11-64		9.4°C							
: 05 :35	12:14	240	11:65	0-54	8.6.0	800	217	542	1.000	1.0		
ا حی. که ∶۱	13:40	270 300	11.65	m -/ 4	10.316	8.07	812	674	TW 3 Stack			
3 . 05 3 . 3 <i>5</i>	174	330	11.68	0.51	10.3.6	× ′ ′			CM O SIMA	C =		
+: 05		360	11-70	047	10.50	7.98	818	522				
			·		-			-				
	<u> </u>		- <del></del>		· · · ·			-				
	<u> </u>					ļ						
	<b> </b>											
								1	1			
		<del>-</del>					·					

### ~patersongroup

Reaven

	\								
Date:		Sala	9,20	\5		Test Wel	l No:	tui	
Client:		PHYZ	3, 20			Field Sup	ervisor:		
Project N	lo.:		41723 Carlante der.				<del></del>	2 % 2	
		evel Data	,	IV S		Page: ge Data			ger Data
Static Le				Pump Ra		<b>3</b>		Logger Serial No.:	
Stick-up:				Depth of				Logger Depth:	
	wdown [	)ata		Field	Measure	ments		Logger Deptil.	<u>                                     </u>
	<u> </u>				incubal ci				
Clock Time	Time (Min.)	Drawdown (m)	Turbidity (NTU)	Temp (°C)		Conductivity (us)	TDS (mg/L)	Con	nments
동	e (	iwd (m)	ig F	dτ	PA	duc (us)	π) (π	001	innents
පි	Ę	Dre	7	er		lo Co	ě		
	0	11:70					•		
	1	11.56		l———					
	2	1144							
	3								
	4								
	5	11.40							
<u> </u>	6 7			<u> </u>					
<del> </del>	8	4.117		<del></del>					
	9	11:42			· ·				
	10	11:40							
	15	11:34							
	20	11.29							
	25								
	30 40								
	50								
	60	i			-				
	75							<del></del>	
	90					_			
	120								
	150								
	180 210								
	240			<u> </u>					
	270			<u> </u>					
	300								
	330								
	360								
				<u> </u>					
				<del> </del>					
<u> </u>									
				<u> </u>					
I	l .	1	l	I	I	l	I	I	

## patersongroup

aul tay A18 7029

		DI	IMP TEC	T AND D			) (EDV 1				
D-4					RAWDOV		/N / RECOVERY MEASUREMENT DATA Test Well No: Tw2				
Date:	<del> </del>		July, 2	5 اد				.[			
Client:		(0-14	aren 12	w.			pervisor:	AOO			
Project N			PH			Page:		142			
Water Level Data				<u> </u>		rge Data		Log	ger Data		
Static Le	vel:	9.23		Pump R	ate:	25 %	M	Logger Serial No.:	SN 51744		
Stick-up:	: 0.53			Depth of				Logger Depth:			
Dra	wdown [	Data		Field	Measure						
Clock Time	Time (Min.)	Drawdown (m)	Turbidity (NTU)	Temp (°C)	Hđ	Conductivity (us)	TDS (mg/L)	Cor	nments		
7:51 8:07 8:17 8:17 8:22 8:17 8:27 8:47 9:27 10:57 10:57 10:57 10:57 10:57 12:27 12:27 12:57 12:57	0 1 2 3 4 5 6 7 8 9 10 15 20 25 30 40 50 60 75 90 120 150 180 210 240	9.23 9.28 9.34 9.35 9.38 9.40 9.47 9.47 9.49 9.49 9.52 9.64 9.64 9.64 9.64 9.64 9.64 9.64 9.64 9.64 9.64 9.64 9.64 9.64 9.64 9.64 9.64 9.64 9.65	0.54 0.76	]	8·15 8·09 7·98 8-02	677 716 752 703	2499 2426 501 560	Two Static =  Two Static =  Two Static =	4-14 6-41		

## patersongroup

Recovery

								<del></del>	
			<del></del>	NODWA	·		EASUREMENT DATA		
Date:	July 13, 2015				Test Wel		Tw 2		
Client:	(a-18)	nte du 1723	· · · · · · · · · · · · · · · · · · ·		Field Supervisor:		Ayo		
Project No.:	2723			Page:		2 4 2			
Water Level Data				Dischai	rge Data		Logger Data		
Static Level:	0.23		Pump Rate:		2s a Pm		Logger Serial No.:	-	
Stick-up:	9.23		Depth of Pump:				Logger Depth:	15m	
Drawdown Data			Field Measure						
Clock Time Time (Min.)	Drawdown (m)	Turbidity (NTU)	Temp (°C)	Hď	Conductivity (us)	TDS (mg/L)	Con	nments	
4 5 6 7 8 9 10	9.67 9.63 9.58 9.54 9.51 9.48 9.416 9.43 9.42 9.40 9.36 9.30								

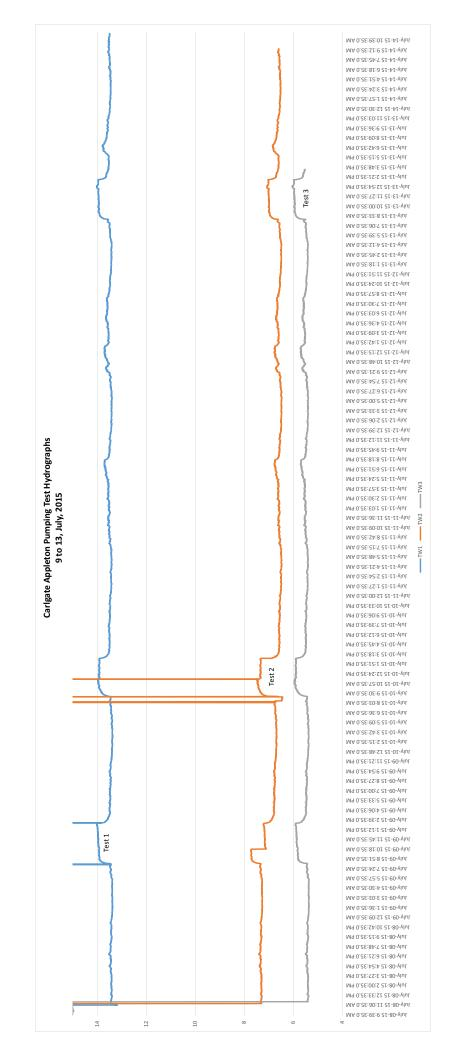
ı			PL	JMP TES	T AND DE	RAWDOW	VN / REC	OVERY M	EASUREMENT DATA	<u> </u>
	Date:	<del></del>	10,50		·		Test Wel		Tw3,	************
	Client: Cala			e den	2015		Field Supervisor:			
ŀ	Project No	0.:	P1+247	73			Page:		Ayo	ger Data
İ			evel Data		Discha				Y'	
ı	Static Level: 6 0 T		6.0	1	Pump Rate:		25BPM.		Logger Serial No.:	15m 151 041
				Depth of	Depth of Pump:			Logger Depth:	15m	
İ	Drawdown Data			<u> </u>	Field Measure					<u> </u>
	Clock Time	Time (Min.)	Drawdown (m)	Turbidity (NTU)	Temp (°C)	Hđ	Conductivity (us)	TDS (mg/L)	Con	nments
5	8:110"	0	8.07							
		1 2		<u></u>						
ŀ		3	6.40							· · · · · · · · · · · · · · · · · · ·
		4	6.44							
ľ		5	646			9				
		6	6.47							
ŀ		7 8	b · 50			<del></del>	-			
ŀ		9	651 5.52				<u> </u>			
Ŋ	905	10							· Teofer for (	bloinge no Chia
	9:10	15	6.59						was present is	Mainle, no Chis
١	9:15	20	6.54	<u></u>	<u> </u>	ļ <del></del>		-		5
	9:20	25 30	6 - 545	8						
ŀ	9:35	40	6.72				·			
ľ	9:45	50								.'
ľ	C::55	60	6.74							
	10:10	75	6.82						~	
1	10:25	90 120	6.81		<u> </u>	<del></del>			TW, Static:	11 ( 9
ŀ	10:55	150	6 2 307	0-10	4.500	8.05	905	618	TWE STUDY	9.00m
ŀ	11:55	180	6.32			<b>*</b>			0.00	( Dom
	12:25	210	6.83	0-65	9-190	7.98	812	642		
	12:55	240	6 83			-66	₹,		two, Stubic :	: 1.64
ŀ	7.25	270 300	6.83	044	9.200	0.08	870	580	(w. Stylic	=1.67
ŀ	1:55	330	6.84	9-51	2.800	7-90	897	610		
ŀ	2:55	360	683		<del></del>		V./			<del></del>
•										
۱I			<u> </u>							
`		<del></del>	<del></del>		<b></b>		<del> </del>	<del></del>	<u> </u>	
ŀ	·		-				<u> </u>	_		
ŀ										
		·								
- 1				·						
ŀ										


152 = 60

108 = 608

154 Colonnade Road , Ottawa, Ontario K1V 1X2 Tel: 613-226-7381 Fax: 613-226-6344 patersongroup

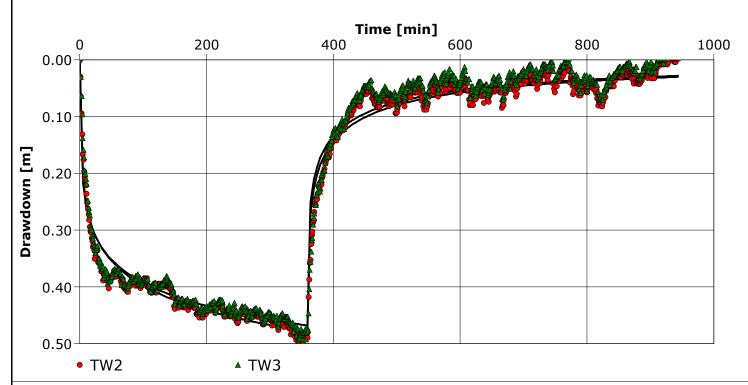
PUMP TEST AND DRAWDOWN / RECOVERY MEASUREMENT DATA TW3 Test Well No: Date: July W 2015 Ayo Om' Carlorate PH2723 Field Supervisor: Client: 7012 Project No.: Page: Logger Data Water Level Data Discharge Data D.C 6.07 RIM Static Level: Pump Rate: Logger Serial No.: Stick-up: 0.40 Depth of Pump: 18-24m Logger Depth: 15m Drawdown Data Field Measurements Conductivity (us) Drawdown (m) Time (Min.) Clock Time TDS (mg/L) Temp (°C) Turbidity (NTU) Comments . 표 6.84 0 6.40 1 2 6.35 3 4 5 6 8 6.29 9 6.28 10 6.27 15 6-22 20 6.18 25 30 40 50 60 75 90 120 150 180 210 240 270 300 330 360





Pumping Test Analysis Report
Project: CARLGATE
Number: PH2723

Location: Appleton ON Pumping Test: Pumping Test 1		Pumping Well: TW1
Test Conducted by: AO		Test Date: 09/07/2015
Analysis Performed by:	Theis	Analysis Date: 30/10/2015
Aquifer Thickness: 12.00 m	Discharge: variable, average rate 1.89 [l/s]	

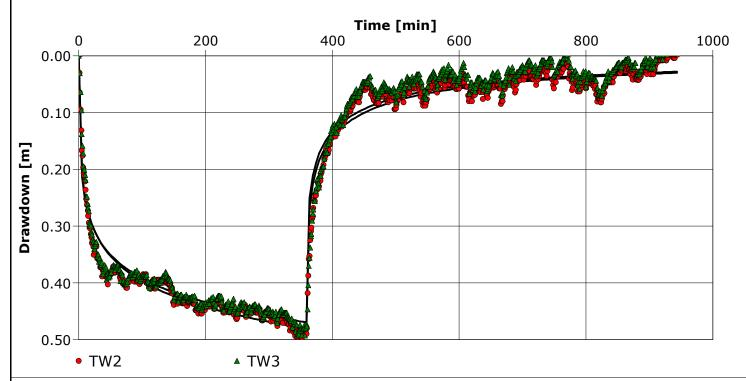


Calculation using	ıneıs	
-------------------	-------	--

Observation Well	Transmissivity	Hydraulic Conductivity	Storage coefficient	Radial Distance to PW
	[m²/d]	[m/d]		[m]
TW2	2.05 × 10 <sup>2</sup>	1.71 × 10 <sup>1</sup>	3.05 × 10 <sup>-6</sup>	140.36
TW3	2.20 × 10 <sup>2</sup>	1.83 × 10 <sup>1</sup>	4.39 × 10 <sup>-6</sup>	100.9
Average	2.12 × 10 <sup>2</sup>	1.77 × 10 <sup>1</sup>	3.72 × 10 <sup>-6</sup>	

Pumping Test Analysis Report
Project: CARLGATE
Number: PH2723

Location: Appleton ON Pumping Test: Pumping Test 1		Pumping Well: TW1
Test Conducted by: AO		Test Date: 09/07/2015
Analysis Performed by:	Theis Jacob	Analysis Date: 30/10/2015
Aquifer Thickness: 12.00 m	Discharge: variable, average rate 1.89 [l/s]	



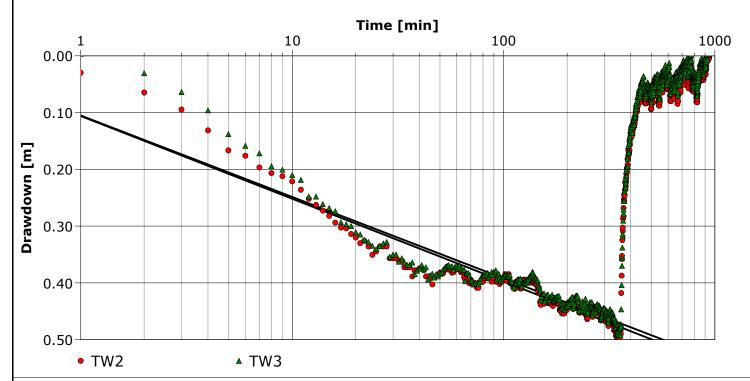
Observation Well	Transmissivity	Hydraulic Conductivity	Storage coefficient	Radial Distance to PW
	[m²/d]	[m/d]		[m]
TW2	2.08 × 10 <sup>2</sup>	1.73 × 10 <sup>1</sup>	3.20 × 10 <sup>-6</sup>	140.36
TW3	2.22 × 10 <sup>2</sup>	1.85 × 10 <sup>1</sup>	4.64 × 10 <sup>-6</sup>	100.9
Average	2.15 × 10 <sup>2</sup>	1.79 × 10 <sup>1</sup>	3.92 × 10 <sup>-6</sup>	

Pumping Test Analysis Report

Project: CARLGATE

Number: PH2723

Location: Appleton ON	Pumping Test: Pumping Test 1	Pumping Well: TW1
Test Conducted by: AO		Test Date: 09/07/2015
Analysis Performed by:	Cooper Jacob I	Analysis Date: 30/10/2015
Aquifer Thickness: 12.00 m	Discharge: variable, average rate 1.89 [l/s]	



Calculation (	using CC	OPER &	<b>JACOB</b>
---------------	----------	--------	--------------

Observation Well	Transmissivity	Hydraulic Conductivity	Storage coefficient	Radial Distance to PW
	[m²/d]	[m/d]		[m]
TW2	2.05 × 10 <sup>2</sup>	1.71 × 10 <sup>1</sup>	3.05 × 10 <sup>-6</sup>	140.36
TW3	2.09 × 10 <sup>2</sup>	1.74 × 10 <sup>1</sup>	5.87 × 10 <sup>-6</sup>	100.9
Average	2.07 × 10 <sup>2</sup>	1.72 × 10 <sup>1</sup>	4.46 × 10 <sup>-6</sup>	

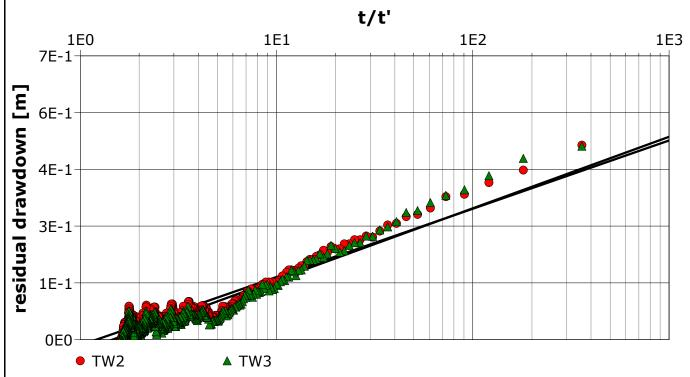
Pumping Test Analysis Report

Project: CARLGATE

Number: PH2723

Client: John Southwell

Location: Appleton ON	Pumping Test: Pumping Test 1	Pumping Well: TW1
Test Conducted by: AO		Test Date: 09/07/2015
Analysis Performed by:	Theis Recovery	Analysis Date: 30/10/2015
Aguifer Thickness: 12 00 m	Discharge: variable, average rate 1.89 [l/s]	



#### Calculation using THEIS & JACOB

Observation Well	Transmissivity	Hydraulic Conductivity	Radial Distance to PW
	[m²/d]	[m/d]	[m]
TW2	1.77 × 10 <sup>2</sup>	1.48 × 10 <sup>1</sup>	140.36
TW3	1.70 × 10 <sup>2</sup>	1.41 × 10 <sup>1</sup>	100.9
Average	1.73 × 10 <sup>2</sup>	1.45 × 10 <sup>1</sup>	

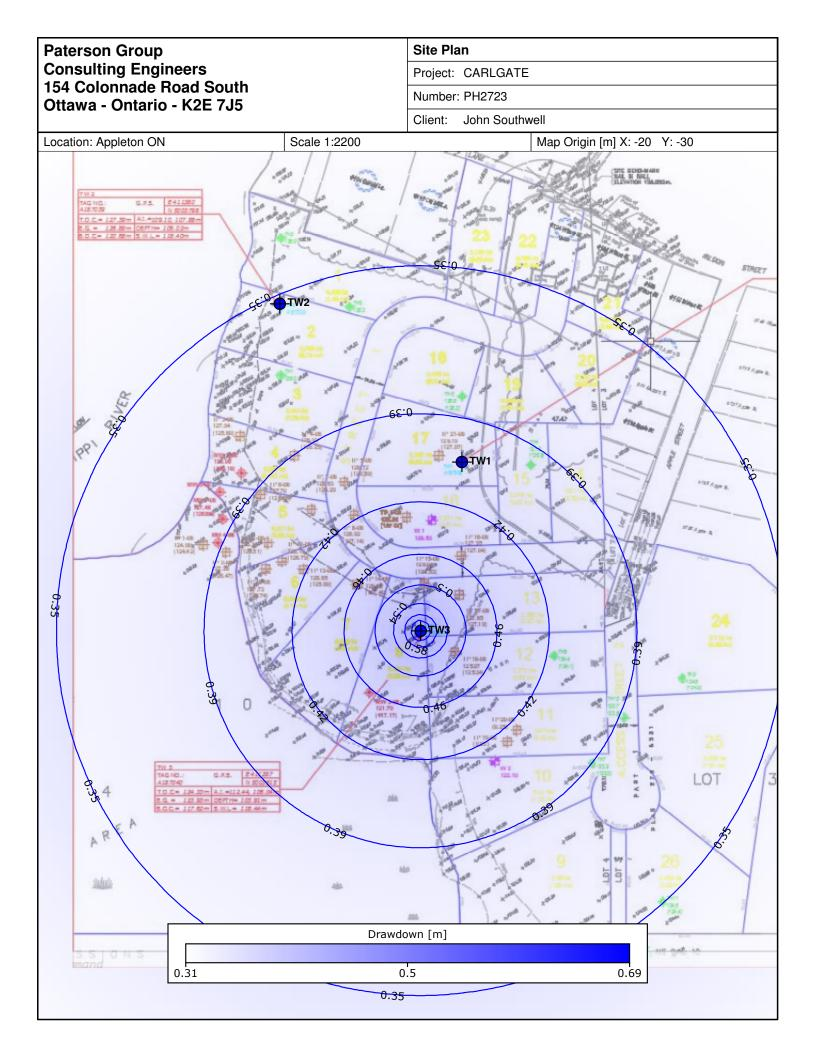
**Pumping Test Analysis Report** 

Project: CARLGATE

Number: PH2723

Location: Appleton ON	Pumping Test: Pumping Test 1	Pumping Well: TW1
Test Conducted by: AO		Test Date: 09/07/2015

Aqu	Aquifer Thickness: 12.00 m		Discharge: variable, average rate 1.89 [l/s]					
	Analysis Name	Analysis Performed by	Analysis Date	Method name	Well	T [m²/d]	K [m/d]	S
1	Theis		30/10/2015	Theis	TW2	2.05 × 10 <sup>2</sup>	1.71 × 10 <sup>1</sup>	3.05 × 10 <sup>-6</sup>
2	Theis		30/10/2015	Theis	TW3	2.20 × 10 <sup>2</sup>	1.83 × 10 <sup>1</sup>	4.39 × 10 <sup>-6</sup>
3	Theis Jacob		30/10/2015	Theis with Jacob Corre	erTW2	2.08 × 10 <sup>2</sup>	1.73 × 10 <sup>1</sup>	3.20 × 10 <sup>-6</sup>
4	Theis Jacob		30/10/2015	Theis with Jacob Corre	erTW3	2.22 × 10 <sup>2</sup>	1.85 × 10 <sup>1</sup>	4.64 × 10 <sup>-6</sup>
5	Cooper Jacob I		30/10/2015	Cooper & Jacob I	TW2	2.05 × 10 <sup>2</sup>	1.71 × 10 <sup>1</sup>	3.05 × 10 <sup>-6</sup>
6	Cooper Jacob I		30/10/2015	Cooper & Jacob I	TW3	2.09 × 10 <sup>2</sup>	1.74 × 10 <sup>1</sup>	5.87 × 10 <sup>-6</sup>
7	Theis Recovery		30/10/2015	Theis Recovery	TW2	1.77 × 10 <sup>2</sup>	1.48 × 10 <sup>1</sup>	NAN
8	Theis Recovery		30/10/2015	Theis Recovery	TW3	1.70 × 10 <sup>2</sup>	1.41 × 10 <sup>1</sup>	NAN
	Average						1.68 × 10 <sup>1</sup>	NAN



Pumping Test Analysis Report

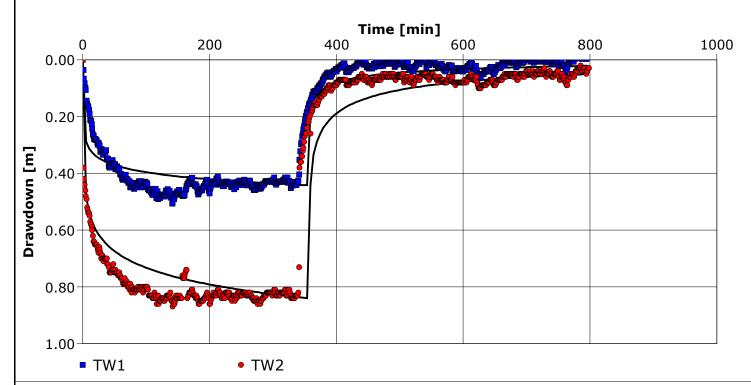
Project: CARLGATE

Number: PH2723

Client: John Southwell

Location: Appleton ON	Pumping Test: Pumping Test 2	Pumping Well: TW3	
Test Conducted by: AO		Test Date: 10/07/2015	
Analysis Performed by:	Theis	Analysis Date: 30/10/2015	

Aquifer Thickness: 12.00 m Discharge: variable, average rate 1.89 [l/s]



Calculation using Theis

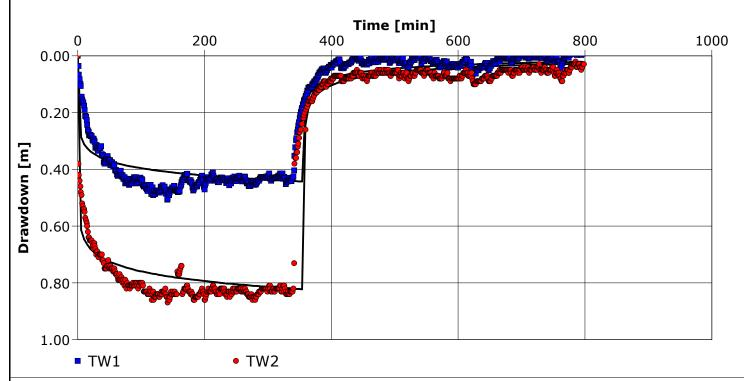
Observation Well	Transmissivity	Hydraulic Conductivity	Storage coefficient	Radial Distance to PW
	[m²/d]	[m/d]		[m]
TW1	3.58 × 10 <sup>2</sup>	2.98 × 10 <sup>1</sup>	1.00 × 10 <sup>-7</sup>	100.9
TW2	1.53 × 10 <sup>2</sup>	1.27 × 10 <sup>1</sup>	1.00 × 10 <sup>-7</sup>	206.94
Average	2.56 × 10 <sup>2</sup>	2.13 × 10 <sup>1</sup>	1.00 × 10 <sup>-7</sup>	

Pumping Test Analysis Report

Project: CARLGATE

Number: PH2723

Location: Appleton ON	Pumping Test: Pumping Test 2	Pumping Well: TW3
Test Conducted by: AO		Test Date: 10/07/2015
Analysis Performed by:	Theis Jacob	Analysis Date: 30/10/2015
Aquifer Thickness: 12.00 m	Discharge: variable, average rate 1.89 [l/s]	



Observation Well	Transmissivity	Hydraulic Conductivity	Storage coefficient	Radial Distance to PW
	[m²/d]	[m/d]		[m]
TW1	3.65 × 10 <sup>2</sup>	3.04 × 10 <sup>1</sup>	1.00 × 10 <sup>-7</sup>	100.9
TW2	2.80 × 10 <sup>2</sup>	2.33 × 10 <sup>1</sup>	1.37 × 10 <sup>-10</sup>	206.94
Average	3.22 × 10 <sup>2</sup>	2.68 × 10 <sup>1</sup>	5.01 × 10 <sup>-8</sup>	

**Pumping Test Analysis Report** 

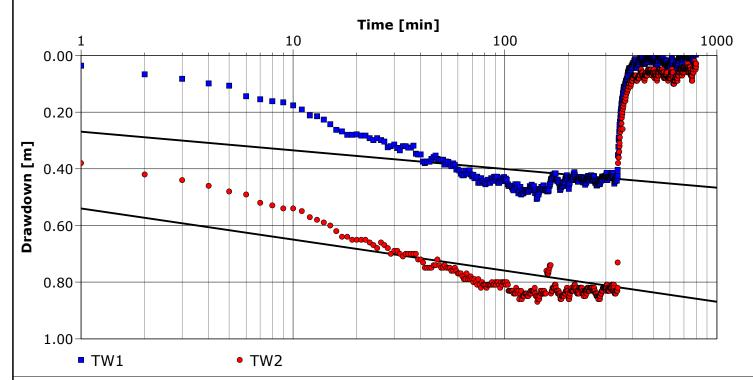
Project: CARLGATE

Number: PH2723

Client: John Southwell

Location: Appleton ON	Pumping Test: Pumping Test 2	Pumping Well: TW3
Test Conducted by: AO		Test Date: 10/07/2015
Analysis Performed by:	Cooper Jacob I	Analysis Date: 16/11/2015

Aquifer Thickness: 12.00 m Discharge: variable, average rate 1.89 [l/s]



#### Calculation using COOPER & JACOB

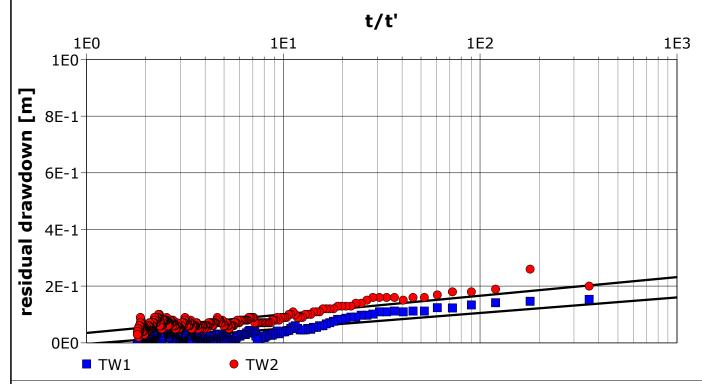
Observation Well Transmissivity		Hydraulic Conductivity	Storage coefficient	Radial Distance to PW	
	[m²/d]	[m/d]		[m]	
TW1	4.56 × 10 <sup>2</sup>	3.80 × 10 <sup>1</sup>	5.39 × 10 <sup>-9</sup>	100.9	
TW2	2.73 × 10 <sup>2</sup>	2.27 × 10 <sup>1</sup>	1.17 × 10 <sup>-10</sup>	206.94	
Average	3.65 × 10 <sup>2</sup>	3.04 × 10 <sup>1</sup>	2.75 × 10 <sup>-9</sup>		

**Pumping Test Analysis Report** 

Project: CARLGATE

Number: PH2723

Location: Appleton ON	Pumping Test: Pumping Test 2	Pumping Well: TW3
Test Conducted by: AO		Test Date: 10/07/2015
Analysis Performed by:	Theis RECOVERY	Analysis Date: 16/11/2015
Aquifer Thickness: 12.00 m	Discharge: variable, average rate 1.89 [l/s]	



Observation Well	Transmissivity	Hydraulic Conductivity	Radial Distance to PW	
	[m²/d]	[m/d]	[m]	
TW1	5.45 × 10 <sup>2</sup>	4.54 × 10 <sup>1</sup>	100.9	
TW2	4.52 × 10 <sup>2</sup>	3.77 × 10 <sup>1</sup>	206.94	
Average	4.98 × 10 <sup>2</sup>	4.15 × 10 <sup>1</sup>		

**Pumping Test Analysis Report** 

Project: CARLGATE

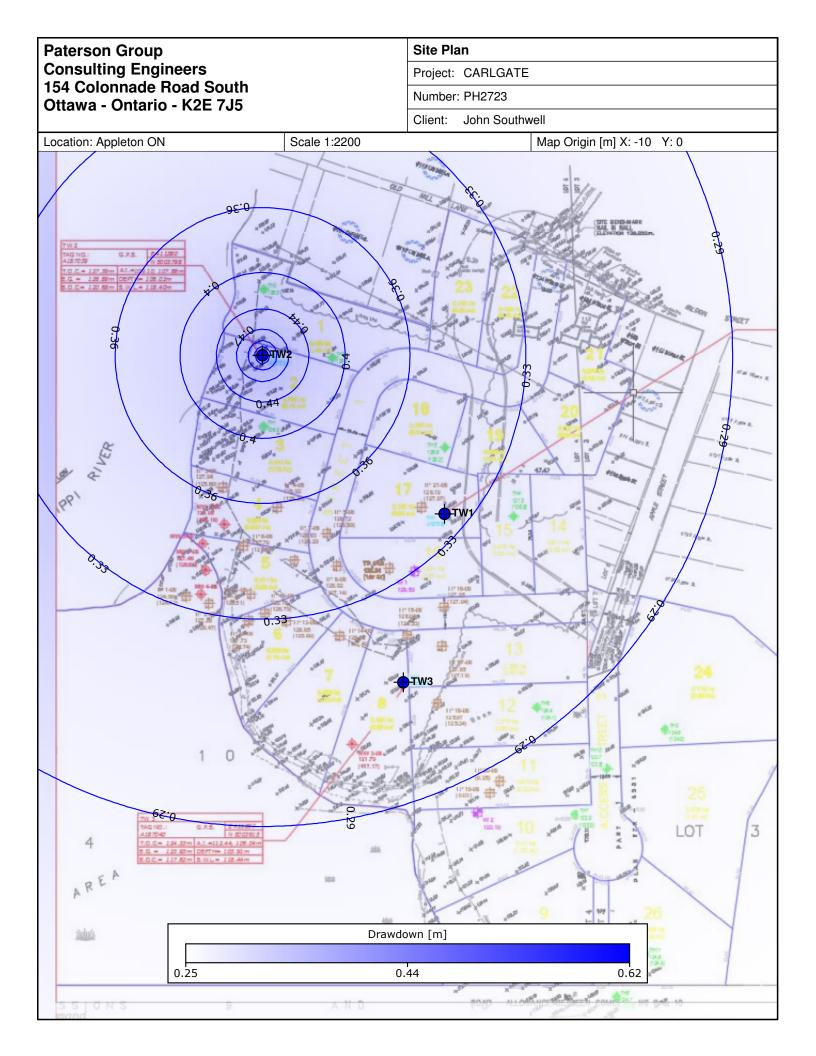
Number: PH2723

Client: John Southwell

 Location: Appleton ON
 Pumping Test: Pumping Test 2
 Pumping Well: TW3

 Test Conducted by: AO
 Test Date: 10/07/2015

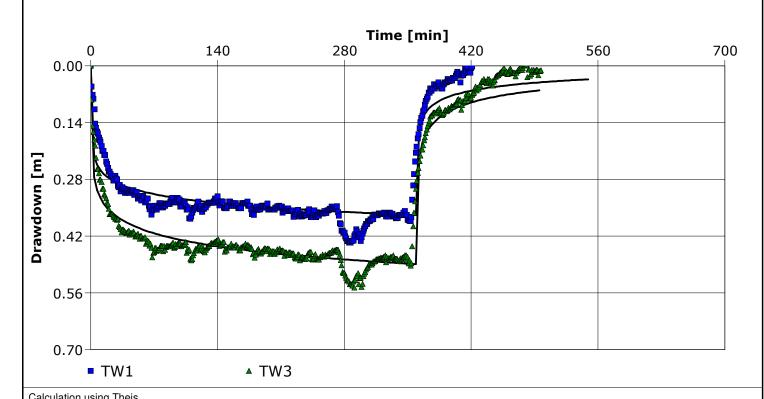
les	st Conducted by: AO		Test Date: 10/07/2015						
Aquifer Thickness: 12.00 m			Discharge: variable, average rate 1.89 [l/s]						
	Analysis Name	Analysis Performed by	Analysis Date	Method name Well T		T [m²/d]	K [m/d]	S	
1	Theis		30/10/2015	Theis	TW1		$3.58 \times 10^{2}$	2.98 × 10 <sup>1</sup>	1.00 × 10 <sup>-7</sup>
2	Theis		30/10/2015	Theis	TW2		1.53 × 10 <sup>2</sup>	1.27 × 10 <sup>1</sup>	1.00 × 10 <sup>-7</sup>
3	Theis Jacob		30/10/2015	Theis with Jacob Corre	cTW1		3.65 × 10 <sup>2</sup>	3.04 × 10 <sup>1</sup>	1.00 × 10 <sup>-7</sup>
4	Theis Jacob		30/10/2015	Theis with Jacob Corre	cTW2		2.80 × 10 <sup>2</sup>	2.33 × 10 <sup>1</sup>	1.37 × 10 <sup>-10</sup>
5	Cooper Jacob I		16/11/2015	Cooper & Jacob I	TW1		4.56 × 10 <sup>2</sup>	3.80 × 10 <sup>1</sup>	5.39 × 10 <sup>-9</sup>
6	Cooper Jacob I		16/11/2015	Cooper & Jacob I	TW2		2.73 × 10 <sup>2</sup>	2.27 × 10 <sup>1</sup>	1.17 × 10 <sup>-10</sup>
7	Theis RECOVERY		16/11/2015	Theis Recovery	TW1		5.45 × 10 <sup>2</sup>	4.54 × 10 <sup>1</sup>	NAN
8	Theis RECOVERY		16/11/2015	Theis Recovery	TW2		4.52 × 10 <sup>2</sup>	3.77 × 10 <sup>1</sup>	NAN
	A							3.00 × 10 <sup>1</sup>	NAN



Project: CARLGATE

Number: PH2723

Location: Appleton ON	ocation: Appleton ON Pumping Test: Pumping Test 3	
Test Conducted by: AO		Test Date: 13/07/2015
Analysis Performed by:	Theis	Analysis Date: 30/10/2015
Aquifer Thickness: 12.00 m	Discharge: variable, average rate 1.89 [l/s]	

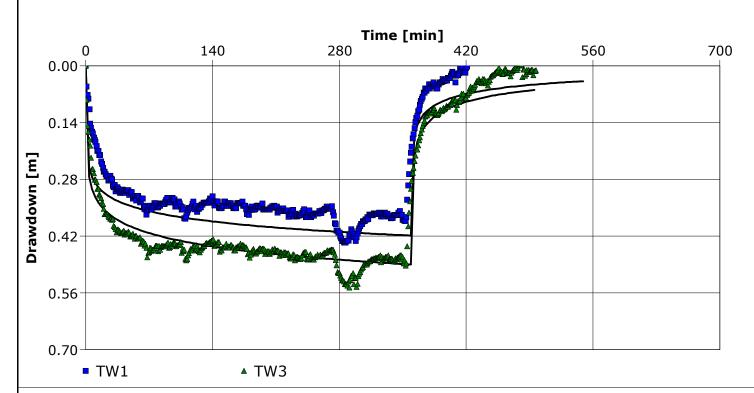


Calculation using meis						
Observation Well	Transmissivity	Hydraulic Conductivity	Storage coefficient	Radial Distance to PW		
	[m²/d]	[m/d]		[m]		
TW1	4.12 × 10 <sup>2</sup>	3.43 × 10 <sup>1</sup>	1.00 × 10 <sup>-7</sup>	140.36		
TW3	$2.79 \times 10^2$	2.33 × 10 <sup>1</sup>	1.00 × 10 <sup>-7</sup>	206.94		
Average	$3.46 \times 10^2$	2.88 × 10 <sup>1</sup>	1.00 × 10 <sup>-7</sup>			

Project: CARLGATE

Number: PH2723

Location: Appleton ON Pumping Test: Pumping Test 3		Pumping Well: TW2
Test Conducted by: AO		Test Date: 13/07/2015
Analysis Performed by:	Theis Jacob	Analysis Date: 30/10/2015
Aquifer Thickness: 12.00 m	Discharge: variable, average rate 1.89 [l/s]	



Calculation using	Ineis	with Jacob	Correction


Observation Well	Transmissivity	Hydraulic Conductivity	Storage coefficient	Radial Distance to PW
	[m²/d]	[m/d]		[m]
TW1	3.65 × 10 <sup>2</sup>	3.04 × 10 <sup>1</sup>	1.00 × 10 <sup>-7</sup>	140.36
TW3	2.85 × 10 <sup>2</sup>	2.37 × 10 <sup>1</sup>	1.00 × 10 <sup>-7</sup>	206.94
Average	3.25 × 10 <sup>2</sup>	2.71 × 10 <sup>1</sup>	1.00 × 10 <sup>-7</sup>	

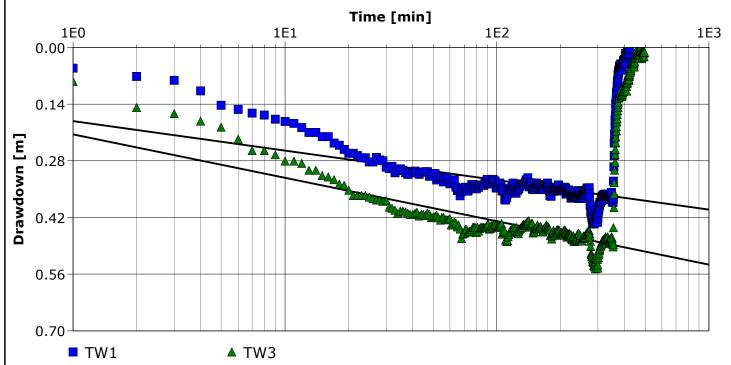
**Pumping Test Analysis Report** 

Project: CARLGATE

Number: PH2723

Location: Appleton ON	Pumping Test: Pumping Test 3	Pumping Well: TW2	
Test Conducted by: AO		Test Date: 13/07/2015	
Analysis Performed by:	Cooper Jacob I	Analysis Date: 16/11/2015	
Aquifer Thickness: 12.00 m	Discharge: variable, average rate 1.89 [l/s]		





Observation Well	Transmissivity	Hydraulic Conductivity	Storage coefficient	Radial Distance to PW	
	[m²/d]	[m/d]		[m]	
TW1	4.12 × 10 <sup>2</sup>	3.43 × 10 <sup>1</sup>	1.00 × 10 <sup>-7</sup>	140.36	
TW3	2.79 × 10 <sup>2</sup>	2.33 × 10 <sup>1</sup>	1.00 × 10 <sup>-7</sup>	206.94	
Average	3.46 × 10 <sup>2</sup>	2.88 × 10 <sup>1</sup>	1.00 × 10 <sup>-7</sup>		

Pumping Test Analysis Report

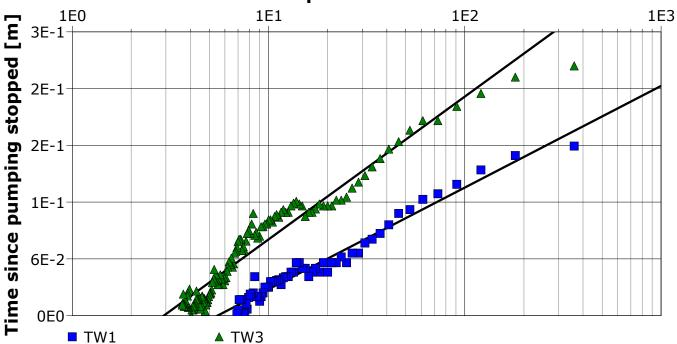
Project: CARLGATE

Number: PH2723

Client: John Southwell

Location: Appleton ON Pumping Test: Pumping Test 3		Pumping Well: TW2
Test Conducted by: AO		Test Date: 13/07/2015
Analysis Performed by:	Theis Recovery	Analysis Date: 30/10/2015
Aguifer Thickness: 12.00 m	Discharge: variable, average rate 1.89 [l/s]	





Calculation using THEIS & JACOB

Observation Well	Transmissivity	Hydraulic Conductivity	Radial Distance to PW
	[m²/d]	[m/d]	[m]
TW1	2.78 × 10 <sup>2</sup>	2.32 × 10 <sup>1</sup>	140.36
TW3	1.98 × 10 <sup>2</sup>	1.65 × 10 <sup>1</sup>	206.94
Average	2.38 × 10 <sup>2</sup>	1.98 × 10 <sup>1</sup>	

**Pumping Test Analysis Report** 

Project: CARLGATE

Number: PH2723

Client: John Southwell

 Location: Appleton ON
 Pumping Test: Pumping Test 3
 Pumping Well: TW2

 Test Conducted by: AO
 Test Date: 13/07/2015

Test Conducted by: AO			Test D	ate: 13/07/20	13		
uifer Thickness: 12.00	) m	Discharge: variable, average rate 1.89 [l/s]					
Analysis Name	Analysis Performed by	Analysis Date	Method name	Well	T [m²/d]	K [m/d]	S
Theis		30/10/2015	Theis	TW1	4.12 × 10 <sup>2</sup>	3.43 × 10 <sup>1</sup>	1.00 × 10 <sup>-7</sup>
Theis		30/10/2015	Theis	TW3	2.79 × 10 <sup>2</sup>	2.33 × 10 <sup>1</sup>	1.00 × 10 <sup>-7</sup>
Theis Jacob		30/10/2015	Theis with Jacob Corre	ecTW1	3.65 × 10 <sup>2</sup>	3.04 × 10 <sup>1</sup>	1.00 × 10 <sup>-7</sup>
Theis Jacob		30/10/2015	Theis with Jacob Corre	cTW3	2.85 × 10 <sup>2</sup>	2.37 × 10 <sup>1</sup>	1.00 × 10 <sup>-7</sup>
Theis Recovery		30/10/2015	Theis Recovery	TW1	2.78 × 10 <sup>2</sup>	2.32 × 10 <sup>1</sup>	NAN
Theis Recovery		30/10/2015	Theis Recovery	TW3	1.98 × 10 <sup>2</sup>	1.65 × 10 <sup>1</sup>	NAN
Cooper Jacob I		16/11/2015	Cooper & Jacob I	TW1	4.12 × 10 <sup>2</sup>	3.43 × 10 <sup>1</sup>	1.00 × 10 <sup>-7</sup>
Cooper Jacob I		16/11/2015	Cooper & Jacob I	TW3	2.79 × 10 <sup>2</sup>	2.33 × 10 <sup>1</sup>	1.00 × 10 <sup>-7</sup>
•				Average	3.13 × 10 <sup>2</sup>	2.61 × 10 <sup>1</sup>	NAN
	Analysis Name Theis Theis Theis Jacob Theis Jacob Theis Recovery Cooper Jacob I	Analysis Name Analysis Performed by Theis Theis Theis Jacob Theis Jacob Theis Recovery Cooper Jacob I	Analysis Name	Analysis Name Analysis Performed by Analysis Date Method name Theis 30/10/2015 Theis Theis 30/10/2015 Theis Theis 30/10/2015 Theis Theis Jacob 30/10/2015 Theis with Jacob Corre Theis Jacob 30/10/2015 Theis with Jacob Corre Theis Recovery 30/10/2015 Theis Recovery Theis Recovery 16/11/2015 Cooper & Jacob I	Analysis Name Analysis Performed by Analysis Date Method name Well Theis 30/10/2015 Theis TW1 Theis 30/10/2015 Theis TW3 Theis Jacob 30/10/2015 Theis with Jacob CorrecTW1 Theis Jacob 30/10/2015 Theis with Jacob CorrecTW3 Theis Recovery 30/10/2015 Theis Recovery TW1 Theis Recovery 10/10/2015 Theis Recovery TW1 Theis Recovery 10/10/2015 Theis Recovery TW3 Cooper Jacob I 16/11/2015 Cooper & Jacob I TW1 Cooper Jacob I 16/11/2015 Cooper & Jacob I TW3	Juifer Thickness: 12.00 m         Discharge: variable, average rate 1.89 [l/s]           Analysis Name         Analysis Performed by Analysis Date         Method name         Well         T [m²/d]           Theis         30/10/2015         Theis         TW1         4.12 × 10²           Theis         30/10/2015         Theis         TW3         2.79 × 10²           Theis Jacob         30/10/2015         Theis with Jacob CorrectW1         3.65 × 10²           Theis Jacob         30/10/2015         Theis with Jacob CorrectW3         2.85 × 10²           Theis Recovery         30/10/2015         Theis Recovery         TW1         2.78 × 10²           Theis Recovery         TW3         1.98 × 10²         1.98 × 10²           Cooper Jacob I         16/11/2015         Cooper & Jacob I         TW1         4.12 × 10²           Cooper Jacob I         16/11/2015         Cooper & Jacob I         TW3         2.79 × 10²	Discharge: variable, average rate 1.89 [l/s]           Analysis Name         Analysis Performed by Analysis Date         Method name         Well         T [m²/d]         K [m/d]           Theis         30/10/2015         Theis         TW1         4.12 × 10²         3.43 × 10¹           Theis         30/10/2015         Theis         TW3         2.79 × 10²         2.33 × 10¹           Theis Jacob         30/10/2015         Theis with Jacob CorrecTW1         3.65 × 10²         3.04 × 10¹           Theis Recovery         30/10/2015         Theis with Jacob CorrecTW3         2.85 × 10²         2.37 × 10¹           Theis Recovery         30/10/2015         Theis Recovery         TW1         2.78 × 10²         2.32 × 10¹           Theis Recovery         30/10/2015         Theis Recovery         TW3         1.98 × 10²         1.65 × 10¹           Cooper Jacob I         16/11/2015         Cooper & Jacob I         TW1         4.12 × 10²         3.43 × 10¹           Cooper Jacob I         16/11/2015         Cooper & Jacob I         TW3         2.79 × 10²         2.33 × 10¹

#### patersongroup

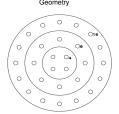
#### Carlgate Development Inc.

#### **Determination of Potential Well Interference**

Based on Average Values of Transmissivity and Storativity

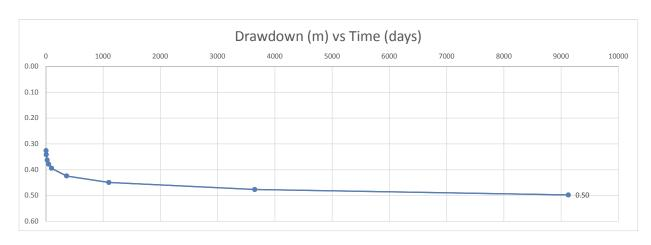
Pumping Rate (Q) m3/day	3
Transmissivity (T) m2/day	291.9166667
Average Well Spacing (m) r	30
Coefficient of Storage S	1.39E-06
Pi	3.14E+00

Thies (1935) nonequilibrium equation u = r2S/4Tt W(u) = exponential integral (of u)



#### Analysis Assumes Continuous Pumping of 28 Wells

	1st Well Grouping	4	2nd Well Grouping	8	3rd Well Grouping	16	
Time (days)	u	W(u)	u	W(u)	u	W(u)	Drawdown
5	1.1E-07	15.47	3.2E-07	14.37	5.4E-07	13.86	0.33
10	5.4E-08	16.16	1.6E-07	15.06	2.7E-07	14.55	0.34
25	2.2E-08	17.08	6.5E-08	15.98	1.1E-07	15.47	0.36
50	1.1E-08	17.77	3.2E-08	16.67	5.4E-08	16.16	0.38
100	5.4E-09	18.46	1.6E-08	17.37	2.7E-08	16.85	0.39
365	1.5E-09	19.76	4.4E-09	18.66	7.4E-09	18.15	0.42
1100	4.9E-10	20.86	1.5E-09	19.76	2.4E-09	19.25	0.45
3650	1.5E-10	22.06	4.4E-10	20.96	7.4E-10	20.45	0.48
9125	5.9E-11	22.98	1.8E-10	21.88	2.9E-10	21.37	0.50



#### patersongroup

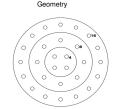
#### Carlgate Development Inc.

#### **Determination of Potential Well Interference**

Based on Worst Case Values of Transmissivity and Storativity

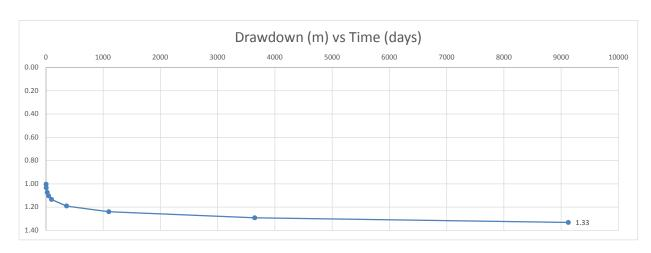
Pumping Rate (Q) m3/day	3
Transmissivity (T) m2/day	1.53E+02
Average Well Spacing (m) r	30
Coefficient of Storage S	1.17E-10
Pi	3.14E+00

Thies (1935) nonequilibrium equation u = r2S/4Tt W(u) = exponential integral (of u)



#### Analysis Assumes Continuous Pumping of 28 Wells

	1st Well Grouping	4	2nd Well Grouping	8	3rd Well Grouping	16	
Time (days)	u	W(u)	u	W(u)	u	W(u)	Drawdown
5	1.7E-11	24.21	5.2E-11	23.11	8.6E-11	22.60	1.00
10	8.6E-12	24.90	2.6E-11	23.80	4.3E-11	23.29	1.03
25	3.4E-12	25.82	1.0E-11	24.72	1.7E-11	24.21	1.07
50	1.7E-12	26.51	5.2E-12	25.41	8.6E-12	24.90	1.10
100	8.6E-13	27.20	2.6E-12	26.11	4.3E-12	25.59	1.13
365	2.4E-13	28.50	7.1E-13	27.40	1.2E-12	26.89	1.19
1100	7.8E-14	29.60	2.3E-13	28.50	3.9E-13	27.99	1.24
3650	2.4E-14	30.80	7.1E-14	29.70	1.2E-13	29.19	1.29
9125	9.4E-15	31.72	2.8E-14	30.62	4.7E-14	30.11	1.33



## patersongroup122 Old Mill Lane, Appleton

PREDICTIVE NITRATE II	MPACT A	SSESSEME	NT
Infiltration Factors			
Topography	(	0.25	
Soil	(	0.30	
Cover	(	0.15	
Total		0.70	
Site Characteristics			
Area of Site :	19	96100	$m^2$
Area of Subdivision:	6	9900	$m^2$
Proposed subdivision as % of subject property:		36	%
Area of each roof:		300	$m^2$
Total of roof areas:	2	1200	$m^2$
Area of each paved driveway:		200	$m^2$
Total area of paved driveway areas:	2	2800	m <sup>2</sup>
Roof + paved driveway areas + paved roadway	1	3300	m <sup>2</sup>
Length of paved roadways:	2	2100	m
Width of paved roadways:		3	m
Total area of paved roadways:	6	6300	$m^2$
Impervious Area	1	3300	m <sup>2</sup>
Percent Impervious Area =		7	%
Infiltration Area =	18	32800	m <sup>2</sup>
Septic Effluent		52000	111
Concentration of Effluent (Cs) =		40	mg/L
Daily Sewage Flow (Qs)=		1	m <sup>3</sup>
See Notes below.		•	111
Infiltration Calculation			
Nitrate concentration in precipitation (C <sub>i</sub> ) =		0	mg/L
Surplus Water (Environment Canada)		342	mm/yr
Factored Water Surplus =		239	mm/yr
Infiltration % due to stormwater management measures		-	
Infiltration rate from stormwater management measures =		0	mm/yr
Infiltration Flow Entering the System (Q <sub>i</sub> ) =		120	m <sup>3</sup> /day
Mass Balance Model (MOEE, 1995)			III / day
$C_T = (Q_b C_b + Q_e C_e + Q_i C_i)/(Q_b + Q_e + Q_i)$	= Cumulative Nitrat		2
Q <sub>b</sub> = flow entering the system across the upgradient area		0	m <sup>3</sup> /day
C <sub>b</sub> = background nitrate concentration		1.4	mg/L
Q <sub>e</sub> = flow entering the system from the septic drainfield		14	m <sup>3</sup> /day
C <sub>e</sub> = concentration of nitrates in the septic effluent		40	mg/L
Q <sub>i</sub> = flow entering the system from infiltration		120	m <sup>3</sup> /day
C <sub>i</sub> = Concentration of nitrates in the infiltrate	_	0	mg/L
	$C_T =$	4.18	mg/L
Estimate Number of Lots		14	lots
Notes: Site characteristic values were measured as approximate	e values from the a	vailable site plan. Daily	Sewage Flow
volume provided by Novatech as a preliminary design flow.			

Appleton WATER BUDGET MEANS FOR THE PERIOD 1992-20						021	DC20492				
	45.18 6 76.12					[TY1	100 MM 60 MM		AT IND		37.24 1.088
DATE	TEMP (C)	PCPN	RAIN	MELT	PE	AE	DEF	SURP	SNOW	SOIL	ACC P
31- 1	-9.5	62	16	22	1	1	0	35	55	99	285
28- 2	-8.1	50	14	23	1	1	0	35	68	99	334
31- 3	-2.3	58	27	72	7	7	0	91	26	100	391
30- 4	5.8	75	69	32	31	31	0	70	0	100	467
31- 5	13.2	71	71	0	81	81	0	12	0	78	537
30- 6	18.3	98	98	0	116	112	-4	8	0	56	636
31- 7	20.7	95	95	0	134	114	-20	4	0	32	730
31- 8	19.7	89	89	0	117	91	-26	1	0	28	816
30- 9	15.4	86	86	0	78	72	-7	1	0	41	903
31-10	8.6	84	82	1	38	38	0	14	0	73	85
30-11	1.7	72	57	11	11	11	0	35	5	94	157
31-12	-5.2	67	27	14	2	2	0	36	31	98	224
AVE	6.6 TTL	905	731	175	617	561	-57	342			
Appleto	n e		STAN	DAPD D	E\/T	TONS EC	ND THE	PERIOD	1002_	2021	DC20492
Apprece	711		JIAN	DAND D	LVIAII	LONS	/IN TITL	FLITTOD	1992-	2021	DC20432
DATE	TEMP (C)	PCPN	RAIN	MELT	PE	AE	DEF	SURP	SNOW	SOIL	ACC P
31- 1	3.1	27	19	22	1	1	0	38	35	6	51
28- 2	2.8	21	15	20	1	1	0	29	40	4	55
31- 3	2.6	25	19	33	6	6	0	36	48	0	62
30- 4	1.5	39	38	47	7	7	0	59	0	1	79
31- 5	1.6	36	36	0	11	11	0	22	0	25	95
30- 6	1.2	38	38	0	8	11	11	13	0	39	109
31- 7	1.4	53	53	0	10	31	35	24	0	35	135
31- 8	1.2	45	45	0	8	28	32	7	0	34	140
20 0	4 -	2.0	2.5	_	_	4.5	4 -	_	_	~ =	434

30- 9

31-10

30-11

31-12

1.5

1.6

2.0


2.7



#### **Appendix 5**

- Figure-1 Site Location Plan
- Figure-2 Overburden Geology
- Figure-3 Bedrock Geology
- Figure-4 MECP Water Well Location Plan
- Figure-5 Generalized North South Site Cross-Section
- Drawing PH4398-1- Lot Development Plan
- Drawing PH4398-2 Test Hole Location Plan





20/10/2015	ISSUED WITH REPORT PH2723-REP-01	0
DD/MM/YY	DESCRIPTION	REV.
Concultant		

## patersongroup

consulting engineers

**SOUTHWELL HOMES LTD.** 

#### PROPOSED RESIDENTIAL **SUBDIVISION**

OLD MILL LANE APPLETON, ONTARIO

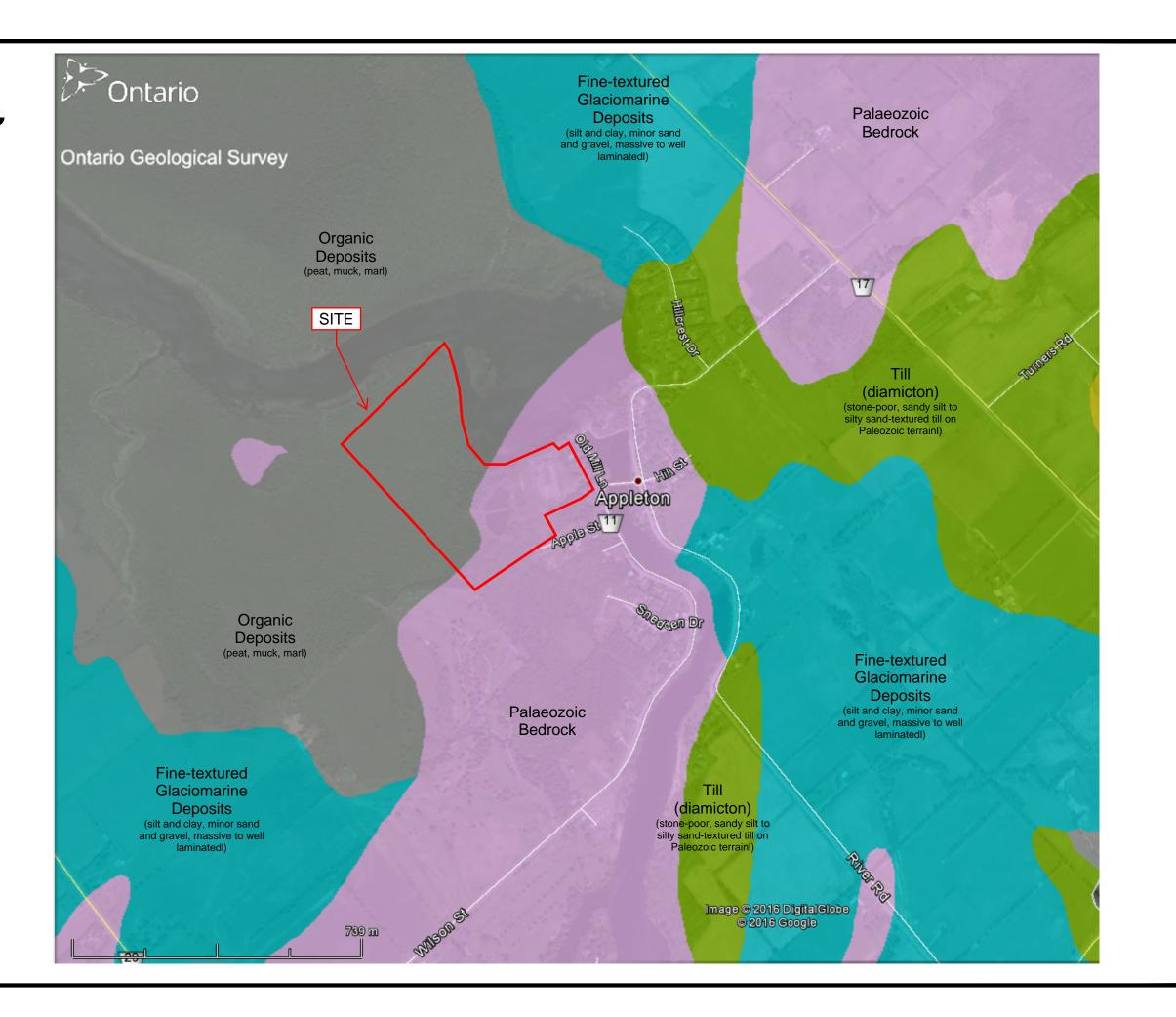
#### SITE LOCATION PLAN

Scale:	Drawn by:
1:20000	AO
File:	Checked by:
PH2723	RLC

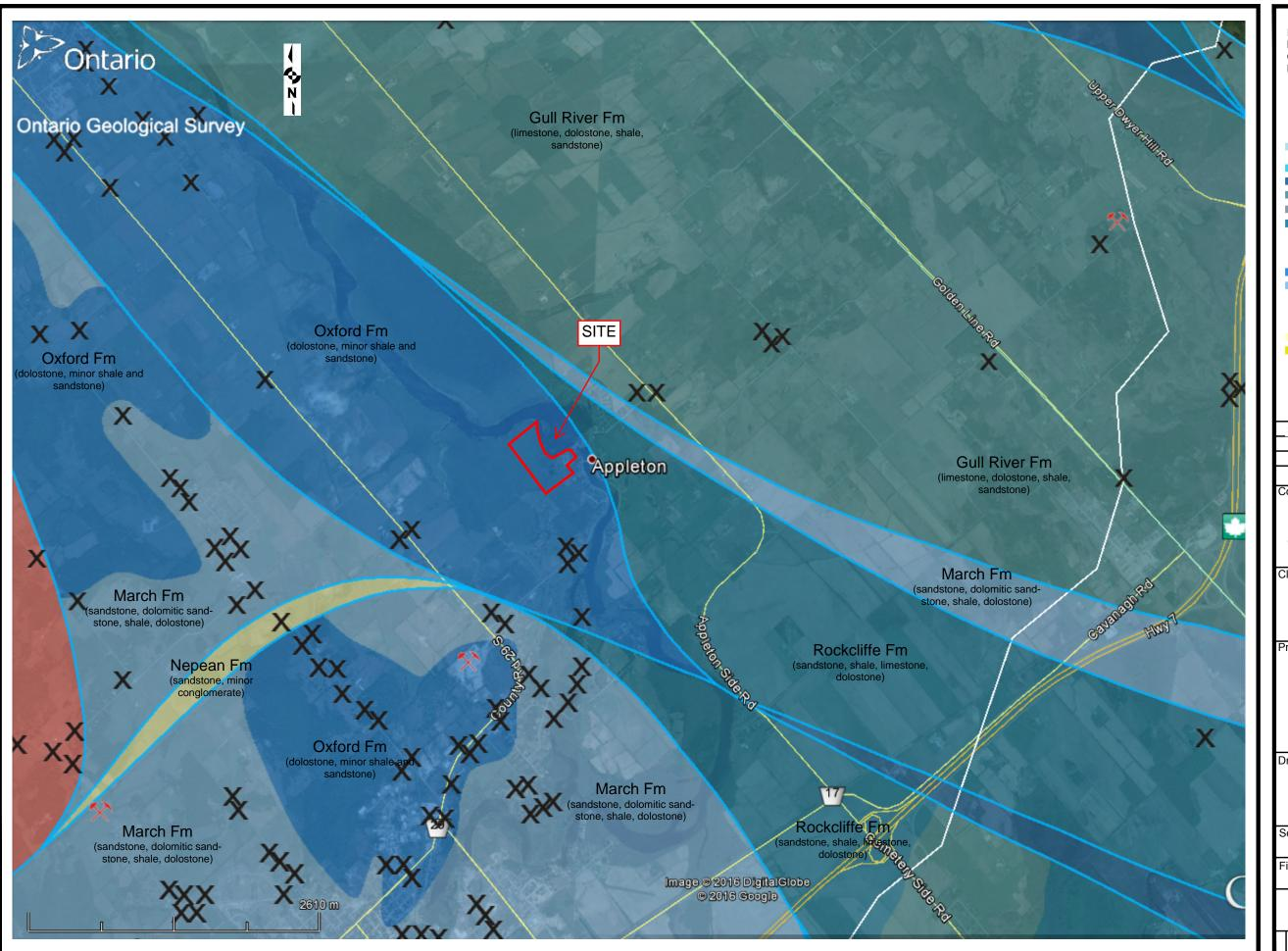
Drawing No.:

#### **FIGURE-1**

p:\autocad drawings\hydrogeology\ph27xx\ph2723-appleton\ph2723-figures.dwg







REF: Armstrong, D.K. and Dodge, J.E.P. Paleozoic Geology Map of Southern
Ontario; Ontario Geological Survey, Miscellaneous Release--Data 219

Middle Ordovician
Simcoe Group

Lindsay Formation: limestone; nodular to black laminated (-Collingwood Member or Eastview Member in eastern Ontario)
Verulam Formation: limestone and shale
Bobcaygeon Formation: limestone, with minor shales in upper part
Gull River Formation: limestone, with dolostone beds towards base
Shadow Lake Formation: shale, argillaceous sandstone, silty dolostone
Rockcliffe Formation: sandstone, shale, limestone, dolostone
Lower Ordovician
Beckmantown Group

Oxford Formation: dolostone, minor shale and sandstone
March Formation: sandstone, dolomitic sandstone, dolostone

Cambrian
Potsdam Group

Nepean Formation: sandstone, minor conglomerate
Covey Hill Formation: feldspathic conglomerate, impure sandstone

22-AUG-16	PH2723-REP.01R1	
DD/MM/YY	DESCRIPTION	REV.

Consultant:

### patersongroup

consulting engineers

Client

SOUTHWELL HOMES LTD.

Project:

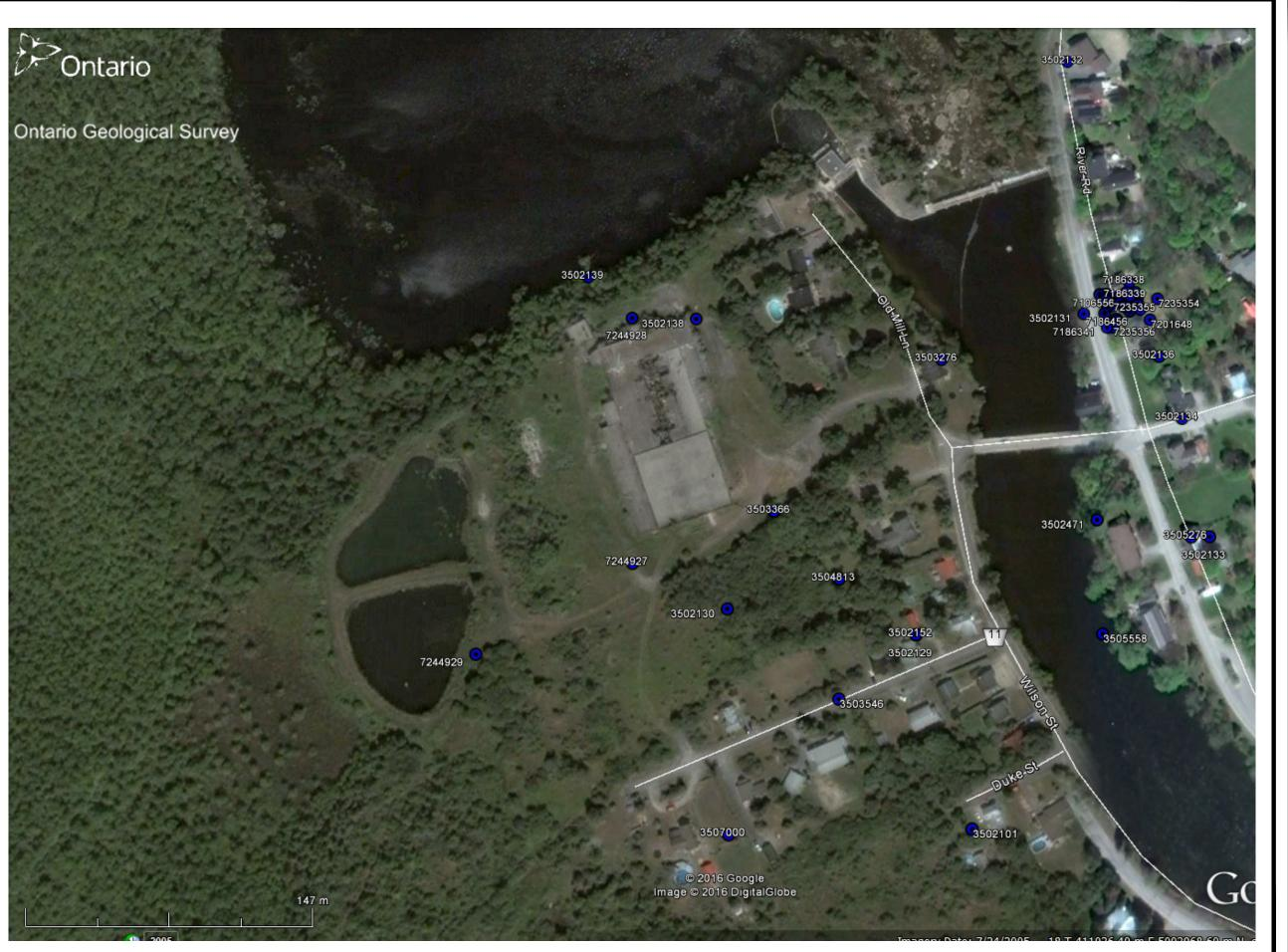
OLD MILL LANE APPLETON, ONTARIO

Drawing:

#### **BEDROCK GEOLOGY**

Scale:	see Figure	Drawn by:	RLC
File:	PH2723	Checked by:	AVS

FIGURE 3



REF: https://www.ontario.ca/environment-and-energy/map-well-records



22-AUG-16	PH2723-REP.01R1	
DD/MM/YY	DESCRIPTION	RFV

Consultant:

## patersongroup

consulting engineers

Client:

SOUTHWELL HOMES LTD.

Project:

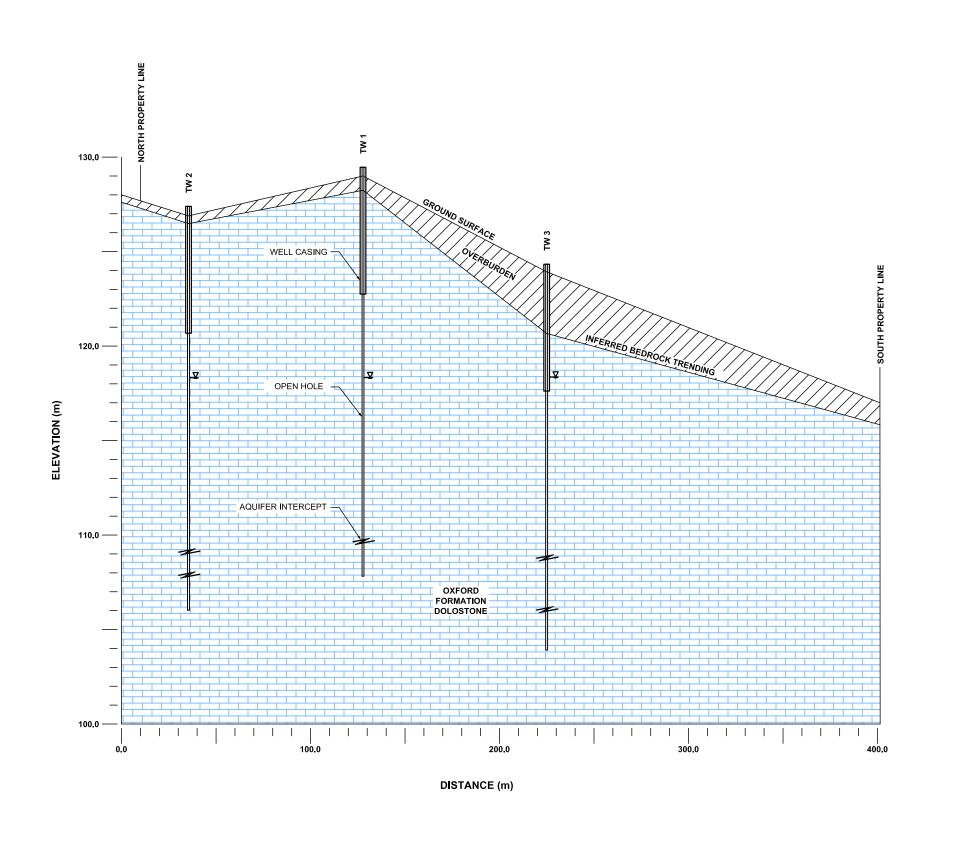
OLD MILL LANE APPLETON, ONTARIO


Drawing

**WATER WELL RECORDS** 

Scale:	see Figure	Drawn by:	RLC
File:	PH2723	Checked by:	AVS

FIGURE 4





20/10/2015	ISSUED WITH REPORT PH2723-REP-01	0
DD/MM/YY	DESCRIPTION	REV.

Consultant:

### patersongroup

consulting engineers

Client

SOUTHWELL HOMES LTD.

Proiec

## PROPOSED RESIDENTIAL SUBDIVISION

OLD MILL LANE APPLETON, ONTARIO

Drawing:

## GENERALIZED NORTH-SOUTH SITE CROSS-SECTION

Scale: 1:2000 H	Drawn by:
1:200 V	JB
File:	Checked by:
PH2723	RLC

Drawing No.:

#### **FIGURE-5**

:\autocad drawlngs\hydrogeology\ph27xx\ph2723-appleton\ph2723-flgures.5.cross section.dwg

