

BULAT HOMES 166 BOYD STREET CARLETON PLACE, ONTARIO

Report Date:

Report Prepared for:

MAY 2022 BULAT HOMES

Prepared by:



Christine McCuaig, MCIP RPP www.q9planning.com

Ottawa, ON

P: +613 850 8345

E: christine@q9planning.com

This Urban Design Brief is prepared in support of a Development Permit Application for the proposed residential development at 166 Boyd Street.

TARIF OF

CONTENTS

| 1.0 | INTRODUCTION | 4 |
|-----|--------------------------------------|----|
| 1.1 | PROJECT | 4 |
| 2.0 | SITE & CONTEXT | 6 |
| 2.1 | SITE | 6 |
| 2.2 | CONTEXT | 8 |
| 3.0 | DESIGN PROPOSAL | 11 |
| 3.1 | OVERVIEW | 11 |
| 3.2 | SITE STATISTICS | 12 |
| 3.3 | GOALS OF THE PROPOSAL | 12 |
| 3.4 | PUBLIC REALM | 13 |
| 3.5 | BUILDING DESIGN | 17 |
| 3.6 | HERITAGE | 19 |
| 4.0 | POLICY AND REGULATORY CONTEXT | 25 |
| 4.1 | PROVINCIAL POLICY STATEMENT, 2020 | 25 |
| 4.2 | TOWN OF CARLETON PLACE OFFICIAL PLAN | 28 |
| 4.3 | DEVELOPMENT PERMIT BY-LAW | 35 |
| 5.0 | CONCLUSION | 40 |
| 6.0 | APPENDIX | 42 |

1.0 INTRODUCTION

Q9 Planning + Design has been retained by Bulat Homes to prepare an Urban Design Brief for the proposed 16 block, 71 unit townhouse development. This project features two direct pedestrian and vehicular links to Boyd Street and is seeking to add new housing, as infill development, to Canada's fastest growing town.

As a requirement of the Town of Carleton Place submission process, this Urban Design Brief includes an overview of the application, physical context, and a summary of how the proposal meets the Town's design and policy objectives. As outlined in the Terms of Reference, this Brief will focus special attention on Public Realm, Building Design and Heritage.

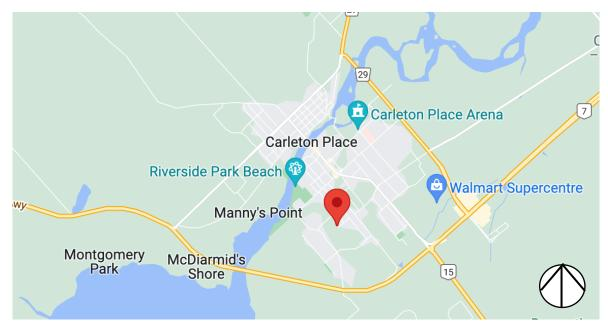


Figure 1: Location Map

1.1 PROJECT

The proposed development is for a 71 unit, 16 block townhouse residential development. The total site area is 2.36 hectares (5.82 acres), of which 1.59 hectares (3.93 acres) is developed area, 0.60 hectares (1.50 acres) is road area, 0.06 hectares (0.15 acres) is road widening area and 0.10 hectares (0.24 acres) is dry pond area. The maximum lot coverage is 60%, 2 parking spaces are provided for each dwelling unit and there are a total of 18 street parking spaces.

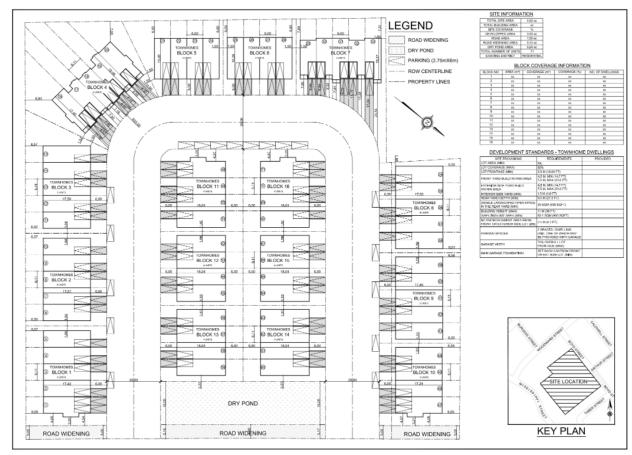


Figure 2: Proposed Development

2.0 SITE & CONTEXT

2.1 SITE

The subject site, municipally identified as 166 Boyd Street, is situated to the north of Hwy 7, to the west of Hwy 29 and in the south end of Carleton Place. The site is approximately 500 metres from Riverside Park, the water's edge and the downtown. The subject site is ideally located to capitalize on the existing road network, infrastructure and services (water, sewer, stormwater).

The site itself is generally rectangular in shape and fronts on Boyd Street to the north and east. The new development will access Boyd Street at two points via a new internal street. The site and is located just west of where Boyd Street intersects with Arthur Street.

The site itself consists of a collection of property parcels as shown below in the following images. These parcels make up a total area of 23,553 m² (5.83 acres), with approximately 161 metres of frontage on Boyd Street. The legal description for the lands is: All of lots 9, 11, 13, 15 & 17 and Part of Lot 7, Registered Plan 7211 and Part of Block 121 Registered Plan 72925, Town of Carleton Place, County of Lanark.



Figure 3: Subject Site

The following presents the site statistics:

Site Area: 23,553 m² (5.83 acres)

Site Frontage: ~161 m (Boyd Street)

Site Depth: rectangular/irregular

Soil Topography & Vegetation

The site is currently vacant and contains gravel and dirt access points. The site is covered with some trees and sparse, low-growth vegetation. The site topography is mainly flat, therefore it is anticipated that no significant site alternation or grading will need to occur to facilitate the development. Below are images of the site.



Figure 4: Image of proposed development looking west at entrance



Figure 5: Image of proposed development looking west at entrance

2.2 CONTEXT

The proposed development is south of Downtown Carleton Place in a community called Jackson Ridge. This community contains a mix of low-rise residential uses and is roughly bounded by Sarah Street (northeast), Woodward Street (northwest), Mississippi Road (Southwest), and Morris Street (Southeast). The site is about 500 metres east of Carleton Place High School and Riverside Park, and about 500 metres south of the downtown. A local grocery store and other commercial uses are walking distance to the proposed development. The uses surrounding the property within a 100 metre radius are mainly single detached dwellings, semidetached dwellings, townhouses and a low-rise multiple residential building. Within the local area, there are other recently constructed and currently under construction low-rise residential developments. Directly to the north of the subject property are sports fields, mainly used for soccer.



Figure 6: Land uses within 100+ metres of the subject property

Given the future population growth in Carleton Place, it is expected and planned that this community will see intensification. The project at 166 Boyd Street is one component of that proposed intensification.

The existing community provides a pedestrian and cycling network, amenities, services, parks and a downtown core that will continue to grow and develop.

Contextual Analysis

The following graphic represents a comprehensive contextual analysis of the neighbourhood within an approximate 100 metre walk from the subject site. A neighbourhood walk about was conducted on May 13, 2022 to assess the existing conditions.

Within the neighbourhood it was noted that there is a mix of low-rise residential uses of a variety of types, sizes and scales. The majority of the buildings were constructed in the 1980s, while some of the building stock across the street from the subject property on Boyd Street, date back to 1950s, 1980/1990s. Some of the development to the south of the subject property is newly constructed within the past 5 years and is under construction. Most of the housing stock within the greater community to the south was constructed in the early 2000s.

Photos #1 & 4 – These images depict a townhouse development and semidetached units, respectively, on Mississippi Road directly south of the subject site.

Photo #2 – Photo 2 shows a newly constructed 4 storey, multi-residential development across from the subject property on Boyd Street. This building features more contemporary architecture with building materials and colours that are found in the surrounding neighbourhood.

Photo #3 & #5 – Photo 3 shows a townhouses development currently nearing completion, while Photo 5 illustrates a semi-detached dwellings, both located to the south of the subject property.

Photo #6 – Photo 6 shows a 4 storey multiple residential development located directly to the northwest of the subject property, next to the soccer fields.

The proposed townhouse development will provide additional housing options to a neighbourhood that currently contains a diversity of low-rise residential uses.

Providing a diversity of housing types, sizes, and scales is important to achieving a community that is diverse in age, income, ability and life stages.

CONTEXTUAL **ANALYSIS**

Figure 7: Pictures of built form surrounding the site taken on site visit May 13, 2022

3.0 DESIGN PROPOSAL

3.1 OVERVIEW

The proposed development is a 71 unit, 16 block townhouse residential development. The townhouse blocks, both 4 and 5 units, are dispersed throughout the site for visual interest, to break down massing, and to provide a variety of unit types. Parking is provided for each unit, both in the driveway and in the garage. Additional parking for visitors and residents is provided via 18 onstreet parking spaces. A sidewalk connects pedestrians from the subdivision to Boyd Street and the greater community. Trees and landscaping are generously provided though-out the development to provide a comfortable, attractive streetscape and shade in the summer months. The total area of the site is 2.36 hectares (5.82 acres).

The following figures illustrates the mixture of 4 unit (green) and 5 unit (blue) townhouse blocks.

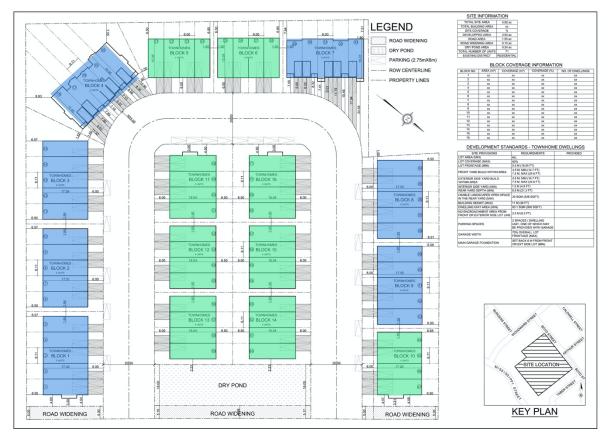


Figure 8: Townhouse Blocks, 4 units (green), 5 units (blue)

The proposed Site Plan and Landscape Plan are provided at the end of this section.

3.2 SITE STATISTICS

The following table outlines the project statistics:

| PROPOSED DEVELOPMENT | | | |
|---------------------------|----------------------------|--|--|
| Total Site Area | 2.36 hectares (5.82 acres) | | |
| Developed Area (Net Area) | 1.6 hectares (3.93 acres) | | |
| Road Area | 0.60 hectares (1.50 acres) | | |
| Road Widening Area | 0.06 hectares (0.15 acres) | | |
| Dry Pond Area | 0.01 hectares (0.24 acres) | | |
| Total Number of Units | 71 units | | |
| On-street Parking Spaces | 18 spaces | | |

3.3 GOALS OF THE PROPOSAL

Vision Statement: To propose a quality designed, community-integrated residential development offering variety of unit types and sizes to meet the needs of a growing population.

Project Goals:

- 1. Provide housing that integrates into the local community with respect to massing, design, orientation and materials.
- 2. Provide new pedestrian and vehicular connections to the existing neighbourhood. Provide through roads to mitigate traffic impacts.
- 3. Provide new trees and landscaping to enhance the urban tree canopy, but also to provide a pedestrian friendly streetscape.
- 4. Reflect the local built heritage through design and the use of materials and colour.
- 5. Increase access to housing in a fast growing community, while making use of existing infrastructure, amenities and services.

3.4 PUBLIC REALM

The community of Jackson Ridge is a well-defined area north of Hwy 7 and west of Highways 29 and 15 and in the south end of Carleton Place. The local streets are well connected with road shoulders and sidewalk infrastructure that is conducive to pedestrian and bicycle traffic.

Pedestrian/Cycling Network

Many of the local street surrounding the subject site, including Boyd and Arthur Streets, have a single-sided sidewalk designed as a pedestrian connection. The proposed townhouse development has a proposed sidewalk along the portion of the U-shaped roadway, as depicted in green in Figure 10, below. In addition, a pedestrian connection is proposed along Boyd Street providing a pedestrian connection from the Jackson Ridge subdivision to the south, to the park land at Boyd and Woodward Street. The proposed new sidewalk will connect with the sidewalk network in the surrounding low-rise residential area (shown in orange in Figure 9, below).



Figure 9: Existing pedestrian infrastructure on streets immediately surrounding the proposed development

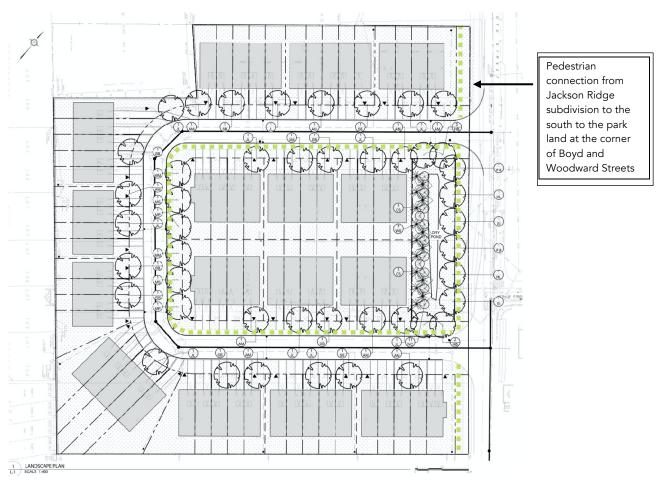


Figure 10: Proposed pedestrian connection

The 'Safe Cycling Routes in Carleton Place' guide outlines the roadways that are safer for cycling transportation due to wider street shoulders, lighter vehicle traffic, and bike rack access. The guide also lists where public washrooms are located throughout the town, as well as information on how to rent a bicycle at the Information Centre. The map below outlines the safe cycle route that is adjacent to and connected with the subject site.

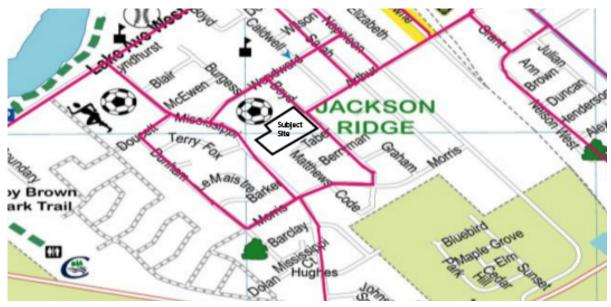


Figure 11: Cycling Network

Transit Network

While the Town of Carleton Place is not serviced by local public transportation, there is commuter service offered regularly between Carleton Place and Ottawa.

Streetscape

Street trees will be provided in the front yards of the townhouse blocks. In order to have a tree that will grow larger and enhance the streetscape and sidewalk, one larger tree will be planted in lieu of two smaller ones not spaced very far apart on each property. As a result of the double driveways, the distance between the trees is approximately 15 metres. Trees will be planted on both sides of the street in locations where services and infrastructure will not block critical root development.

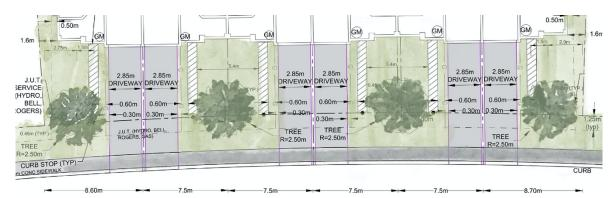


Figure 12: Townhome lot cross section

In addition to the street trees provided along the new roadway, enhanced landscape in the form of coniferous and deciduous trees are being provided along the Boyd Street frontage to provide a buffer between the development and the street and to provide an enhanced terminal view from Arthur Street to the development. The trees will also mitigate traffic noise from Boyd Street to the proposed development. Figure 14, below, illustrates a cross section of the proposed new roadway through the development.

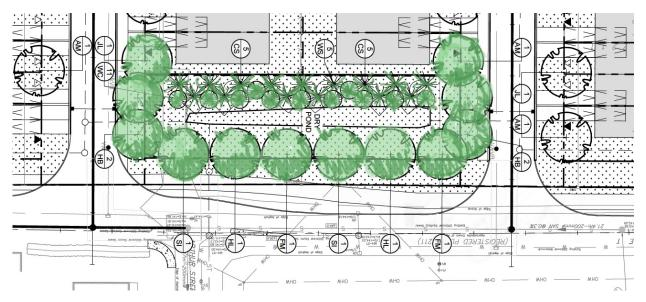


Figure 13: Enhanced landscaping along Boyd Street

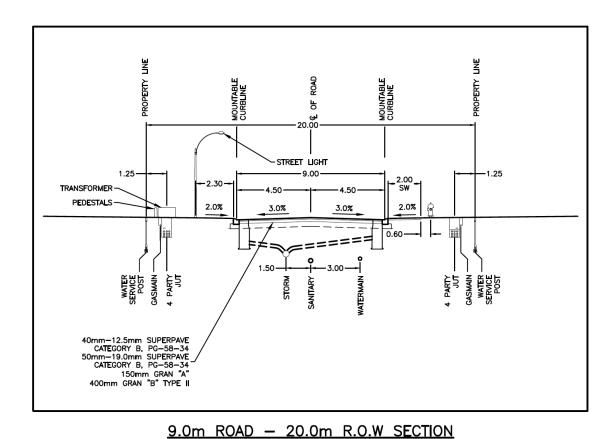


Figure 14: Cross section of proposed new street

Road Connectivity

While the new internal street cannot connect perfectly with the existing Arthur Street; the proposed configuration allows for the most efficient use of land, services and infrastrure and maximizes the number of new infill units which provides new housing options in Carleton Place. In order to meet as many development permit regulations as possible, a jog in the street alignment is necessary to provide development on both sides of the streets and lots of a similar size and scale. In addition, streets that are not perfectly aligned provide opportunities for increased termial views and naturally calm vehicular traffic.

3.5 BUILDING DESIGN

Architectural Design, Massing & Materials

The proposed development is a contempory architectural style, which has been designed with the primary objective of fiting contextually within the greater community. The massing, setback and building orientation are consistent with the size (2 storey), setbacks (>6m from the street) and orientation (street facing) of similar buildings within a 100 metre radius of the subject property. The materials employed in this development are primarily brick, vinyl and stone in neutral

colours that are consistent with the tonality and materials found within the greater community. The peaked roof and garage placement is consistent with what is observed locally.

The side elevations (facing the street, units 1, 47, 48 & 71) will be articulated with similar building materials and design as the front elevation and will also contain windows and an entranceway. This elevation will present a similar quality and attention to detail as what is observed on the front elevation. Enhanced landscaping will be provided at the side elevation (units 59 & 60) where it is visible from the street.

The figure below illustrates a typical 5 unit townhouse front and side (street facing) elevations.

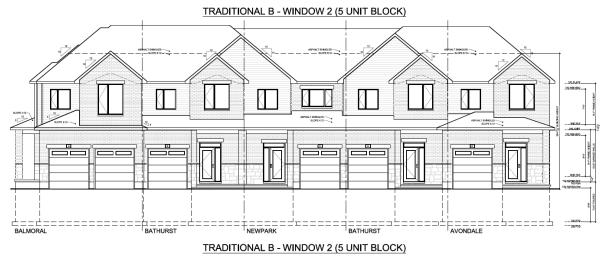




Figure 15: Typical 5 unit townhouse, front and side (street facing) elevations

The design provides a front porch/entranceway and exceeds the by-law requirements with respect to frontage dedicated to a porch/entrance and the

amount of soft landscaping in the front yard. Street trees will be planted where feasible to provide an urban street canopy and a pedestrian-oriented environment.

Floorplans

The figure below illustrates a typical floorplan for a 5 unit townhouse block. The units range in sizes and styles to provide flexibility, variety and units designed to fit different budgets and lifestyle needs. The goal is to provide as much housing

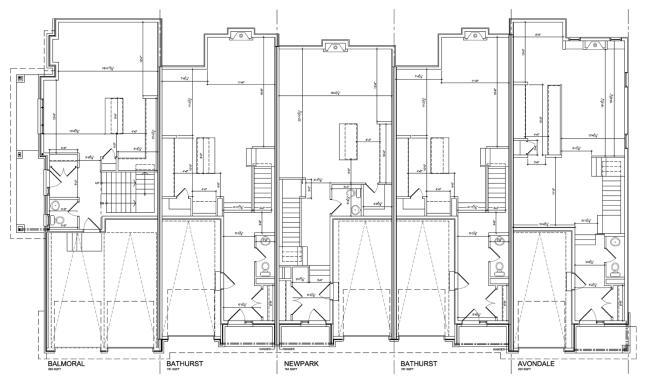


Figure 16: Typical floorplan for a 5 unit townhouse block

variety as possible in the community to accommodate a growing population. The townhouse blocks have a variety of unit styles and sizes that are intermixed through the proposed development.

3.6 HERITAGE

Surrounding Historical Context

The subject property is mainly surrounded by buildings to the southwest (along Mississippi Road) that were built in the 1980s. A few properties on the opposite side of Boyd Street, across from the proposed development, were built in the 1950s, the 1980s and the 1990s. The units on Taber Street and further to the south east have been designed, developed and built in the past 5 years.

Beyond the directly adjacent land uses, the development further to the south of the subject property was mainly built in the 2000s.

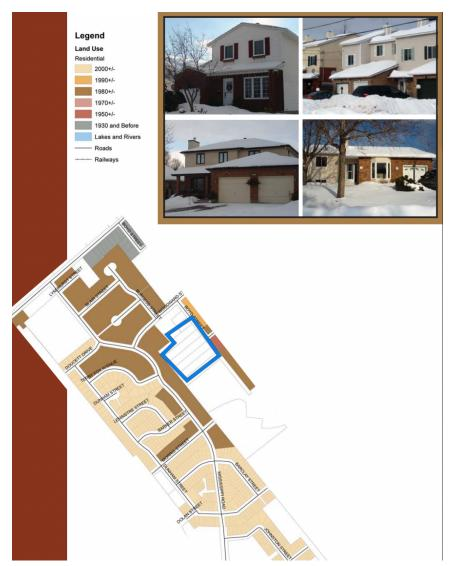


Figure 17: Building construction dates for surrounding neighbourhood

Building Design & Landscaping

The architectural period of the surrounding neighborhood and greater community display notable design features which will be described below as they relate to the proposed development.

The neighbourhood contains single detached, semi-detached and townhouses as well as low-rise multi residential between 1 and 2 storeys in height. The proposed townhouse development will be 2 storeys in height and from a scale perspective, will fit within the context of the neighbourhood.

The primary building materials are brick and vinyl with some red brick in the 1980s product. Doors are aluminium or wood and colours are both of accent and neutral tones. Windows are mainly casement and sliding and are provided on front and side elevations. Rooflines are varied depending on the style.

The proposed development will be clad in vinyl, brick and stone in neutral colours designed to intergrate with, and complement in a modern way, the design and details found within the greater context. Windows will be provided on front and side elevations with a varied, peaked roofline which reflects what is found in the neighbourhood and what is seasonally appropriate in Canada.

Garages within the existing neighbourhood are located in the front, setback from the house or flush with front façade and at grade. Hard surfaces are asphalt and walkways are generally unit pavers, concrete or prefabricated slab. Soft landscaping is predominately deciduous tress and shrubs.

The proposed development will have street facing garages that are generally flush with the units. Hard surfaces will be paved and landscaping with be both deciduous and coniferous to provide species variety, which prevents disease, and to mitigate wind and noise year round.



SITE INFORMATION

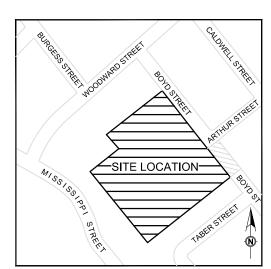
| TOTAL SITE AREA | 5.82 ac |
|-----------------------|-------------|
| TOTAL BUILDING AREA | XX |
| SITE COVERAGE | % |
| DEVELOPPED AREA | 3.93 ac |
| ROAD AREA | 1.50 ac |
| ROAD WIDENING AREA | 0.15 ac |
| DRY POND AREA | 0.24 ac |
| TOTAL NUMBER OF UNITS | 71 |
| EXISTING DISTRICT | RESIDENTIAL |

BLOCK COVERAGE INFORMATION

| BLOCK NO. | AREA (m²) | COVERAGE (m²) | COVERAGE (%) | NO. OF DWELLINGS |
|-----------|-----------|---------------|--------------|------------------|
| 1 | xx | xx | xx | xx |
| 2 | xx | xx | xx | XX |
| 3 | xx | XX | xx | XX |
| 4 | xx | xx | xx | XX |
| 5 | xx | xx | xx | XX |
| 6 | xx | xx | xx | XX |
| 7 | xx | xx | xx | XX |
| 8 | XX | XX | XX | XX |
| 9 | XX | xx | xx | XX |
| 10 | xx | xx | xx | XX |
| 11 | xx | xx | xx | XX |
| 12 | xx | XX | xx | XX |
| 13 | xx | XX | xx | XX |
| 14 | xx | xx | xx | XX |
| 15 | xx | xx | xx | XX |
| 16 | xx | xx | xx | XX |

DEVELOPMENT STANDARDS - TOWNHOME DWELLINGS

| SITE PROVISIONS | REQUIREMENTS | PROVIDED |
|---|--|----------|
| LOT AREA (MIN) | NII | TROVIDED |
| LOT COVERAGE (MAX) | 60% | |
| LOT FRONTAGE (MIN) | 5.5 M (18.04 FT) | |
| FRONT YARD BUILD WITHIN AREA | 4.5 M, MIN (14.7 FT) 7.5 M, MAX (24.6 FT) | |
| EXTERIOR SIDE YARD BUILD WITHIN AREA | 4.5 M, MIN (14.7 FT) 7.5 M, MAX (24.6 FT) | |
| INTERIOR SIDE YARD (MIN) | 1.5 M (4.9 FT) | |
| REAR YARD DEPTH (MIN) | 6.5 M (21.3 FT) | |
| USABLE LANDSCAPED OPEN SPACE IN THE REAR YARD (MIN) | 30 SQM (538 SQFT) | |
| BUILDING HEIGHT (MAX) | 11 M (36 FT) | |
| DWELLING UNIT AREA (MIN) | 83.1 SQM (900 SQFT) | |
| NO ENCROACHMENT AREA FROM FRONT OR EXTERIOR SIDE LOT LINE | 2.5 M (8.2 FT) | |
| PARKING SPACES | 2 SPACES / DWELLING UNIT, ONE OF WHICH MAY BE PROVIDED WITH GARAGE | |
| GARAGE WIDTH | 70% OVERALL LOT FRONTAGE (MAX) | |
| MAIN GARAGE FOUNDATION | SET BACK 6 M FROM FRONT OR EXT SIDE LOT (MIN) | |



KEY PLAN



202 - 11 GIFFORD STREET NEPEAN, ONTARIO K2E 7S3 TEL: 723-1008 FAX: 727-0209

I HAVE REVIEWED THE PLANS AND ACCEPT RESPONSIBILTY FOR THE DESIGN.

INDIVIDUAL BCIN: 100692

X

REVISIONS

PROJECT NAME:

AREA: N/A SQFT APPROX

LOCATION

BOYD STREET CARLETON PLACE

SHEET TITLE:

SITE PLAN

20/07/2021 - 3:49pm

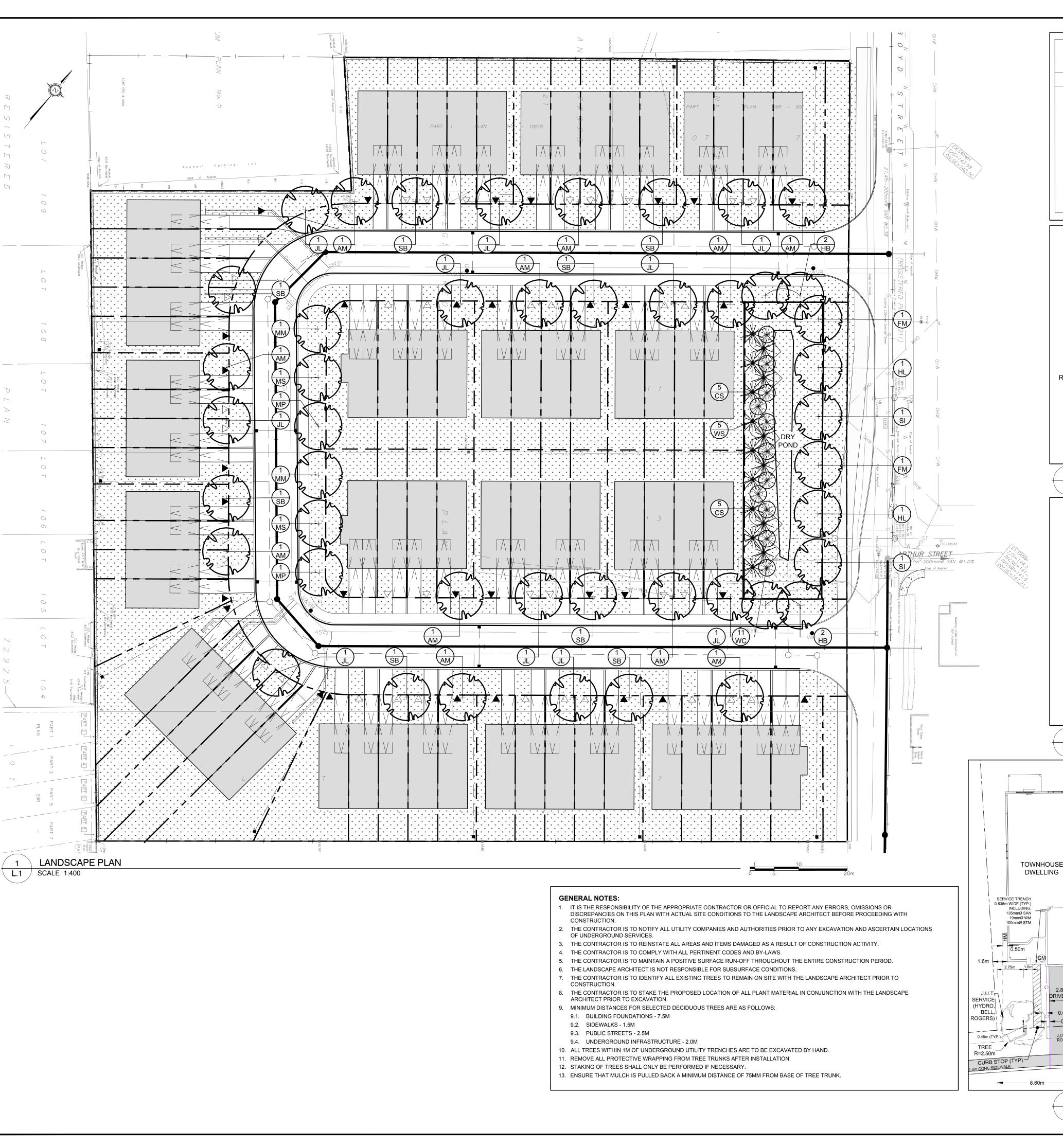
SCALE: 3/16" = 1'-0" DWG. NO.

DRAWN: R LAROCQUE

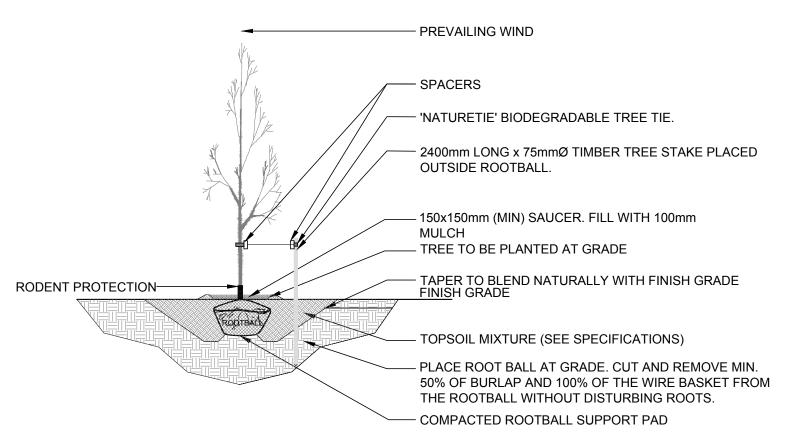
DATE: 25/09/2020

PRINT DATE:

S1.0

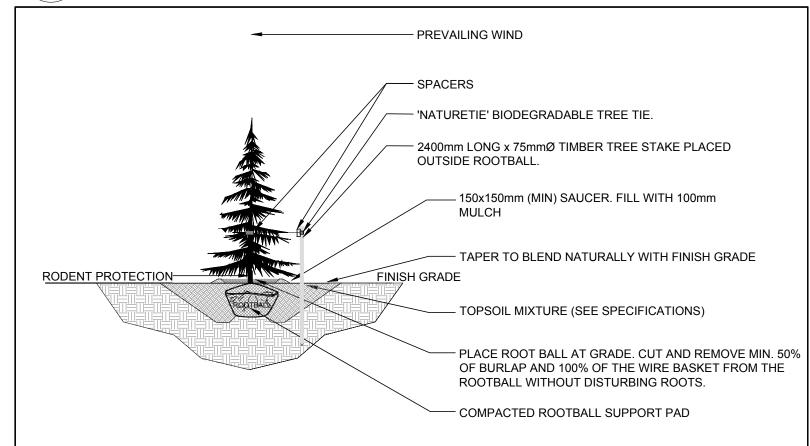






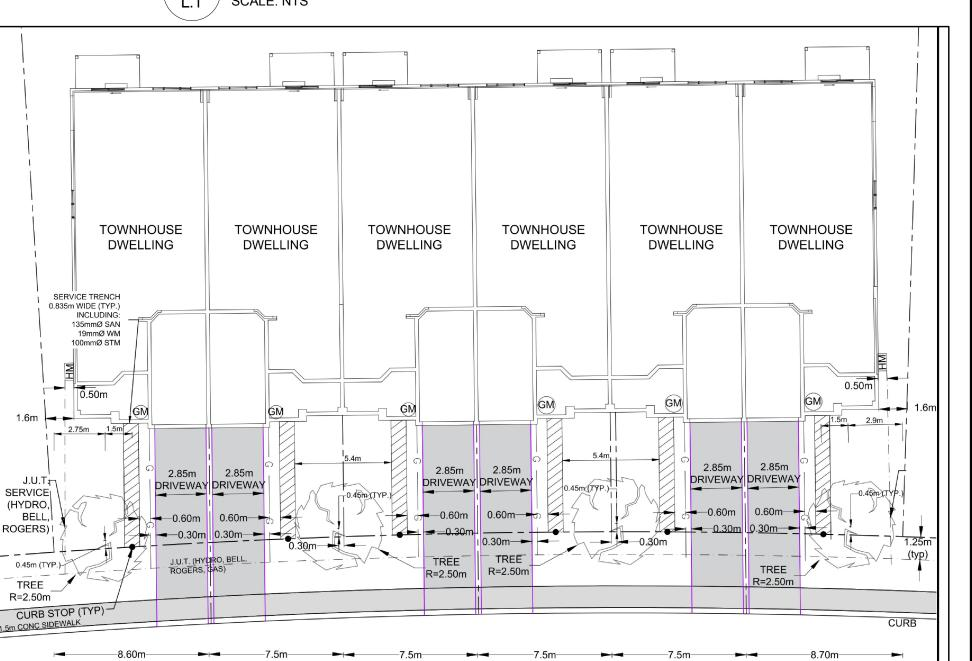
DECIDUOUS TREE PLANTING

L.1 SCALE: NTS



3 CONIFEROUS TREE PLANTING

L.1 / SCALE: NTS



4 \ TOWN HOME LOT CROSS SECTION

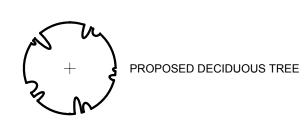
L.1 SCALE: NTS

BULAT HOMES 11 GIFFORD STREET Ottawa, ON. K2E 7S3 Tel. 613-723-1008

CONSULTANTS

EXP SERVICES INC. 2650 QUEENSVIEW DRIVE, UNIT 100 Ottawa, ON. K2B 8H6 Tel. 613-688-1899

LEGEND






PROPOSED CONIFEROUS TREE



PROPOSED CEDAR TRE



PROPOSED SODDED GRASS

| 1 | ISSUED FOR DISCUSSION AND REVIEW | 04/19/2022 | ML | |
|-----|----------------------------------|------------------|----|---|
| No. | Issue | Date MM/DD/YY | DR | • |
| | | | | _ |

JAMES B. LENNOX & ASSOCIATES INC. ARCHITECTS OTTAWA, ONTARIO 3332 CARLING AVE. K2H 5A8 Tel. (613) 722-5168 Fax. 1(866) 343-3942

BOYD STREET SUBDIVISION

166 BOYD STREET, CARLETON PLACE ON

LANDSCAPE PLAN



PROJECT NORTH

DRAWING NO.

SCALE

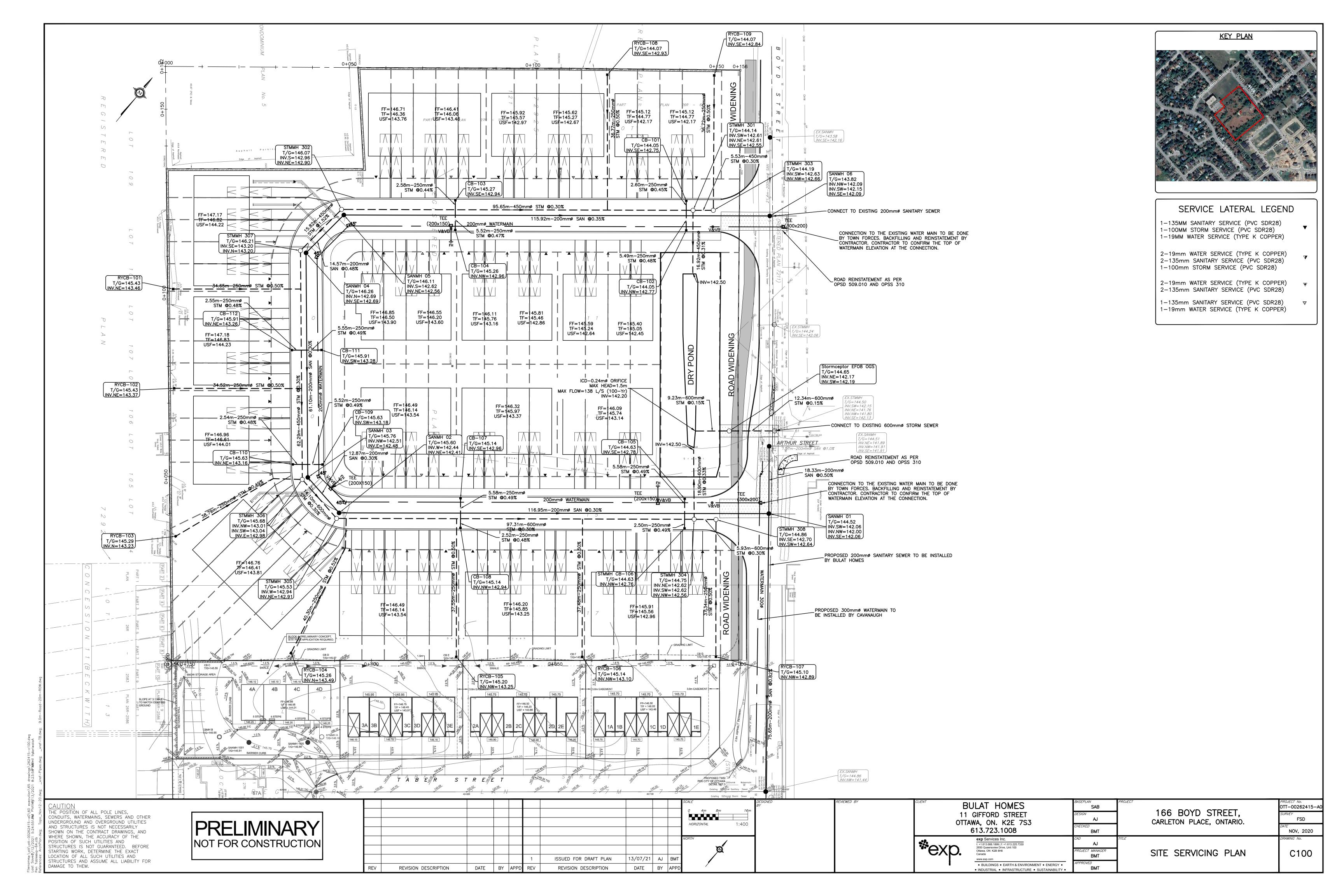
AS SHOWN

START DATE

APRIL 2022

PROJECT NO.

LOT SIZE ARCH-D



4.0 POLICY AND REGULATORY CONTEXT

The Boyd Street townhouse development requires a development permit application. The development application requires a thorough review of the applicable policies, the Provincial Policy Statement (PPS), the Town of Carleton Place Official Plan, the existing Development Permit By-law, and lastly, any existing community plans or design guidelines that may be applicable.

This design focused comprehensive review was performed in support of a Development Permit Application. Further planning justification will be provided as part of a Planning Justification Report, under separate cover.

The PPS (2020), sets out the parameters for development within the province of Ontario, essentially creating a roadmap for municipalities and developers on how to create and sustain liveable healthy communities. There are a number of components to this, including efficiency, affordability, accessibility, and various other factors. This Urban Design Brief reviews the specific elements of the PPS that are applicable.

4.1 PROVINCIAL POLICY STATEMENT, 2020

Section 1.1 - Managing and Directing Land Use to Achieve Efficient and Resilient Development and Land Use Patterns

Within this section, policy 1.1.1 sets out how to sustain healthy, liveable, and safe communities through:

- [The promotion of efficient development that supports financial stability;
- [Accommodating an appropriate range and mix of residential and other uses;
- [Avoiding unsafe or unhealthy development patterns;
- [Cost-effective developments;
- [Improving accessibility;
- [Conserving biodiversity; and
- Ensuring necessary infrastructure is available to meet the current and projected needs.

Comment

The proposal provides new residential units at a density that makes optimal use of the existing and planned infrastructure and improves accessibility to services. The units represent infill development in an existing community and housing options for those looking to remain in the community. The townhouse format provides diversity to a neighbourhood that has a mix of detached, semi-detached, townhouses and low-rise multiple residential. The proposed development pattern will integrate well contextually and provide connections to surrounding development.

Section 1.4 - Housing

This section reviews the policies that guide residential development in terms of matters that are of provincial interest or importance.

Policy 1.4.1. / To provide for an appropriate range and mix of housing types and densities required to meet projected requirements of current and future residents ... planning authorities shall:

- a) maintain at all times the ability to accommodate residential growth for a minimum of 10 years through residential intensification and redevelopment...
- Policy 1.4.3. / Planning authorities shall provide for an appropriate range and mix of housing types and densities to meet projected requirements of current and future residents of the regional market area by:
- a) establishing and implementing minimum targets for the provision of housing which is affordable to low and moderate income households. However, where planning is conducted by an upper-tier municipality, the upper-tier municipality in consultation with the lower-tier municipalities may identify a higher target(s) which shall represent the minimum target(s) for these lower-tier municipalities;
- b) permitting and facilitating:

- 13. all forms of housing required to meet the social, health and well-being requirements of current and future residents, including special needs requirements; and
- 14. all forms of residential intensification, including second units, and redevelopment in accordance with policy 1.1.3.3;
- 15. directing the development of new housing towards locations where appropriate levels of infrastructure and public service facilities are or will be available to support current and projected needs;
- 16. promoting densities for new housing which efficiently use land, resources, infrastructure and public service facilities, and support the use of active transportation and transit in areas where it exists or is to be developed; and
- 17. establishing development standards for residential intensification, redevelopment and new residential development which minimize the cost of housing and facilitate compact form, while maintaining appropriate levels of public health and safety

Comment

This project is a townhouse development within an existing neighbourhood on lands that are currently vacant. The proposal will add 71 new units into an existing community, with existing infrastructure and community services, in a fast-growing area outside of Ottawa. The townhouses format provides an efficient use of land and seeks to maximize the amount of housing provided a scale and format that is contextually compatible with surrounding land uses. The units will provide a more affordable option for those who are downsizing from a single detached format, but are looking to remain in the community.

As per the policies above, the objective is to provide for a variety of housing types and densities. Within the neighbourhood there is currently a mix of single detached, semi-detached, townhouse and low-rise multiple residential housing. While the development itself is exclusively a townhouse format, the building typology contributes in a positive manner to the creation of a diversity of housing

types in the greater area. In addition, there are a mixture of 4 and 5 block townhouses with a variety of unit sizes and layouts.

Given both the location and the structure of this intensification project, the policies of the Housing section of the PPS have been met.

4.2 TOWN OF CARLETON PLACE OFFICIAL PLAN

The Town of Carleton Place Official Plan currently designates the property as 'Residential District'.

Section 2 Community Design Framework

Section 2.2 Objectives

- 1. To ensure high quality design of the built form which reflects the Town's heritage and character;
- 2. To provide general design principles applicable to the entire municipality which can be implemented through the Town's Development Permit By-law;
- 3. Incorporate pedestrian and cycling amenities into new development and public infrastructure projects where appropriate;
- 4. Enhance the pedestrian experience through site design and way finding initiatives where appropriate;
- 5. Improve the esthetic appeal of gateways and thoroughfares leading into the Town core; and
- 6. Recognize the importance of street trees and the need to enhance public lands through additional plantation.

Comment

The proposed development will meet the objectives of the community design framework. The development will employ a variety of high quality materials and will be designed to fit contextually within the existing neighbourhood both from a built form perspective, through the addition of site landscaping and street trees, but also by providing pedestrian and cycling connections.

Section 2.3 General Design Policies

- 1. Proposed developments shall enhance the image of the Town of Carleton Place by complementing and contributing to: the character of the area; local landmarks; the consistency and continuity of the area with its surroundings; the edges of the area; and linkages within, to and from the area.
- 2. Significant views and vistas of landmarks and features, such as the Mississippi River, shall generally not be obstructed, dominated or marred by a proposed development or infrastructure undertaking.
- 3. The municipality encourages the development or redevelopment of buildings and spaces that establish a pedestrian scale by promoting: the placement of continuous horizontal features on the first two stories adjacent to the road; the repetition of landscaping elements, such as trees, shrubs or paving modules; and the use of familiar sized architectural elements such as doorways and windows.
- 4. The provision of furniture, stairs, walls and benches in public spaces that provide comfortable rest areas for pedestrians, provided such elements do not obstruct pedestrian movement, shall be supported.
- 5. The retrofitting of buildings with barrier-free features shall not be detrimental to the architectural, historical or aesthetic value of cultural and heritage resources and buildings and shall not impede pedestrian movement.
- 6. The design of new development shall: be complementary to adjacent development in terms of its overall massing, orientation and setback; provide links with pedestrian, cycling and road networks; enhance orientation and integrate newly developing areas of the Town of Carleton Place; and maintain and enhance valued cultural and heritage resources and natural features and functions.
- 7. Development or redevelopment design shall strive to achieve the following: provide a development pattern that supports a range of uses; provide transportation connections, including pedestrian and cycling connections to adjacent areas; and maintain and enhance valued historic development patterns and resources.

- 8. Proposed development within an established neighbourhood shall be designed to function as an integral and complementary part of that area's existing development pattern by having regard for: massing; building height; architectural proportion; volumes of defined space; lot size; position relative to the road; and building area to size area ratios.
- 9. New development shall support continuous building facades in the central business district through the street level presence of: community facilities, retail shops and other frequently visited uses; and architectural features and elements which can be experienced by pedestrians.
- 10. The Town shall promote and encourage building facades to be visually interesting through extensive use of street level entrances and windows. Functions that do not directly serve the public, such as loading bays and blank walls, should not be located directly facing the street.
- 11. The use of exterior signs and other exterior advertising devices within the Town of Carleton Place shall be regulated through a sign by-law that addresses, but is not limited to, the following: location; size; number; and construction, alteration, repair and maintenance.
- 12. The design and development of new residential, commercial and employment generating uses shall accommodate postal services. Accordingly, where centralized mail delivery is provided, such areas should be designed to provide focal points and amenity areas to the surrounding neighbourhood.

Comment

Carleton Place is one of Canada's fastest growing towns and this proposal will provide much needed housing on a vacant site, within an existing community where services and amenities exist. The proposed development is street-fronting and the new street will connect directly in two locations to the existing street grid.

The townhouse units are 2-2.5 storeys in height, have window and door elements and a brick and stone base that contribute to the human scale. Tree planting and landscaping will be provided at grade for pedestrian comfort.

The buildings will be oriented towards the street and setback in a similar manner to other low rise residential on neighbouring streets. The materials, colour and scale of the buildings will fit contextually with the existing development.

Section 3.5 Residential District

The lands designated as 'Residential District' on Schedule A provide the main locations for housing in Carleton Place. A broad range of housing types and compatible services and amenities are permitted to make the most efficient use of available infrastructure.

3.5.1 Objectives

To promote sustainable, efficient and diverse residential neighbourhoods; and to provide a diverse range of housing types and densities.

3.5.2 Permitted uses

The following uses shall generally be permitted in the Residential District: • Residential Uses (all density types) • Parks and Recreational facilities • Schools and Places of Worship • Home occupations • Community and social service facilities • Institutional Uses • Existing local commercial uses

3.5.3 Policies

- 1. Where land is designated Residential District on Schedule A to this Plan, a range of residential dwelling types and densities shall be permitted, including single detached, semi-detached, duplex dwellings, triplex dwellings, townhouse dwellings and apartment dwellings.
- 2. Ancillary uses such as schools, neighbourhood and community parks, trail connections, places of worship, home occupations, and community and social service facilities, shall also be permitted subject to the following: Only those uses which are compatible with and complementary to residential uses and where the amenities of adjacent residential areas are preserved through the provision of adequate buffering, landscaping, off-street parking, and vehicular access shall be permitted. Where possible, ancillary uses shall be grouped together to serve as focal points for residential areas, and to encourage the integration of parking, landscaping, and other facilities.

Detailed development and design standards for ancillary uses permitted within the Residential District designation shall be established in the implementing Development Permit By-law.

- 3. Accessory residential dwelling units also known as secondary suites, are permitted in a single detached or semi-detached dwelling, in row housing or in ancillary structures in the Residential District designation, subject to the requirements of the Ontario Building Code.
- 4. Special need Needs Housing in accordance with the relevant policies of Section 6.0 Implementation, shall be permitted in the Residential District.
- 5. Existing commercial uses may be designated in the implementing Development Permit By-law as a permitted use.
- 6. Where lots designated Residential District have frontage on a Mississippi District Thoroughfare, new high density residential uses and new commercial uses may be permitted provided that such new development can be undertaken in accordance with the policies of Section 2.0.

Comment

A townhouse dwelling is a permitted use and the proposal complies with the above policies.

3.5.4 Density Provisions

The following density policies are intended to ensure that new development will include a mix of residential densities in order to address a full range of housing requirements. The following policies shall apply:

- 1. The average density target for new development in the Residential District will be calculated on a site by site basis and shall be 30 units per net hectare with a range of 26 to 34 units per net hectare. Net hectare is defined as those lands which are utilized for residential development exclusive of roads, easements, infrastructure services and required parkland.
- 2. Notwithstanding Policy 1 Section 3.5.4.1, where development is proposed on infill sites or sites which are the result of lot consolidations, and which infill sites or

consolidated sites have areas of 3 hectares or less, residential density may be increased. In such cases density will be controlled through the regulatory framework of the Development Permit By-law.

3. In areas subject to policy 2 Section 3.5.4.2 above, the requirement for a mix of dwelling types as required in policy 6 Section 3.5.4.6 shall not apply.

Comment

The total net developable area is 3.93 acres or 1.6 hectares. Given that 71 units are proposed, the total units per hectare is 44. The property on Boyd Street is an infill site within the town boundary and in an existing community and therefore section 3.5.4.2 above permits an increase in units per hectare subject to the regulatory framework of the Development Permit By-law. The total site area is less than 3 hectares, thereby the requirement for a mix of dwelling types is not required.

- 4. The following residential density classifications shall apply: Low density: includes single detached dwellings, semi-detached dwellings, duplex dwellings, triplex dwellings and converted single detached dwellings up to a maximum density of 22 units per net hectare (9 units per net acre). Medium density: includes town or row houses and apartments in a range of greater than 22 units per net hectare (9 units per net acre) up to a maximum of 35 units per net hectare (14 units per net acre). High density: includes apartments in excess of 35 units per net hectare (14 units per net acre).
- 4. New medium or high density residential development shall be subject to the following policies:
- The proposed design of the residential development is compatible in scale with the character of surrounding uses;
- The site is physically suited to accommodate the proposed development;
- The proposed site can be serviced with adequate water and waste water services;
- The property shall have appropriate access to an arterial or collector road maintained to a municipal standard with capacity to accommodate traffic generated from the site;
- Sufficient off-street parking facilities is provided in accordance with the standards set out in the Development Permit By-law; and
- The development can take place in accordance with the policies of Section 2.0.

Comment

The proposed townhouse development is low-rise in form and therefore is compatible in scale with surrounding uses. The site is physically suited to the new development and the proposed street network allows traffic to flow through the site. The proposal can be serviced with adequate water and waste water services. The site will have access to Boyd Street and will be designed and maintained to a municipal standard. The units will comply with the off-street parking requirement in the Development Permit By-law and in addition, 18 on-street parking spaces will be provided.

- 6. New residential development shall include a mix of residential densities. Residential development which does not provide a diversity of dwelling types shall be discouraged.
- 7. Development shall be integrated with surrounding development, through connected street networks, appropriate transition of housing types and densities and through supporting infrastructure including recreational pathways and parks.

Comment

The proposed development will have two access points to Boyd Street to allow direct connection to the existing street network. Given the size of the proposal and the fact that the development represents infill into an existing built-up area, providing pathway connections through the site off-site are not feasible. A sidewalk has been provided to connect pedestrians to the sidewalk connections on Arthur and Boyd Streets.

4.3 DEVELOPMENT PERMIT BY-LAW

Section 6.0 Residential District Section 6.3.7 Development Standards - Townhome Dwellings

| DEVELOPMENT PERMIT | BY-LAW REVIEW | | |
|---|----------------------------------|---|-------------------------|
| Residential District – | REQUIRED | PROPOSED | COMPLY |
| Townhouse Dwellings | | | |
| Lot Area (minimum) | No minimum | 166 – 440 square metres | \checkmark |
| Lot Coverage (maximum) | 60% | 26 – 59% | $\overline{\checkmark}$ |
| Lot Frontage (minimum) | 5.5 m per unit | 6 metres | $\overline{\checkmark}$ |
| Front Yard Build Within Area | 4.5 m (minimum), 7.5 m (maximum) | 11 townhouses have build within areas that exceed the maximum, 7.89 – 24.54 | |
| Exterior Side Yard Build Within | 4.5 m (minimum), 7.5 m (maximum) | 4 townhouses have build within areas that do not comply | |
| Interior Side Yard (minimum) | 1.5 m | >1.5 m | \checkmark |
| Rear Yard Depth | 6.5 m | >6.5 m | $\overline{\checkmark}$ |
| Useable Landscaped Open Space in the Rear Yard (minimum) | 30 square metres | >30 square metres | \checkmark |
| Building Height (maximum) | 11 m | TBD | |
| Minimum Dwelling Unit Area | 83.1 square metres | TBD | |
| No Encroachment Area from Front or Exterior Side Lot Line | 2.5 m | 2.5 m | $\overline{\mathbf{V}}$ |
| Parking Spaces | 2 spaces per dwelling unit | 2 spaces per dwelling unit | $\overline{\checkmark}$ |

Section 6.3.8 Additional Provisions - Townhome Dwellings:

- 1. The interior width of the garage shall not exceed 70% of the overall lot frontage.
- 2. The main garage foundation shall be set back a minimum of 6.0 metres (19.6 feet) from the front or exterior side lot line and shall be even with or set back from the front of the dwelling.
- 3. The driveway must not extend further than the exterior wall of the garage and shall be constructed as per Section 3.30.
- 4. At least twenty-five (25%) of the total front yard of all townhouse units must have soft/green landscape elements such as trees and shrubbery.

Comment

The garage width on all proposed townhomes is less than 70%. The garage foundation will be set back a minimum of 6.0 m and the garage will be even or set back from the front of the dwelling. The driveway will not extend further than the exterior wall of the garage and at least 25% of the total front yard will be landscaped with soft/green landscaping elements.

Section 14 Built Form Design Criteria

Residential Greenfields: All new residential development in the Residential Greenfields designation shall be in accordance with the provisions of Section 6.0 of this By-law. In addition all greenfield residential development shall compliance with the following:

- Structures shall demonstrate the general principles of good design including but not limited to those dealing with form, mass, scale, height, texture and colour.
- Specific consideration shall be given to compatibility with adjacent neighbourhoods where such structures are substantially in compliance with the following:
- Long monotonous façade designs including, but not limited to, those characterized by unrelieved repetition of shape or form or by unbroken extension of line shall be avoided. Excessive ornamentation shall be avoided to prevent visual clutter.

Comment

The townhouse development will consist of a mixture of 4 and 5 unit blocks, lowrise in height and massing, with a variety of textures to provide adequate articulation and visual interest, but also to fit the materials and colours found in the surrounding neighbourhood. With respect to orientation, where the units abut existing residential, the proposed units will back onto the rear yard of the existing homes and will front onto the new street for maximize combability.

The longest townhouse block will be 5 units and repetition will be avoided by providing a mixture of units types and styles. (See building elevations in the appendix). In addition, the 4 and 5 block townhouses will be intermixed to provide visual interest and to aid in wayfinding.

- Façade, side and rear elevations adjacent to pathways or roadways and roof lines shall be constructed to provide a varied and diverse product in order to create streetscape interest and walkable communities.
- All development shall be serviced by a public water supply and a public sanitary sewage system.
- [Commercial communication towers and wind generators are not permitted in any residential designation.
- Street trees shall generally be provided every 10.6 metres (35 feet) on average to create a canopy on residential streets.

Comment

No rear elevations will abut any roadway. Where the side elevations abut Boyd Street, enhanced landscaping will provide a noise and visual buffer, but more importantly the design of the side elevation will provide an active façade with windows, material changes and a door to provide streetscape interest. The figure below illustrates a sample side elevation that abuts a street.

The development is serviced by a public water supply and sanitary sewage system. Communication towers or wind generators will not be provided.

Street trees will be provided in the front yards adjacent to the street in all areas where there are not servicing conflicts. Mature, larger trees spaced appropriately, will be favored to provide an urban street canopy.



Figure 18: Side building elevation

- Buildings will be oriented to the street and shall provide architectural interest to contribute to the esthetics and visual appeal of the community. Corner lots will require orientation to both street fronts.
- The width of the garage for both single family dwellings and semi-detached dwellings and duplex shall not exceed 45% of the overall lot frontage. The width of the garage for townhome dwellings shall not exceed 70% of the overall lot frontage. The main wall for the garage doors shall be setback a minimum 6.0 metres (19.6 feet) from the front or exterior side lot line.
- Internal pathways for cyclists and pedestrians shall be provided with linkages to new and existing park and open space systems. All development will require sidewalks on one side of the street.
- A modified grid pattern of street design and layout will be provided. New developments shall be linked to existing neighbourhoods and provide multiple entrance points.

Comment

All townhouse units will be oriented to the street to provide upmost visual appeal and to promote active, pedestrian friendly and safe streets. Corner lots will have windows and doors on both the front and side elevations. Side elevations will be designed with the same detail, window openings and the change in materials as front elevations. In effort to enhance the building design, the width of the garages

will not exceed 70% (in most cases the maximum is \sim 40-50%) and the setback for garage doors will be 6.0 m from the front and exterior side lot lines.

Given the size of the subdivision on an infill site, no new parks and open spaces are provided, however a sidewalk is provided as part of the development which connects the units to Boyd Street, a nearby sports field and the greater community.

Two vehicular and pedestrian entrance points are provided to Boyd Street in a modified grid pattern. This pattern avoids dead ends, cul-de-sacs and provides through streets which are, by design, pedestrian friendly.

5.0 CONCLUSION

The proposed development, a 16 block, 71 unit townhouse subdivision, features street-oriented, pedestrian-friendly, appropriately scaled new housing in an existing neighbourhood with services and amenities, and is located a short walk to a park, the river and the downtown.

This proposal is seeking a Development Permit to permit the infill project on a site which is currently vacant and under-utilized.

Further, the proposal, on a comprehensive review remains consistent with the relevant PPS policies, Official Plan policies and the Development Permit By-law that relate to growth, intensification, and community design.

The site design is also compliant with the Community Design Framework in the Official Plan but also the Built Form Design Criteria outlined in the Development Permit By-law.

The project makes efficient use of land, services, amenities and infrastructure. The proposal provides new housing in an existing community and rapidly growing town. The building scale, orientation and massing along with materials, pedestrian connections and landscaping—all provide a contextually appropriate response to surrounding land uses and fit within the greater community and neighbourhood. The at-grade experience features high quality landscaping and hardscaping with a pedestrian-first focus, with on-street parking and a front yard with ample landscaping and street trees.

The proposed development has been reviewed against all applicable policies, guidelines, the Development Permit By-law, existing and future context, and other considerations such as mobility, landscaping, and connectivity.

It is the collective result of the plans and elevations, along with Q9's design review, that the proposal is considered good urban design.

Prepared by:



Christine McCuaig, MCIP RPP www.q9planning.com Ottawa, ON

P: +613 850 8345

E: christine@q9planning.com



6.0 APPENDIX

- 6.1 Complete Set of Building Elevations
- 6.2 Complete Set of Floor Plans